

13th Meeting of the International Committee on Global Navigation Satellite Systems 全球卫星导航系统国际委员会第十三届大会



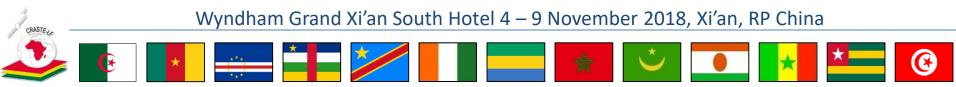
International Committee on Global Navigation Satellite Systems

# GNSS Capacity Building in Africa French-Speaking Countries: Contribution of CRASTE-LF



African Regional Centre for Space Science and Technology Education- in French Language 'CRASTE-LF' affiliated to UN

#### **Anas EMRAN**





#### http://www.unoosa.org/oosa/en/ourwork/psa/regional-centres/index.html



#### The CRASTE-LF was established in Morocco on 23 October 1998



#### **13 Member States**

Algeria – Cameroon - Cape Verde - Central African Republic - DR Congo - **Côte d'Ivoire** - Gabon Morocco – Mauritania – Niger - **Senegal** – Togo - Tunisia

#### under the initiative of the UNOOSA /UN General Assembly Resolution

- 45/72 of 11 November 1990
- 50/27 of 6 December 1995



#### **Objectives of the Centre**

- To **increase knowledge** in Space Sciences and Technologies by organizing Postgraduate and/or Short courses, Seminars, Workshops, Conferences at the Regional level.
- To improve the technical **competences** of the **experts, teachers, decision-makers** and to hold them informed about technical progress .
- To **assist** the countries of the region on the development of endogens capacities in space tools.

Capacity Building

- To **Strengthen** the Local and Regional Capacities.
- To promote **Cooperation** between the **Developed Countries** and **States Members** as well as among **these States**.
- To develop **expertise** in Space Sciences and Technology.
- **Provide advisory services to Member States** and regional institutions that have made the request.
- Collect and disseminate information related to space and space technologies.





## **Main Courses Programs**

Education Curricula established and Published by UN-OOSA for Regional Centres for Space Science and Technology Education in:





## Postgraduate Training courses /Master

Since 2012, CRASTE-LF has agreed its post-graduate training in partnership with the Mohammed V University of Rabat and the Agronomic and Veterinary Institute Hassan II

#### Each Training Session takes place in 2 phases / in four (04) semesters



**Phase I** : 3 semesters , in CRASTE-LF, theoretical and practical courses, land study and pilot project.



**Phase II**: 1 semester (6 – 12 months), achieve the Research Project in their institution (their countries).

**End of phase II** : Defense of Memoire in Centre (Jury Members are Professors and Experts).

Detail of courses : http://www.unoosa.org/oosa/en/ourwork/psa/regional-centres/study\_curricula.html & www.crastelf.org.ma





#### **Introductory lectures**







#### September 2018



Opening of the **Postgraduate Training courses** september 2018 with professors & students





#### Start-up meeting : students , administration and the coordinators of the Master





OULD AHMED 28 ABDAM MOHAMED ABDELLAHI	Licence Professionnelle en Géologie Appliquée option : Géologie Minière	Ministère de l'Enseignement Supérieur et de la Recherche Scientifique	Mauritanie	
<sup>29</sup> SGHIR ZAKARIAE	Licence d'Etudes Fondamentales Filière Sciences de la Terre et de l'Univers	Faculté des Sciences de Rabat	Maroc	
<sup>30</sup> TINE DOME	Licence Es Lettres d'Enseignement Section Géographie	Ministère de l'Enseignement Supérieur et de la Recherche	Sénégal	
31 YABORO JEAN- NOEL	Master 1 en Biochimie	Ministère de l'Enseignement Supérieur et de la Recherche Scientifique	Centrafrique	







**Postgraduate Training courses /Master** 

**Field trip - Ecology** 

Ecologie végétale : vérité de terrain prise dans la région de Chefchaouen

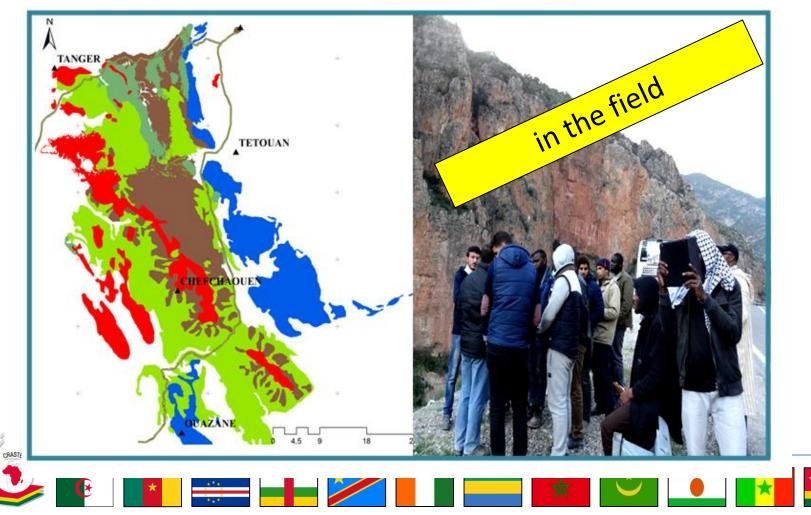






#### **Field trip - Geology**

Géologie du Rif Occidental : coupe Chefchaouen – Oued Laou



Ø



CRASTE-L

#### **Postgraduate Training courses / Master**

#### Field trip - port infrastructure

Port industriel Tanger-Med





#### **Postgraduate Training courses / Master**

#### **Participation in scientific events**



MARRAKECH COP22 CMP12









### **Postgraduate Training courses /Master**

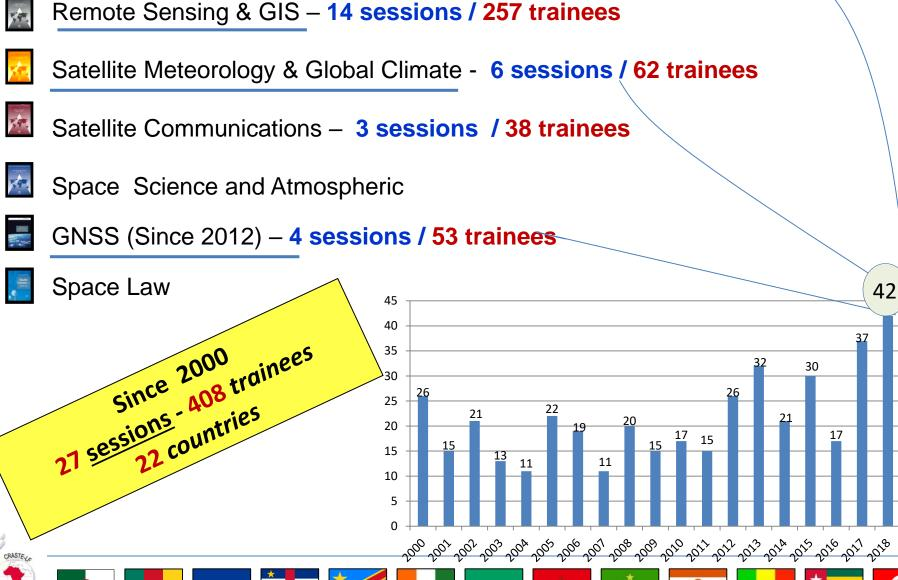
#### **Master's Defense**



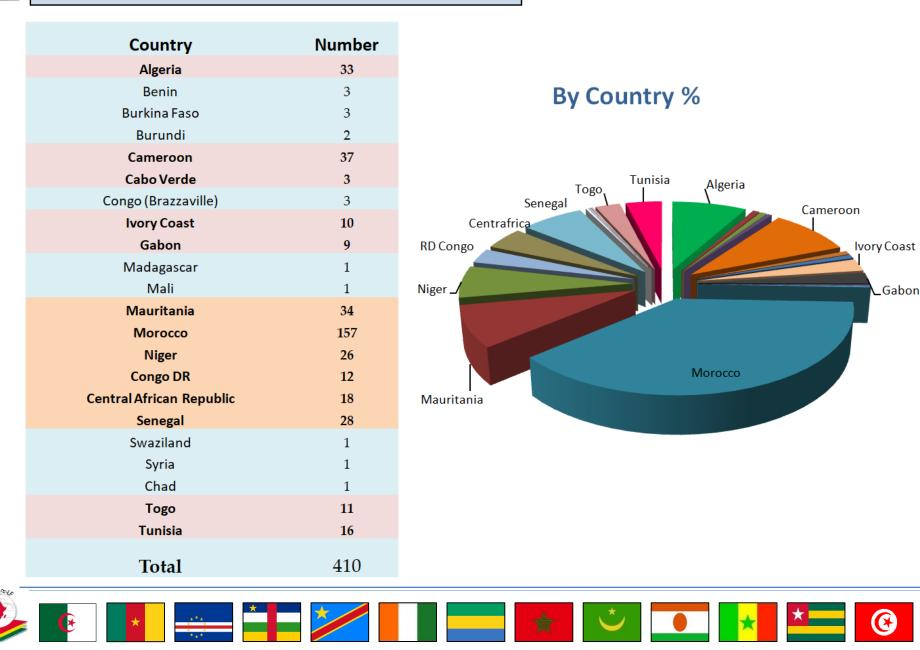


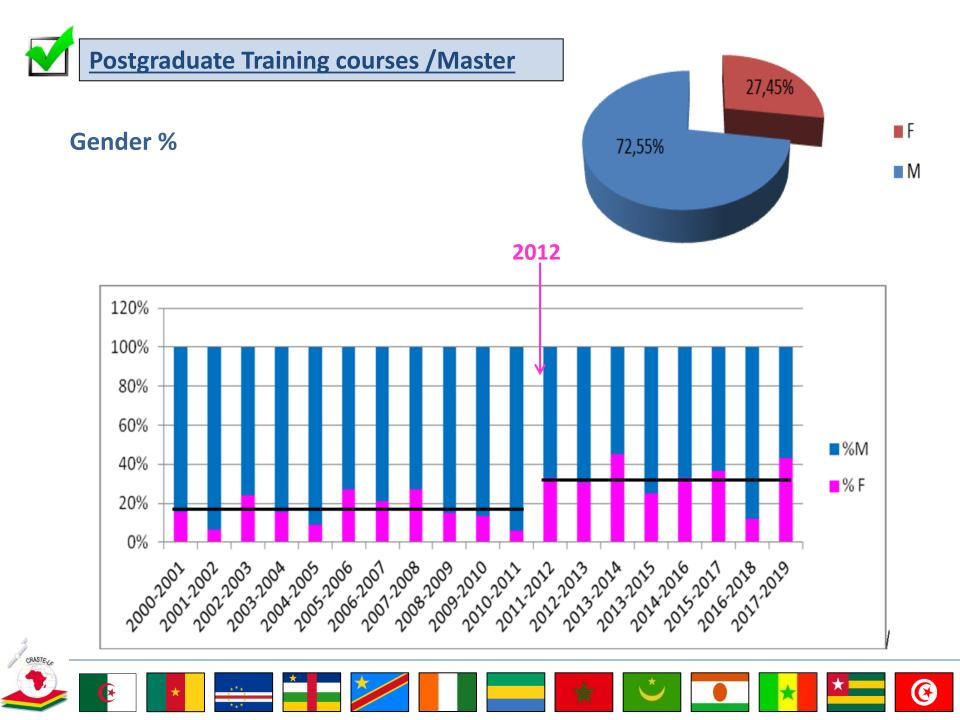
#### **Postgraduate Training courses**





## Postgraduate Training courses /Master



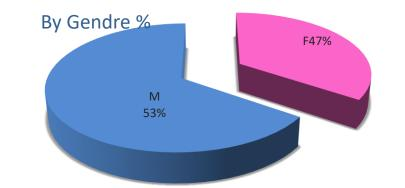




#### **Distribution by gender**

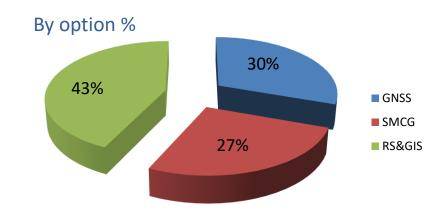
Females 37

Males 42



#### **Distribution by options**

Option Nb /session			
GNSS	24 /S23 & S26		
MSCM	21 /S22 & S25		
T&SIG	34 /S21 & S24		
• Total	79 / 6 sessions		



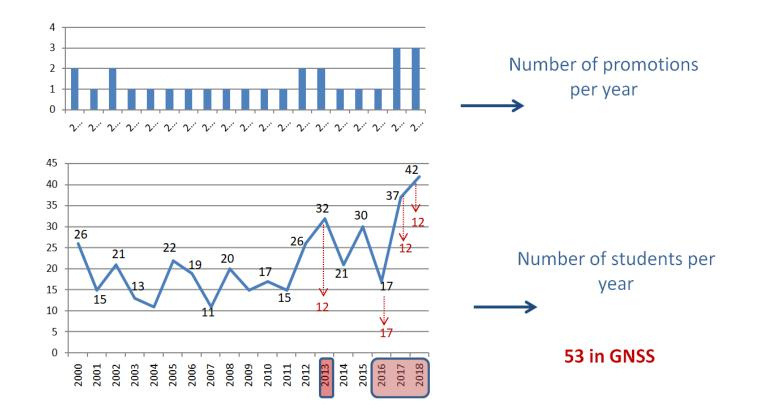
**15 nationalities :** Algeria – Benin – Burkina Faso – Burundi – Cameroon – Cabo Verde – Centrafrica – Congo DR – Gabon – Morocco – Mauritania – Niger – Senegal – Togo - Tunisia



## Postgraduate Training courses /Master

#### **GNSS Sessions**

Since 2013 - 4 GNSS sessions & 53 africans students







....

**66 activities in space technologies** (Short courses, Seminars, Workshops and Conferences).

## **Thematic :**

Climate change water resources Agriculture Health

Biodiversity Drought Disasters GNSS

## http://crastelf.org.ma/event/






















## **2017-2** AGEOS (Libreville, Gabon) 3-6/7/ 2017

Workshop Régional sur «La télédétection multi-échelle au service du développement durable : du satellite au drone TMDD» tenu à Libreville-AGEOS (Gabon), du 3 au 6 juillet 2017.









#### Activities in 2018

- 1. Regional Workshop : 'GNSS BEIDOU' in collaboration with RCSSTEAP-China April Rabat (Morocco)
- 2. Regional Workshop : '3D forest mapping from Lidar data and optical satellite imagery in collaboration' with ISESCO and Cameroon authorities May Yaoundé (Cameroon)
- 3. International Conference 'African Large Rivers Basin Hydrology' with Medfriend May Algiers (Algeria)
- 4. Regional Workshop : 'GNSS applications' in collaboration with ISESCO July Ouagadougou (Burkina Faso)
- 5. Regional Workshop : 'Microsatellite and nano satellite technologies' in collaboration with RCSSTEAP-China October Rabat (Morocco)
- 6. Regional Workshop : **'GNSS applications\_ SBAS' in** collaboration with JPO (Joint Programme Office) & Egnos-Africa November Dakar (Senegal)
- 7. Regional Workshop : 'Applications of Remote sensing and GIS in Earth Sciences' in collaboration with **AIDMO September Rabat (Morocco)**







Formation de courte durée sur le Système Mondial de Navigation par Satellite BeiDou (BDS)

Rabat, Maroc 23 - 26 avril 2018



**GNSS** Activity Short Course : 'Global BeiDou Satellite Navigation System (BDS)' EMI (Rabat, Maroc) 23-26 April 2018

2018-1







Regional Workshop: '3D Forest Mapping from Lidar Data and Satellite Images'

#### CNDT-MINRESI (Youndé, Cameroon) 2-4/5/2018



#### La cartographie forestière en 3D à partir des données Lidar et des images satellitaires optiques

Yaoundé, Cameroun, du 30 avril au 4 mai 2018 Présidé par Son Excellence Madame le Ministre de la Recherche Scientifique et de l'Innovation du Cameroun

Détails








#### **Regional Workshop**: 'Microsatellites Technology'



#### EMI-CRASTE-LF (Rabat, Morocco) 22-26/10/2018



#### **Regional Workshop : 'GNSS- Augmentation par satellites (SBAS)'**



JPO (Dakar, Senegal) 13-15/11/2018



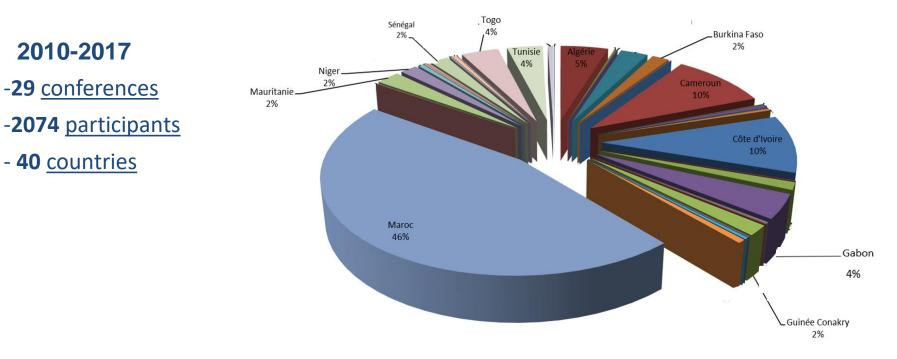




# Regional Workshop : 'Contribution of Earth Observation Techniques to Geological Mapping and Mining Prospecting'



Scientific Institute (Rabat, Morocco) 10-14/12/2018



Conferences

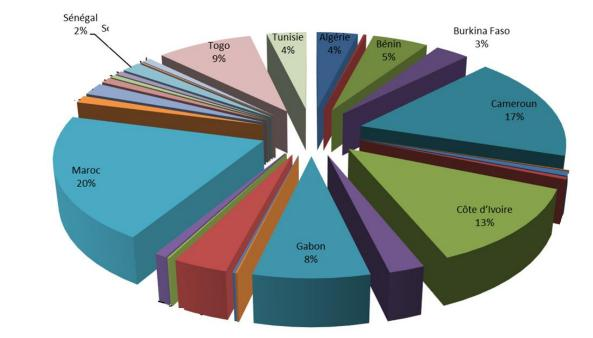


2010-2017

-25 Short Courses

-725 participants

- 27 countries



#### **Short courses**



## SMGC 11% GNSS 13% CRNSS activities : 7 - 2 in 2017 - 3 in 2018 Number of participants : 345

#### % Number of participants





•

- By putting data and educational resources created in the scientific events on the CRASTE-LF website <u>crastelf.org.ma</u>:







#### By establishing the link with other geoportals such as the GEOCAB, GEOSS etc





## • - <u>By developing Open</u> Geoportal Data

HSR More F BLUE				
Approche Spatialisée de l'Impact des activités aGricoles au Maghreb sur les transports solides et les ressources en Eau De grands bassins versants				
	ENGLISH FRANÇAIS			
HOME PROJECT - DATA AND GIS PICTURES -				
You are here: Accuell > Data and GIS > The maps				
The maps				
SIGMED GEPORTAL (Bouregreg Success Story - Morocco)				
The contour of the basin, click on:	Administrative divisions click on:			
Pedology, click on:	vegetation click on :			
The hydrographic network click on:	Geology click on :			
Bouregreg Sub-basins click on:				



Participation in some European Research Program by promoting the Earth Observation for development in the African countries







International

#### Regional and International organisations



**Centres Régionaux** *CSSTE-AP - India CSSTE-EL - Nigéria CRECTEALC - Mexique RCSSTEWA - Jordanie RCSSTEAP - Chine* 



Alliance of Régional Centres affiliated to UN





International

#### Regional and International organisations







**European Space Agency** 

C.R.T.E.A.N







Institut de recherche pour le développement







National

#### National organisations and institutions

