# QZSS

The Japanese Quasi-Zenith Satellite System

Program Updates and Current status

Fifth International Committee on GNSS Torino, Italy October 18, 2010

#### Mikio AOKI

Director, Secretariat of Strategic Headquarters for Space Policy, Cabinet Secretariat, Government of Japan

### **QZSS** outline

## Quasi-Zenith Satellite System

- Characteristic:
  - □ GPS Complementary
  - GPS Reinforcement
  - ☐ Short message
- Coverage: East Asia and Oceania region
- Six Signals:
  - □ *L1C/A*, *L1C*, *L2C* and *L5*
  - □ L1-SAIF on 1575.42 MHz
  - □ LEX on 1278.75MHz
- First satellite (MICHIBIKI): launched in September 2010

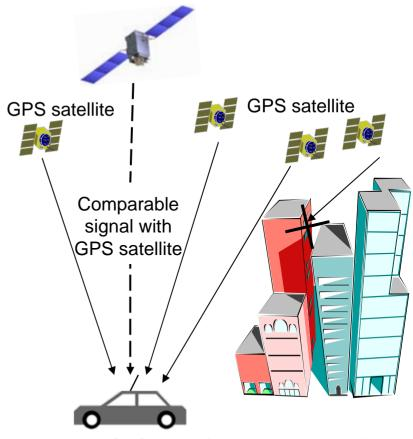


# **GPS Complementary**

#### QZSS improves positioning availability time

Complementary signals sent from high elevation will improve the time percentage of positioning availability from 90 % (GPS only) to 99.8 % \* (GPS + 3 QZS satellites.)

#### Quasi-Zenith Satellite



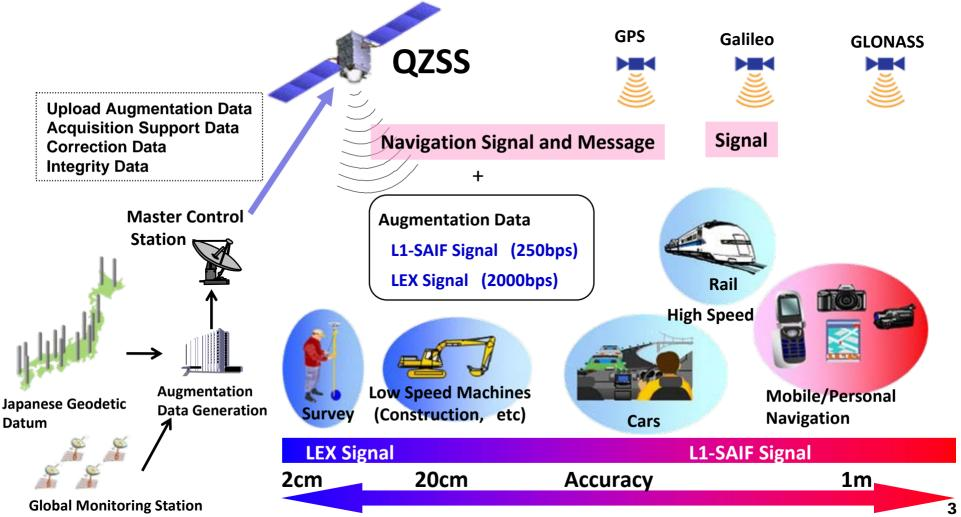
GPS users (car navigation etc.)

<sup>\*</sup> The time percentage that the position dilution of precision (PDOP) is less than 6 when a satellite whose elevation angle is 20 degrees or over is used for positioning calculation.

### GPS Reinforcement

QZSS improves positioning accuracy

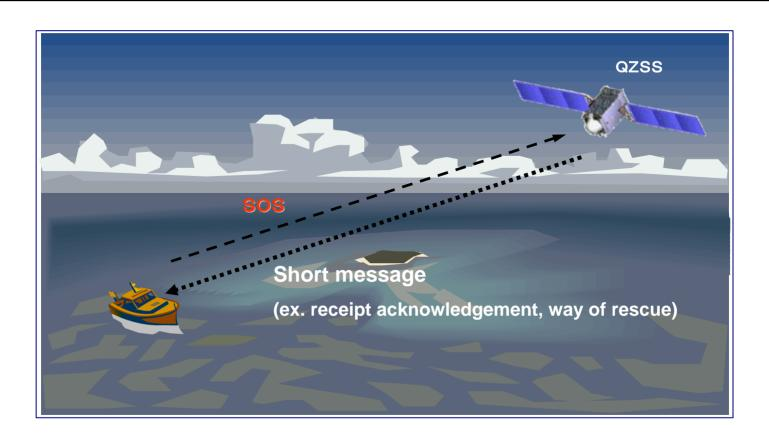
QZSS upgrades the positioning accuracy to one meter or even a centimeter level.



## Short message

#### QZSS can send short message

QZSS enables us to add emergency information such as disaster information to positioning signals and reinforcement signals, and transmit such signals with additional information to all at once.





### **Back Ground Act**

- May 2008 : Space Basic Law
- Jun 2009 : Basic Plan for Space Policy
- Aug 2010 : The decision of Strategic Headquarter for Space Policy on "Promotion of Space Policy for the time being".
  - □ The QZSS Project Team composed of the Parliamentary Secretary of the related ministries was established.
- Sep 2010 : Budget request for the 2<sup>nd</sup> QZSS study

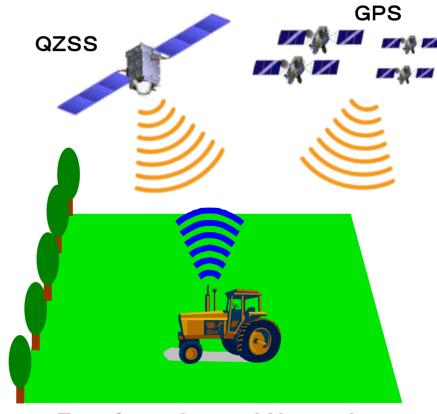
## Future Plan regarding QZSS

- The QZSS Project Team is deliberating the following items and will decide on a development policy for the second and subsequent satellites by the end of 2011.
  - Specific field and method of utilization in the public sector
     (e.g. guarantee of national security, improvement of safe and secure for the citizens and the others)
  - Outcome and task for their achievement
  - □ Specific field and method of utilization in the private sector (e.g. creation of new industries, cost reduction and the others)
  - □ Interoperability with GPS, Galileo and the other GNSS and cooperation in the Asia-Pacific region on QZSS etc.
- In the near future, working group comprised of specialists will be established under the Strategic Headquarters for Space Policy.
- From the end of this year, technical and utilization verification regarding the first satellite will be started.

# Application implemented by the QZSS Precision Agriculture based on iT Automatic Driving

Using a reinforcement signal from the QZSS, accurate positioning of about +/- 10 cm (target) become possible without ground network.





**Free from Ground Network** 

# Application implemented by the QZSS Construction based on iT Automatic Driving

Using a reinforcement signal from the QZSS, accurate positioning of about +/- 10 cm (target) become possible without ground network.





**Free from Ground Network** 

## Application implemented by the QZSS Emergency Evacuation

Using L1-SAIF from the QZSS, effective evacuation guidance become possible.

