



## Seamless GNSS through integrated user equipment: A joint evaluation of US and EU systems

Ken Alexander, Federal Aviation Administration Ignacio Fernández Hernández, European Commission

International Committee on GNSS - ICG-5 Meeting Torino, Italy 18 October 2010







- On 29 July 2010, the Government of the United States, the European Union (EU) and its Member States announced the conclusion of an initial phase of consultations affirming user interoperability and enhanced performance of combined GPS and Galileo receivers performance under the auspices of their
  - 2004 Agreement on the Promotion, Provision and Use of Galileo and GPS Satellite-Based Navigation Systems and Related Applications
- U.S./EU GPS-Galileo Agreement established Working Group C as "to promote cooperation on design and development of next generation of civil satellite-based navigation and timing systems"





### **WG-C terms of reference included:**

- GPS/Galileo Receiver Integration and Performance Description
  - Phase A: Civil applications (excluding safety-of-life)
  - Deliverable: Joint document describing combined system performance for typical civil receivers
- Combined SBAS Performance Description
  - Phase A: SBAS performance for Safety-of-life
  - Deliverable: Joint document describing combined system performance for SBAS civil receivers





- Subgroup established in Mar 2009 to evaluate GPS/Galileo combined performance for common open civil services
- Subgroup also established in Mar 2009 to evaluate SBAS combined performance
  - · Ensure interoperability amongst WAAS and EGNOS
  - Compare performance between SBAS and GPS user equipment



## WG-C Papers on Combined Performances




<b>EU-US Cooperation on Satellite Navigation</b> Working Group C	EU-US Cooperation on Satellite Navigation Working Group C		
COMBINED PERFORMANCES FOR OPEN GPS/GALILEO RECEIVERS	COMBINED PERFORMANCES FOR SBAS RECEIVERS USING WAAS and EGNOS		
Final version July 19, 2010	Final version July 19, 2010		
The technical information contained in this note does not represent any official US Government, FAA, EU or EU Member States position or policy. Neither organisation from the US or the EU makes any warranty or guarantee, or promise, expressed or implied concerning the content or accuracy of the views expressed herein.	The technical information contained in this note does not represent any official US Government, FAA, EU or EU Member States poitfion or policy. Neither organization from the US or the EU makes any warranuty or guarantee, or promise, expressed or implied concerning the content or accuracy of the views expressed herein.		

The technical information contained in this note does not represent any official US Government, FAA, EU or EU Member States position or policy. Neither organisation from the US or the EU makes any warranty or guarantee, or promise, expressed or implied concerning the content or accuracy of the views expressed herein.



# **Combined GNSS Performances**







### **Overall Objectives:**

- Assess performance of future GPS and Galileo services by showing the performance of combined GPS III and Galileo open civilian signals
  - L1C / E1 and L5 / E5A
- Compare GPS, Galileo, and GPS/Galileo combined performance for three receiver types using four study cases
- Serve as a precedent for subsequent analyses on combined performance of other systems and services
- Facilitate multilateral discussions in other forums



Content

Ionosphere

Receiver types

- Troposphere
- Multipath
- Interference
- GPS/Galileo Assumptions

**Combined GNSS performances** 

- Performance Metrics
- Study Cases
- Results











- Three receiver types:
  - Single Frequency SF BOC(1,1)
  - Single Frequency SF MBOC
  - Dual Frequency DF

Receiver type	Frequency Mode	Processed Signals	Modulations	Bands and Bandwidths
SF BOC(1,1)	Single Frequency	GPS L1C, Galileo E1	BOC(1,1)	1575.42 MHz ± 2 MHz
SF MBOC	Single Frequency	GPS L1C, Galileo E1	MBOC	1575.42 MHz ± 7 MHz
DF	Dual Frequency	GPS L1C + L5, Galileo E1 + E5a	MBOC - BPSK-R(10)	1575.42 MHz ± 7 MHz 1176.45 MHz ± 10 MHz





- Three ionospheric activity periods considered: maximum, average, minimum. GPS's Klobuchar ionospheric correction model for SF receivers
- Tropospheric model representing state-of-art solutions already existing in receivers
- Two multipath models representing urban (Jahn) and open-sky (Mats-Brenner) environments
- No interference considered



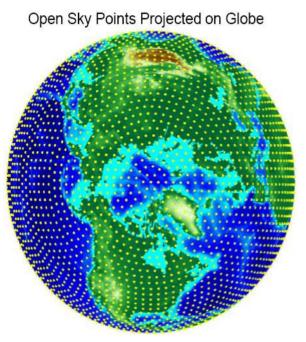


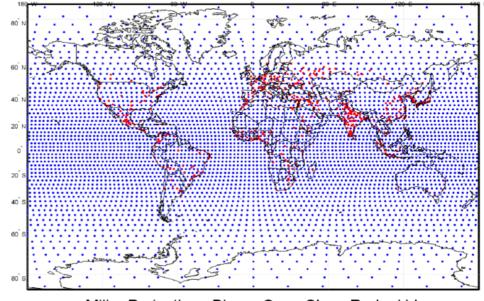
- Nominal constellations of 24 and 27 satellites for GPS and Galileo respectively
- Constellations synchronised as of Jul 1st 1993 00:00:00
- No satellite failures considered
- System synchronisation through GGTO





- VPE, HPE, Availability of accuracy
- User site determination:
  - Regular grid of equally distributed points
  - Urban points representing population exceeding one-half million or more





Miller Projection: Blue = Open Sky; Red = Urban





- Principal: Effects on VPE and HPE arising from different constellations, environments, receivers, and solar cycle periods
- Half-sky: Effects on VPE and HPE in a partially occluded sky which eliminates satellites with azimuths between Zero and 180 degrees. The average solar cycle period is considered in this case
- Urban-Global 15°: Effects on VPE and HPE with peak solar period and all sites in the world considered urban
- Urban-Global 30°: Effects on VPE and HPE masking out elevation angles lower than 30°

All study cases conducted for GPS, Galileo, GPS plus Galileo, and three receiver types







Study	Principal Study Urban	Principal Study Open Sky	Half-Sky	Urban Global 15º	Urban Global 30º
lono spheric Activity	Maximum	Maximum			
	Average	Average	Average	Maximum	Maximum
	Minimum	Minimum			
Multipath model	Jahn	Mats Brenner	Mats Brenner	Jahn	Jahn
Receiver types	SF BOC(1,1)	SF BOC(1,1)	SF BOC(1,1)	SF BOC(1,1)	SF BOC(1,1)
studied	SF MBOC	SFMBOC	SF MBOC	SF MBOC	SF MBOC
	DF (WLS iono combination)	DF (iono-free combination)	DF (iono-free combination)	DF (WLS iono combination)	DF (WLS iono combination)

#### International Committee on GNSS - ICG-5



## **Sample Results: Principal**



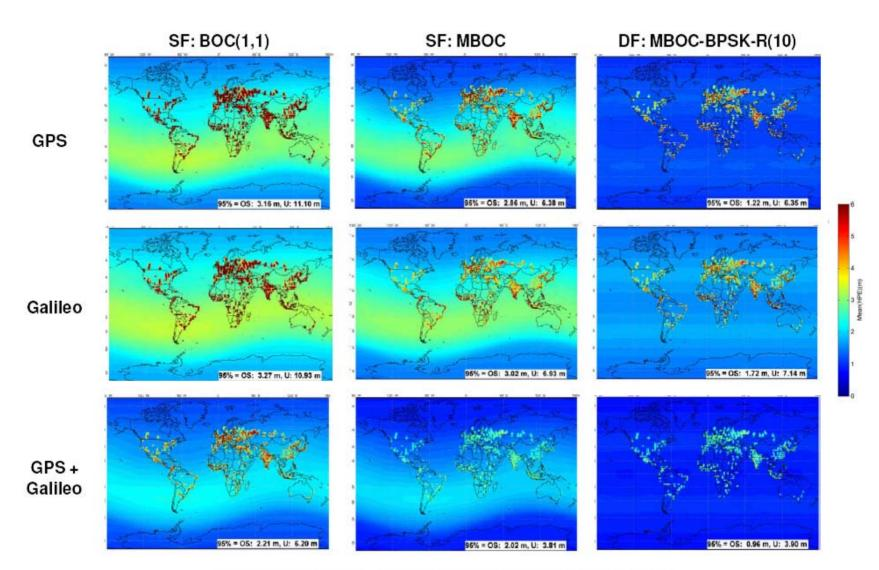


Figure 3-2: Principal Study - Comparison of Mean HPE(m) for Average Solar Cycle



## Sample Results: Half-Sky






Figure 3-5: Half Sky Study - Availability of Accuracy (H=12m; V=14m); no satellite failure



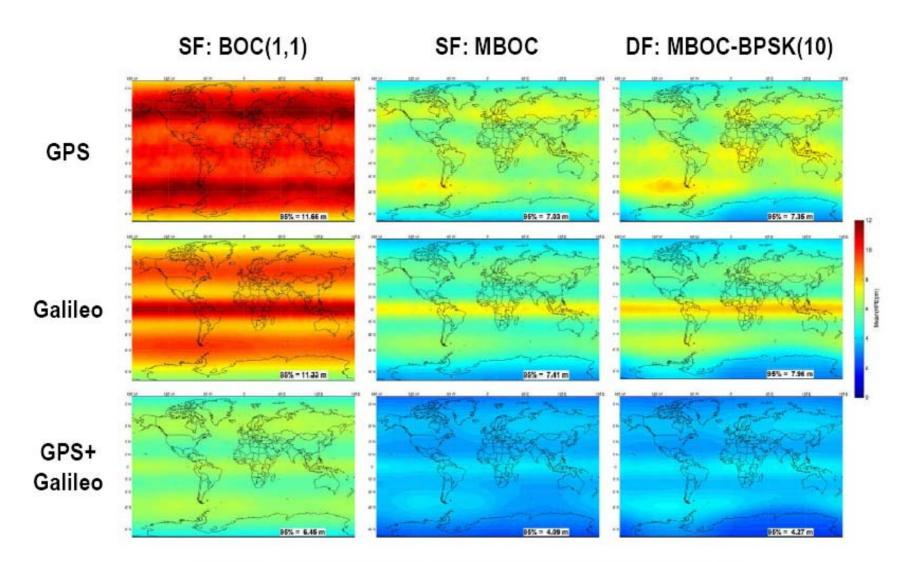


Figure 3-6: Urban Global Study (15") - Comparison of Mean HPE(m) for Peak Solar Cycle





- EU/US consolidated common performance analysis and simulation environment
- Validation of single frequency ionospheric error model
- Comparison of multipath models for urban/open sky
- Dual-frequency combination for high-multipath environments (WLS)

This technical note was prepared by the Working Group C with the MITRE Corporation and University FAF Munich as main contributors and with the participation of Stanford University and DLR. The technical activities leading to the results presented in this note were conducted by the MITRE Corporation and University FAF Munich.






- Combination of GPS and Galileo led to noteworthy performance improvements as compared to single system performance
- Most significant improvement is for partially obscured environments, where buildings, trees or terrain block portions of the sky.
- Dual-frequency receivers provide additional improvement over single-frequency in most environments
- Study illustrates benefits expected from future broadband signals on GPS and Galileo and other future GNSS systems



# **Combined SBAS Performances**



\*\*\*\*





- Assess global, combined performance for GPS Space-Based Augmentation System (SBAS) receivers
  - Using European Geostationary Navigation Overlay Service (EGNOS) and GPS Wide Area Augmentation System (WAAS)
  - For safety-of-life applications



- Overview of SBAS
  - Role of SBAS
  - Different SBAS systems and stage of development
- SBAS Interoperability and Architecture
  - Role of ICAO SARPs and Interoperability Working Group
  - How an SBAS augments GPS
- SBAS Services and Evolution
  - Focus is on aviation and all phases of flight
  - Defines service area
  - Evolution of SBAS and focus on incorporation on new civil signals and consideration of additional GNSS constellations

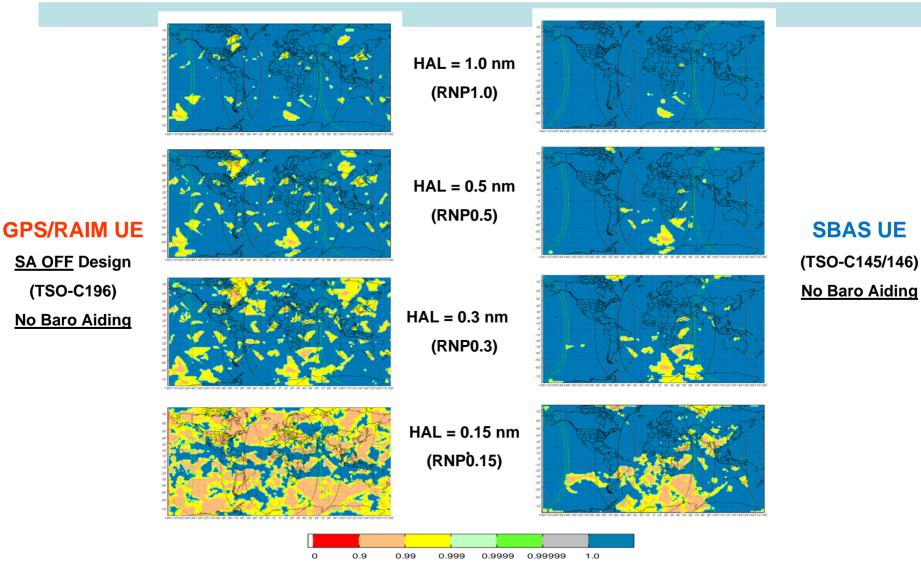


- Performance Assessment
  - Provides both Receiver and System Assumptions
  - The assumptions included were specified by work efforts conducted in ICAO NSP
  - Comparison made between GPS/RAIM UE and SBAS/RAIM UE
    - Includes results from both a nominal 24 SV constellation and on that is degraded
    - $\cdot$  Evaluation consisted of looking at various RNP levels
- Performance Results Summary



### GPS and Current SBASs, 24-Satellite GPS Constellation, No Baro Aiding (GPS URA = 4 m)

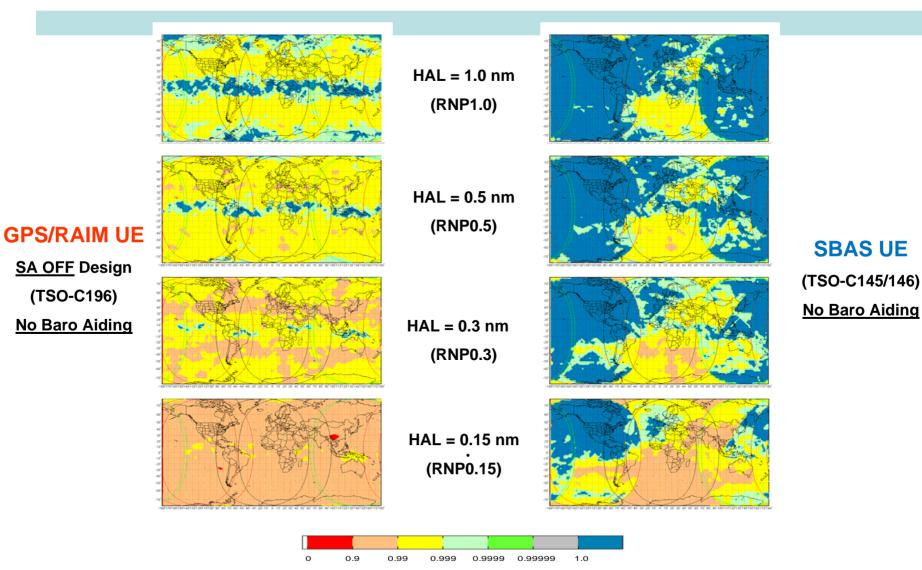






### GPS and Current SBASs, 23-Satellite Degraded Constellation (GPS URA = 4 m)





International Committee on GNSS - ICG-5





- Performance obtained with SBAS UE is "always" better than obtained by GPS/RAIM performance
- SBAS user equipment maintains service when GPS service is degraded (outages) much better than GPS/RAIM user equipment
- Performance of SBAS vs. GPS improves as HALs are improved (decreased)
- SBAS service is more robust in northern hemisphere where SBAS implementations exist than in southern hemisphere





- Performance in Southern hemisphere reflects SBAS availability improvements when GEO ranging is enabled
  - Assumes a more precise characterization of spatial degradation is implemented (Message Type 28)
- Overall, service improves relatively little with additional satellites but degrades noticeably with satellite outages
  - Satellites in primary slots contribute much more to service than satellites in other locations
- Results confirmed improved availability for a wide range of aviation services in both hemispheres and significantly improved robustness to GPS satellite outages





- Maintain civil GPS and Galileo compatibility and interoperability for end users around the world
- Raise the state-of-the-art in navigation positioning, and timing services for users worldwide
- Assess performance of GPS and Galileo open signals with advanced receiver techniques for integrity monitoring (ARAIM)
- Evaluate SBAS Performance for non-aviation users
- Improve safety-of-life services, through development of future SBAS standards for dual-frequency and multi-constellations





# Thank you

Results are available as a public release:

- 1. Combined Performances for SBAS Receivers Using WAAS and EGNOS; and
- 2. Combined Performances for Open GPS/Galileo Receivers

Papers are available at: <a href="http://www.unoosa.org/oosa/en/SAP/gnss/icg/providersforum.html">http://www.unoosa.org/oosa/en/SAP/gnss/icg/providersforum.html</a>,

http://pnt.gov/public/docs/#studies, or

http://ec.europa.eu/enterprise/policies/satnav/documents/index\_en.htm

Ken Alexander, Federal Aviation Administration

Ken.Alexander@faa.gov

Ignacio Fernández Hernández, European Commission

ignacio.fernandez-hernandez@ec.europa.eu