

NAVIPEDIA

"The reference for Global Navigation Satellite Systems"

Javier Ventura-Traveset José Angel Avila-Rodriguez Carlos López de Echazarreta

NAVIPEDIA




NAVIPEDIA is an ESA's initiative (EGEP) aiming at becoming the reference for GNSS general knowledge on the Internet.



NAVIPEDIA: Why?

- Proliferation of GNSS: The current GNSS international scenario is very dynamic, including the modernization of the legacy GPS and GLONASS as well as the emergence of new satellite navigation systems including Galileo in Europe and COMPASS in China, but also Satellite Based Augmentation and Regional satellite systems.
- Satellite navigation is progressing at such a rapid pace that it is difficult to keep track of the latest evolutions, satellite launches, technologies or even systems and signals. Furthermore, books on GNSS are rapidly outdated and incorrect information can be found scattered over the internet.
- NAVIPEDIA is launched by ESA aiming at having a single entry point GNSS educational portal (or wiki) to support the transfer of GNSS know-how to the public, providing a common, complete and trustable compilation of reference updated knowledge in GNSS.



NAVIPEDIA: Mission (1/2)



 Foster the transfer of knowledge: the main mission of NAVIPEDIA is to foster the transfer of knowledge in the field of GNSS. NAVIPEDIA enables users to access updated information of the existing GNSS systems, applications, receivers and fundamentals.



Reliable GNSS knowledge generated by best GNSS experts
 worldwide: NAVIPEDIA adopts the concept of wiki products anyone can comment, propose modification to an existing
 article, suggest a new topic or submit a draft article. However,
 NAVIPEDIA differs from other wikies: there is a robust content
 management that ensures the quality, reliability and
 consistency of the stored GNSS information.



QZ5S

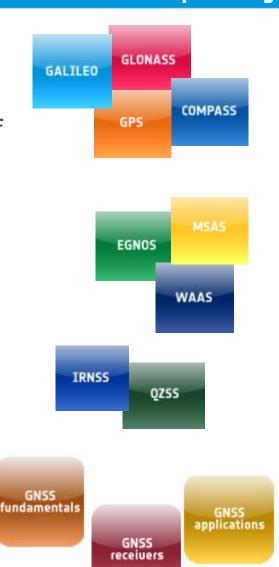




NAVIPEDIA: Mission (2/2)



- NAVIPEDIA is conceived as a collaborative GNSS encyclopaedia with the objective to foster the transfer of knowledge in the field of GNSS.
- NAVIPEDIA is then built on a web-based software platform hosted in a repository server and it is freely accessible to the public.
- The design of the platform considered usability aspects such as learnability, efficiency as well as completeness and correctness of the contents.



NAVIPEDIA: Organisation (1/3)



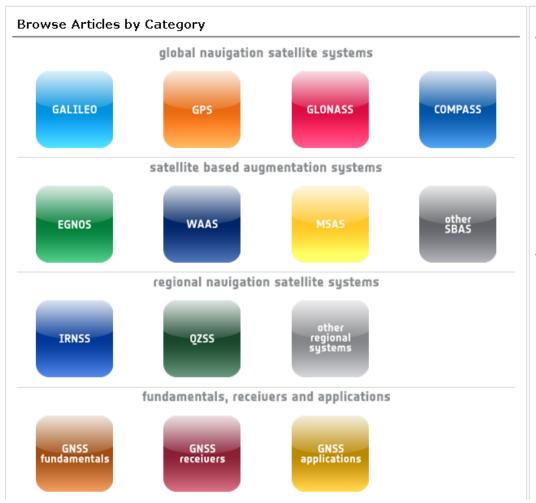
- NAVIPEDIA content development priorities remain, being focused on:
 - Who: GNSS
 - Where: Globally
 - What: GNSS Systems, GNSS Fundamentals, GNSS Applications, GNSS Receivers
 - GNSS Community: General users, University, GNSS expert users, GNSS Industry, and GNSS Application developers
- NAVIPEDIA is then organized in the following categories:
 - Global Navigation Satellite Systems
 - Satellite Based Augmentation Systems
 - Regional Navigation Satellite Systems
 - GNSS fundamentals
 - GNSS receivers
 - GNSS applications

NAVIPEDIA: Organisation (2/3) © esa



www.navipedia.org

The reference for Global Navigation Satellite Systems.



News

- Galileo Programme Press Briefing at ILA Berlin Air and Space Show 2012
- Countdown: a month to go to Galileo's next launch.
- · Fourth Galileo satellite reaches French Guiana launch site
- 50 years of space for Norway
- Next Galileo satellite reaches French Guiana launch site
- Mission accomplished, GIOVE-B heads into deserved retirement
- Space signal demonstrates Galileo interoperability with GPS
- ESA extends its navigation lab in readiness for Galileo testina.

Quick References

- Acronym List >
- GALILEO Brochure (ESA)
- Current and Planned Global and Regional Navigation Systems (UNOOSA-ICG)





NAVIPEDIA: Organisation (3/3) @esa



www.navipedia.org

Pages in category "Fundamentals"

The following 181 pages are in this category, out of 181 total.

Α

- ARAIM
- Accuracy
- · AltBOC Modulation
- · An intuitive approach to the GNSS positioning
- Antenna Phase Centre
- Antisymmetric Sequences
- · Atmospheric Effects Modelling
- · Atmospheric Refraction
- Atomic Time
- Autocorrelation & Power Spectral Density
- Availability

- Bancroft Method
- · Best Linear Unbiased Minimum-Variance Estimator (BLUE)
- Binary Coded Symbols (BCS)
- Binary Offset Carrier (BOC)
- Binary Phase Shift Keying Modulation (BPSK)
- · Block-Wise Weighted Least Square

C

- CBCS Modulation
- CDMA FDMA Techniques
- CEP to ITRF
- COMPASS Signal Plan
- Carrier Phase Ambiguity Fixing
- · Carrier Phase Cycle-Slip Detection
- Carrier Phase Wind-up Effect
- Carrier phase ambiguity fixing with three frequencies
- Carrier phase ambiguity fixing with two frequencies
- Carrier-smoothing of code pseudoranges
- Cartesian and ellipsoidal coordinates
- Celestial Ephemeris Pole
- Clock Modelling
- Code Based Positioning (SPS)
- Code and Carrier Based Positioning (PPP)

G cont.

- GALILEO Navigation Message
- GALILEO Signal Plan
- GBAS Fundamentals
- · GBAS Standards
- GBAS Systems
- GLONASS Navigation Message
- GLONASS Satellite Coordinates Computation
- GLONASS Signal Plan
- GNSS Augmentation
- GNSS Basic Observables
- GNSS Broadcast Orbits
- GNSS Interference Model
- · GNSS Measurement features and noise
- GNSS Measurements Modelling
- GNSS Modulation Schemes
- GNSS Performances
- GNSS Satellites Orbit
- GNSS signal
- · GNSS systems description
- . GPS C1, P1 and P2 Codes and Receiver Types
- GPS Navigation Message
- GPS Signal Plan
- GPS and Galileo Satellite Coordinates Computation
- Gaussian Minimum Shift Keying (GMSK)
- Generic BCS Signals
- Geometric Range Modelling
- Ground-Based Augmentation System (GBAS)

Н

Hard Limiting

- ICRF to CEP
- IRNSS Signal Plan
- Instrumental Delay
- Integrity

P cont.

- Power Spectral Density of Sine-phased BOC
- Power Spectral Density of the AltBOC Modulation
- Power Spectral Density of the CBCS Modulation
- Precise GNSS Satellite Coordinates Computation
- Precise Point Positioning
- Precise modelling terms for PPP
- Principles of Compatibility among GNSS
- Principles of Interoperability among GNSS

- OZSS Signal Plan
- · Ouadrature Product Sub-carrier Modulation

- RAIM
- RAIM Algorithms
- RAIM Fundamentals
- RTK Fundamentals
- RTK Standards
- RTK Systems
- Real Time Kinematics
- Receiver Antenna Phase Centre
- Receiver noise
- Reference Frames in GNSS
- Reference Systems and Frames
- · Regional Datums and Map Projections
- Relativistic Clock Correction
- Relativistic Path Range Effect

S

- SBAS Fundamentals
- SBAS General Introduction
- SBAS Standards
- SBAS Systems
- Satellite Antenna Phase Centre

NAVIPEDIA: Users



www.navipedia.org

- NAVIPEDIA potential users include: GNSS-related institutions; GNSS involved professionals; GNSS actual and potential users; GNSS actual and potential service providers; academic environment (i.e. Educators and students; mainly from Universities); and the general public interested on GNSS.
 This group of potential users has very different needs.
- In order to cover these different needs, all articles in NAVIPEDIA have been categorized in three different levels:
 - Basic aiming at the general public without technical knowledge of GNSS
 - Medium aiming at students, scholars and professionals seeking detailed technical information
 - Advanced aiming at scholars and GNSS professionals seeking very detailed technical knowledge on specific aspects of GNSS technology









NAVIPEDIA: Article example



www.navipedia.org

🖺 Log i



European Space Agency

Navigation	Page [Discussion					Read	View form	View history		Go	Search
Main page Recent changes	If you wish to contribute or participate in the discussions about articles you are invited to join Navipedia as a registered user											
Bookshelf	МВ	OC Mo	dulation									
Work in progress												
Draft articles Request an article			Contents [hide]							fun	dament	tals
How to comment an	1 MB	OC modulatio	on definition and analysis									

article 2 Implementing MBOC 3 On MBOC and Antisymmetric sequences 4 MBOC Tracking Sensitivity Portals 4.1 Code Tracking Sensitivity Educational tools 4.1.1 Effect of longer integrations on code tracking sensitivity External links 4.1.2 Signal structure and DLL code tracking error 4.1.3 Signal structure and DLL sensitivity Information 5 MBOC Interference with other GNSSes 6 References About navipedia Credits

fundamentals Iitle MBOC Modulation J.A Ávila Rodríguez, Author(s) University FAF Munich, Germany. Level Advanced Year of Publication

MBOC modulation definition and analysis

Nearly twenty months after the EU and the US signed the Agreement on the Promotion, Provision and use of Galileo and GPS Satellite-Based Navigation Systems and Related Applications an optimized signal waveform named MBOC (Multiplexed Binary Offset Carrier modulation) was proposed by a common group of experts of the EU and US for GPS L1C and Galileo E1 OS [G.W.

Hein et al., 2006a^[1], [G.W. Hein et al., 2006b^[2] and [J.-A. Avila-Rodriguez et al., 2006d^[3].

Except for the fact that the CBCS definition requires Interplex to multiplex all the signals, the MBOC modulation can be seen a particular case of the CBCS solution where the BCS sequence adopts the known sine-phased BOC-like form. In this sense, MBOC(6,1,1/11) could also be expressed as CBCS([1,-1,1,-1,1,-1,1,-1,1,-1,1,-1],1,1/11) if the requirement on the Interplex Multiplexing were abandoned. The main objective of the common GPS and Galileo signal design activity was that the PSD of the proposed solution would be identical for GPS L1C and Galileo E1

OS when the pilot and data components are computed together. This assures a high interoperability between both signals. This normalized (unit power) power spectral density, specifi Speakers (HP).

Who is who Contact us

How to register

Toolbox

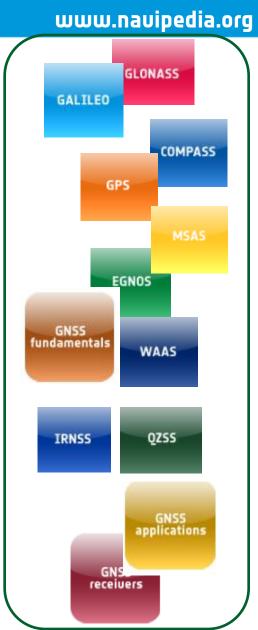
Related changes
Special pages
Printable version

What links here

NAVIPEDIA: Summary



- NAVIPEDIA is a common entry point for GNSS know-how that enables users to access updated information on the existing GNSS Systems, applications, receivers and fundamentals. NAVIPEDIA aims at becoming a reference for GNSS general knowledge on the Internet.
- NAVIPEDIA adopts the concept of Media-wiki products anyone can comment, propose modification to an existing
 article, suggest a new topic or submit a draft article.
 However, there is an important difference that distinguishes
 NAVIPEDIA from other wikies: a robust content
 management and control process ensures the required
 quality, reliability and consistency of stored GNSS
 information.
- NAVIPEDIA follows a collaborative philosophy. Any contribution/partnership is very welcome. This may be done through the official NAVIPEDIA site where anyone can register as user: www.navipedia.org





THANK YOU

→ NAVIPEDIA Contact: navipedia@esa.int

Javier Ventura-Traveset José Angel Avila-Rodriguez Carlos López de Echazarreta