

Seamless Navigation Demonstration Using Japanese Quasi-Zenith Satellite System (QZSS) and IMES

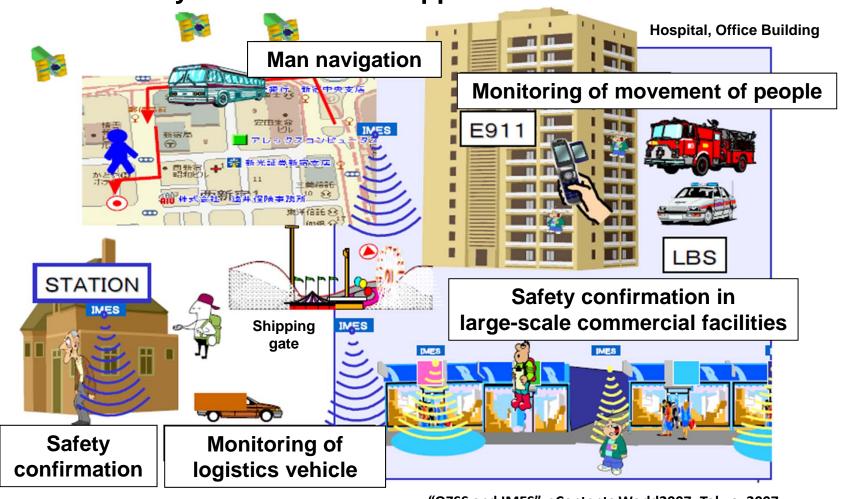
ICG WG-B Application SG Meeting Munich, Germany March 12, 2012

Satellite Positioning Research and Application Center (SPAC)

Necessity of seamless positioning



- Issue of present satellite navigation system ⇒Indoor Navigation
- "Seamless" is key future to extend application field of GNSS

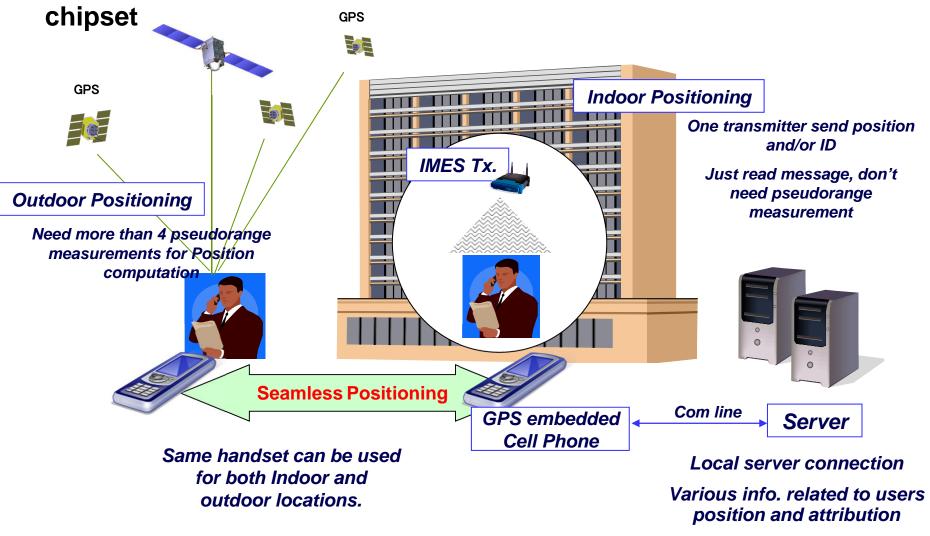


"QZSS and IMES", gContents World2007, Tokyo, 2007 JAXA, GNSS Technologies Inc.

Concept of seamless positioning



Seamless positioning between Indoor and outdoor with common GPS



"One solution for a seamless positioning, IMES concept and compatibility with GNSS signals", ICG-6 WG-B, Tokyo, 2011, JAXA

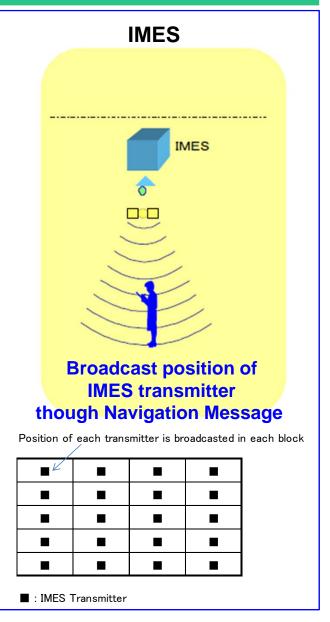


Overview of IMES(Indoor MEssaging System)

Pseudo Lite GPS Repeater Indoor Coaxial Cable **Pseudo** Lite New Approach

- Existence of near far problem of GPS signal
- Issues related to time synchronization
- Cost

"QZSS and IMES", gContents World2007, Tokyo, 2007 JAXA, GNSS Technologies Inc.





- Characteristics of IMES(Indoor MEssaging System)
 - Transmit 3D position directly
 - Moderate accuracy(10-20m)
 - Compatibility with GPS/QZSS signal
 - Target : Cell-phone, smart-phone

	IMES	GPS
Center Frequency	1575.42MHz +/- 8.2kHz	1575.42MHz
PRN ID	173-182	1-32
PRN Code Chip Rate	1.023MHz	1.023MHz
PRN Code Length	1ms	1ms
Data Rate	50bps	50bps
Modulation	BPSK	BPSK
Polarization	RHCP	RHCP

[&]quot;One solution for a seamless positioning, IMES concept and compatibility with GNSS signals", ICG-6 WG-B, Tokyo, 2011, JAXA



IMES message structure

Type #0 : Longitude, Latitude, Floor Id : 90bit, 1.8 sec

Type #1 : Longitude, latitude, Height, Floor : 120bit, 2.4 sec

Type #3 : Short ID : 30bit, 0.6 sec

Type #4 : Medium ID : 60bit, 1.2 sec

Message structure is similar to QZSS and GPS L1C/A


Example of IMES Message

Type #1 Type #3 Bits -> 21 22 23 24 25 26 27 28 29 30 Bits -> 12 13 14 15 18 17 18 19 20 21 22 23 24 25 26 27 28 29 30 Short ID (IDs) word 1 Type, Parity word 1 Type, Parity Preamble, 8bit Floor 9 bits Preamble, 8bit 12 bits 6bits 6bits 0 1 1 0 0 CNT word 2 Parity Latitude 21bits (MSB) 3bit 6bits CNT word 3 Longitude 21bits (MSB) Parity 3bit Lat (LSB) Lon (LSB) word 4 CNT Altitude 12 bits Parity 3bit

[&]quot;One solution for a seamless positioning, IMES concept and compatibility with GNSS signals", ICG-6 WG-B, Tokyo, 2011, JAXA



IMES installation

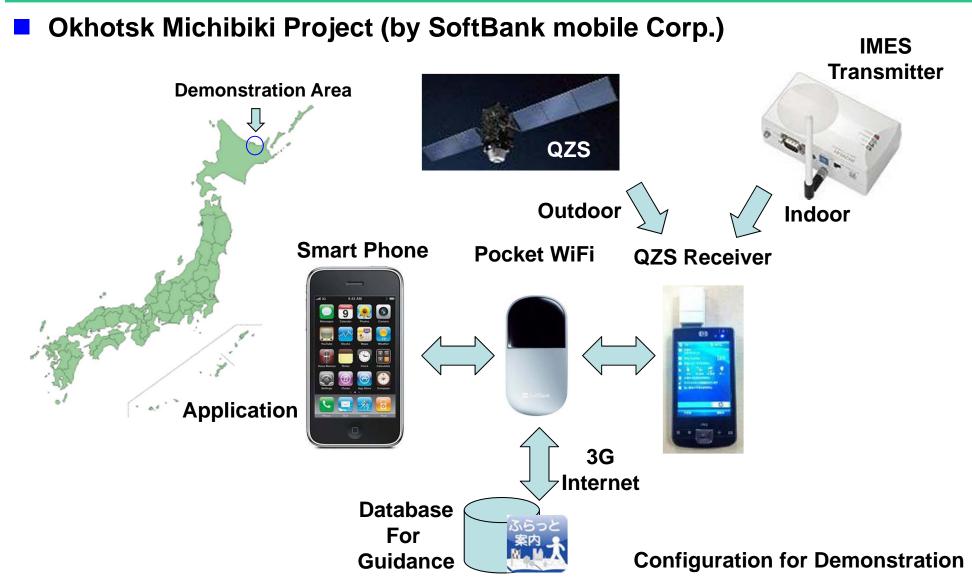


IMES Transmitter



"IMES A proposal for new indoor positioning system", ICG-3, 2008, USA GNSS Technologies Inc. $\,$





"QZSS/IMES seamless navigation demonstration", SPAC Syposium, Tokyo, 2011, Softbank mobile corp.



- Okhotsk Michibiki Project(Cont.)
 - Application for Smart-phone



- Application for iPhone, Android
- Area information for
 - leisure
 - play
 - sightseeing and etc.
- Stamp Rally

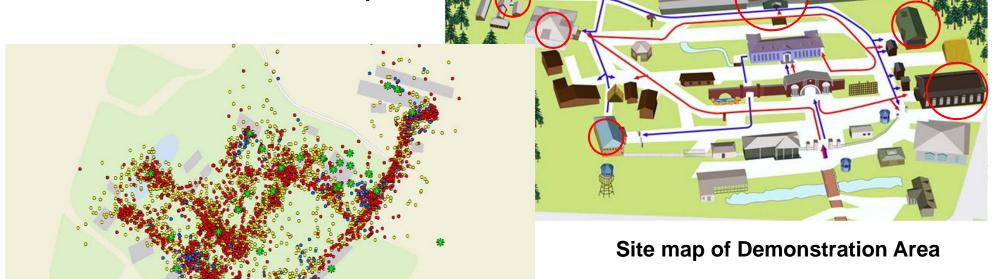


"QZSS/IMES seamless navigation demonstration", SPAC Syposium, Tokyo, 2011, Softbank mobile corp.



Okhotsk Michibiki Project(Cont.)

- Demonstration Results
 - QZSS⇔IMES exchange can be observed at the IMES install point



IMES QZSS

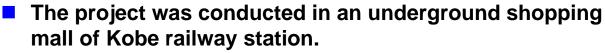
Plot of position information by QZSS and IMES

"QZSS/IMES seamless navigation demonstration", SPAC Syposium, Tokyo, 2011, Softbank mobile corp.

IMES install point

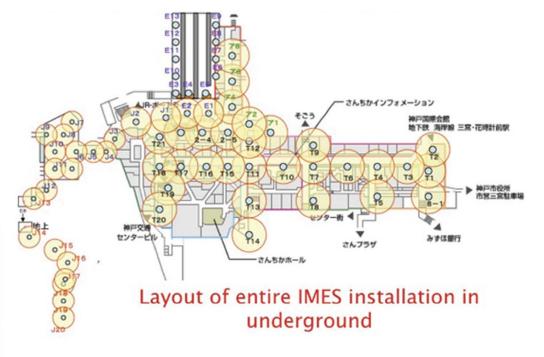


Free mobility project in Kobe(by Kobe prefecture)



Most visitors could follow the route they had chosen or find the destination point using the IMES set-up.

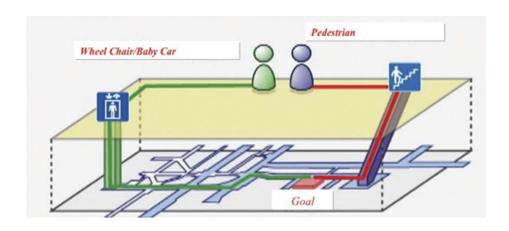




[&]quot;Opening Up Indoors", GPS World, May, 2011



- Free mobility project in Kobe(cont.)
- Intelligent 3D route guidance can be performed based on user preference.
- For example, a user in a wheelchair must be guided by a route that has no staircases, shown by green route in the figure, to reach the destination.
- A pedestrian can be guided by red route, which is the most direct route to the destination.



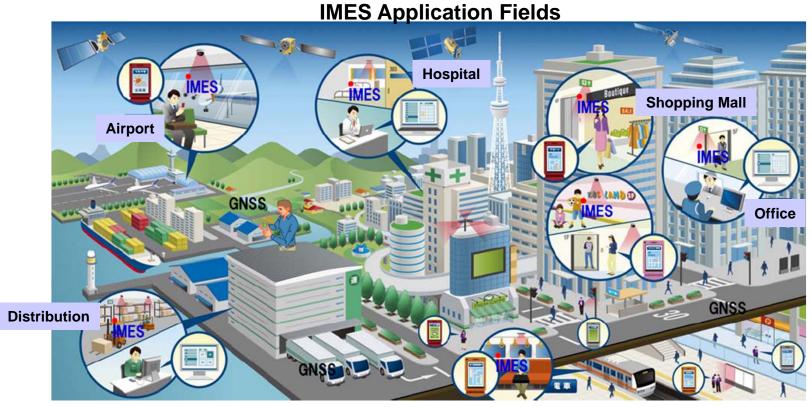


For Indoor environment, cellular phone tracks IMES signal for positioning

[&]quot;Opening Up Indoors", GPS World, May, 2011



- IMES Service Development Campaign (by IMES consortium office)
 - IMES demonstration site is under construction in shopping center of Futagotamagawa.
 - This demonstration site provides seamless navigation environment to LBS system developers to promote unique and powerful application software.





IMES Service Development Campaign(cont.)

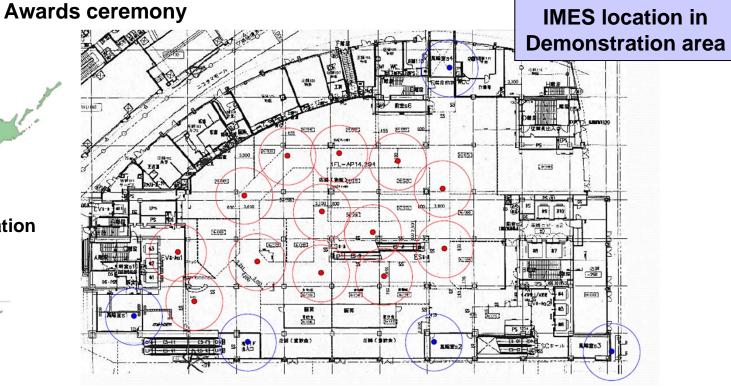
Campaign : Call IMES service applications that cause a stir in the market

2011.12-2012.2 Call for applications

2012.2 First selection

2012.3-5 Application development

2012.6 Location Business Japan 2012/Geospatial EXPO 2012





Demonstration Area

"IMES Service Development Campaign Guideline", IMES consortium office, 2011

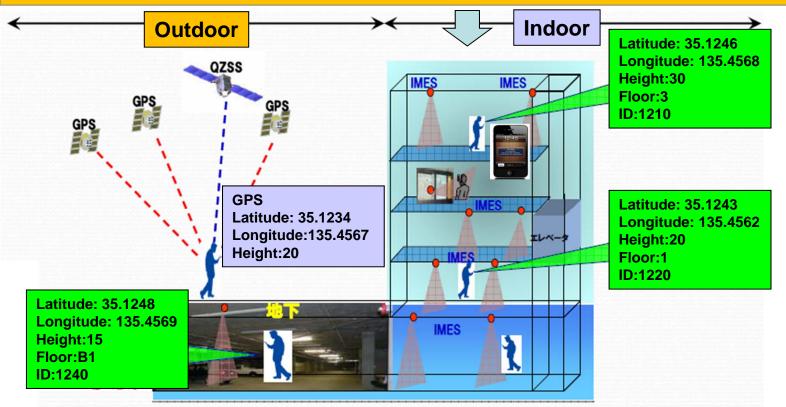


IMES Service Development Campaign(cont.)

Tenant Companies

- Contents
- IMES DB
- Indoor Map
- Advertisement

Navigation, AR(Augmented Reality), Coupon, Signage, Security, SNS and etc.



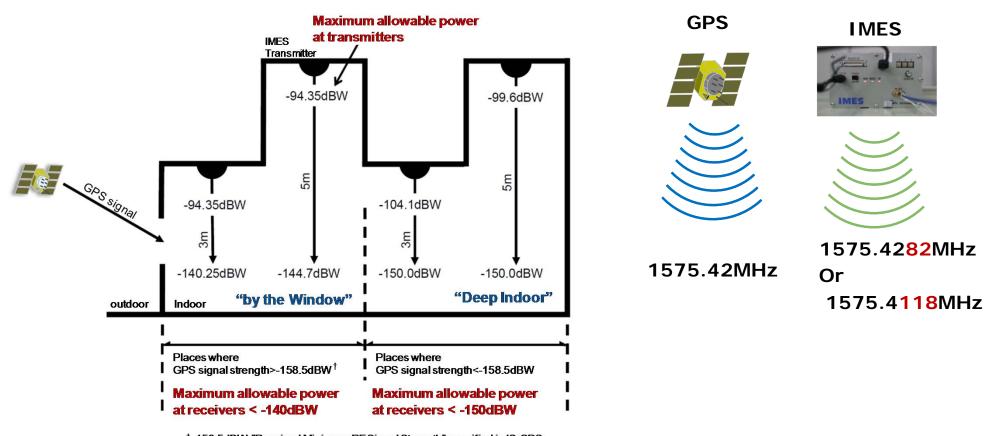


- IMES can be used wherever indoor position data is required.
- Followings are examples of places where IMES might be used
 - Every room of a building, to provide exact room location
 - At entrances, exits, elevators, escalators, staircases, public facilities, and corridors for indoor navigation
 - At every emergency exit for guidance
 - Along hallways and lobbies at set intervals to guide the user
 - In front of shops for advertising and information
 - Complement other positioning systems like Wi-Fi, RF Tag and so on
 - With security cameras to provide accurate position data
 - In factory production lines for automated control of moving objects and etc.

Avoidance of interference to GNSS signals



- Two step measures are taken to avoid interference to GNSS signals
 - > Specifying allowable maximum signal strength
 - Shifting the center frequency of IMES



^{†-158.5}dBW:"Received Minimum RF Signal Strength" specified in IS-GPS.

[&]quot;One solution for a seamless positioning, IMES concept and compatibility with GNSS signals", ICG-6 WG-B, Tokyo, 2011, JAXA