



International Cospas-Sarsat Programme

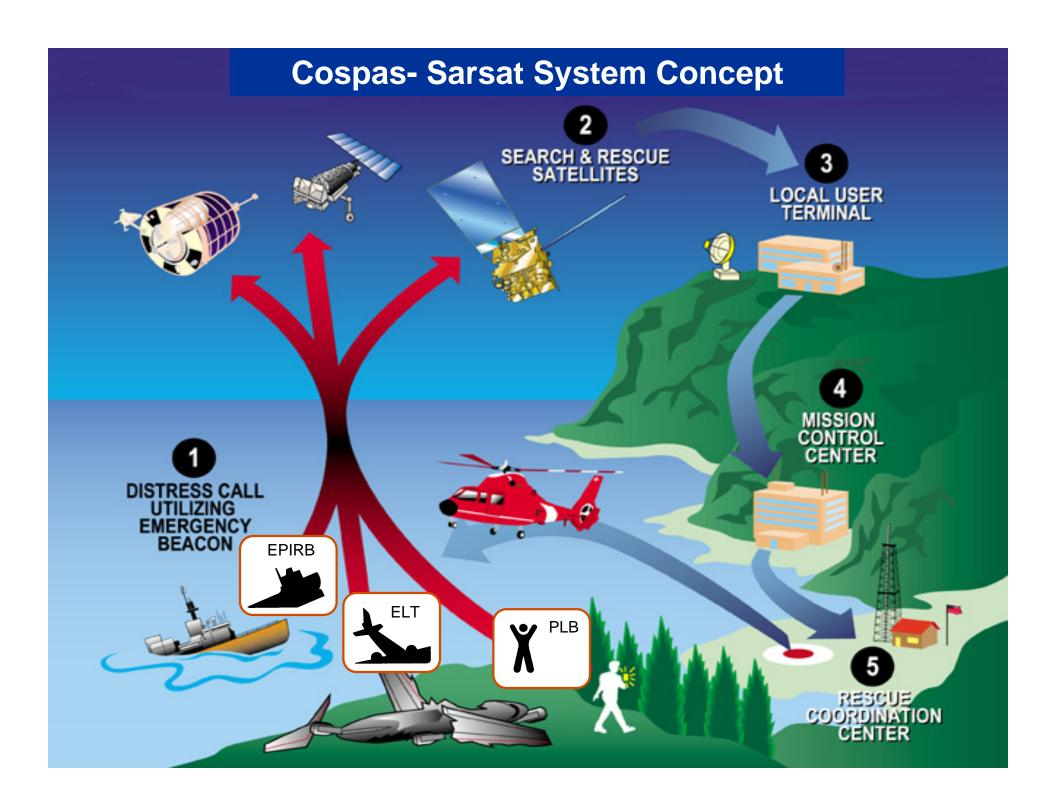
 C/S provides distress alert and location information to Rescue Coordination Centres (RCCs) for aviation, maritime and land users in distress



- Services are provided world-wide and free of charge for the user in distress
- Alerts are provided using satellite systems to relay and process the transmissions of distress radio-beacons operating on 121.5 or 406 MHz

In short, COSPAS-SARSAT takes the "search" out of Search & Rescue







Cospas-Sarsat Overview Participating Countries in 2009



- 4 Founders: Canada, France, Russia and the USA
- **25** Ground Segment Providers
- 9 User States
- 2 Organisations

Algeria Argentina Australia **Brazil** Canada Chile China (P.R.) **Cyprus Denmark** France **Germany** Greece **Hong Kong** India Indonesia Italy **ITDC Japan** Korea (R. of) Madagascar

Netherlands New Zealand Nigeria Norway Pakistan Peru **Poland** Russia Saudi Arabia **Singapore** South Africa **Spain** Sweden **Switzerland Thailand Tunisia Turkey** UK USA Vietnam



Elements of the C/S System

- User
- Beacon
- Space Segment
 - LEOSAR
 - GEOSAR
- Ground Segment
 - Local User Terminal
 - Mission Control Center



















Emergency Beacons

- Two types:
 - 121.5/243 MHz and
 - 406 MHz (GNSS and non-GNSS)
- Three applications:
 - Emergency Position Indicating Radio Beacons (EPIRB)
 - Emergency Locator Transmitters (ELT)
 - Personal Locator Beacons (PLB)





Emergency Beacons



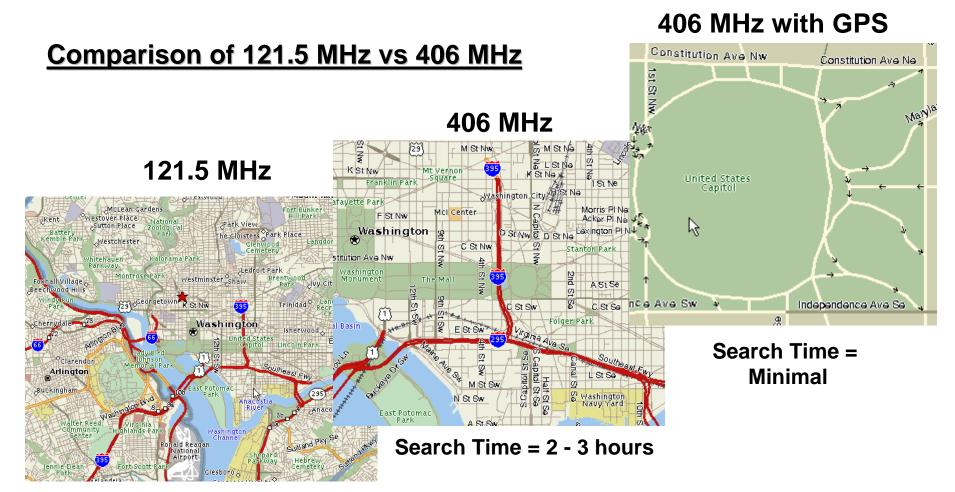




SSAS



Emergency Beacons




Search Time = 12+ hours



Switch to 406!

- From February 2009 the Cospas-Sarsat satellite system will no longer process the 121.5 MHz frequency
- 406 MHz beacons exhibit better performance than "old" 121.5 MHz beacons, but are more expensive currently about US\$ 500 retail price (in the US) for simplest device
- Users could be denied Cospas-Sarsat services if they do not transition to 406 MHz before 2009
- The 406 MHz beacon population was 600,000 at the end of 2007, up 21 % from 2006





INTERNATIONAL 406 MHz BEACON REGISTRATION DATABASE

- Beacon registration essential to SAR operation efficiency
- Beacon registration is the responsibility of States
- Too many unregistered 406 MHz beacons
- Cospas-Sarsat implemented an international registration database to assist States in January 2006
- International database is Internet based and allows:
 - States to use database and control entries if they wish
 - Users to register directly if no other option
 - SAR services to access registration data through Internet



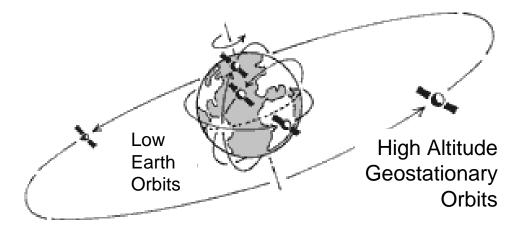
Space Segment

2 Types of Satellites

 Low Earth Orbiting Search And Rescue (LEOSAR)

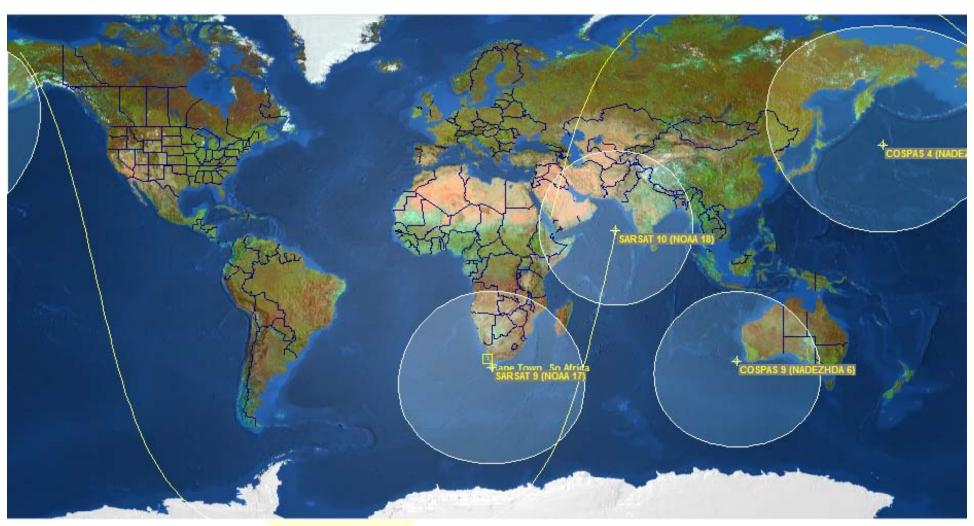
Geostationary
 Orbiting Search And
 Rescue (GEOSAR)







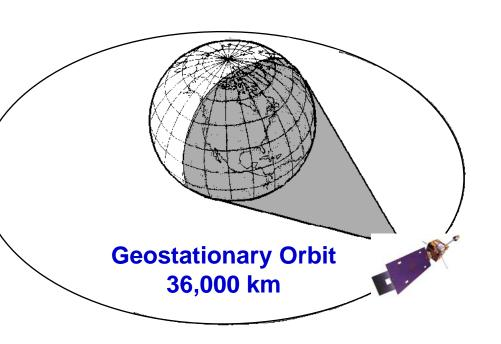
LEOSAR Footprints





GEOSAR

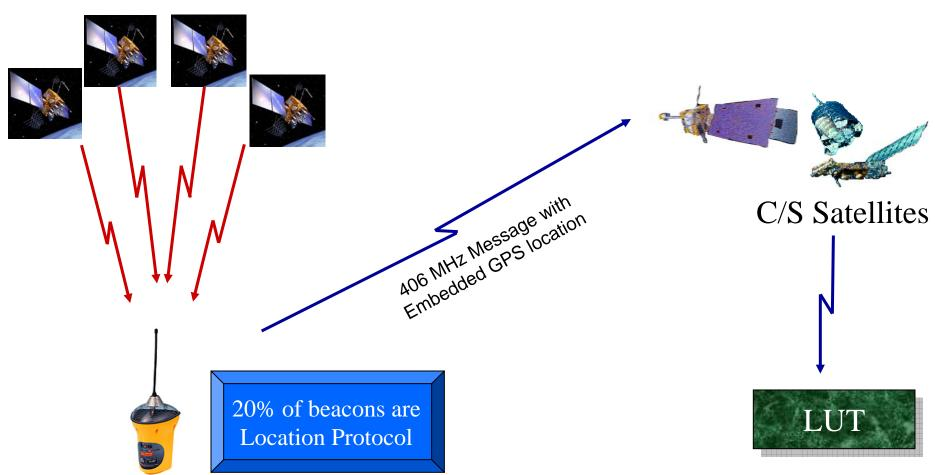
- GEOLUTs detect transmissions from 406 MHz beacons relayed by high altitude geostationary satellites
- Continuous coverage between 70N and 70 S
- Position information must be acquired from GNSS and encoded in beacon message





Use of GNSS in Location Protocol Beacons

4 GPS Satellites





Cospas-Sarsat Today: Combined LEO/GEO System

- At 406 MHz, the Cospas-Sarsat system combines the benefits of its LEO and GEO components:
- MSG GOES GOES

COSPAS

- Global LEOSAR coverage
- Real-time GEOSAR alerting
- Independent LEOSAR
 Doppler positioning
 capability

- Highly accurate GNSS positioning (some beacons only)
- High probability of LEO detection even when GEO blocked
- High system capacity



Current Space Segment

(Last Updated September 2008)

Status of Cospas-Sarsat LEOSAR Payload Instruments

Satellite	Repeater Instruments			SARP		Comments
Satemite	121.5 MHz	243 MHz	406 MHz	Global	Local	Connents
Sarsat-7	F	NO	F	F	F	
Sarsat-8	NO	NO	F	F	F	
Sarsat-9	F	F	F	F	F	
Sarsat-10	F	F	F	F	F	
Sarsat-11	F	F	F	F	F	

Status of Cospas-Sarsat GEOSAR Payload Instruments

	Satellite	Status	GainControl	Comments
	GOES-East (75° W)	F	AGC	
	GOES-West (135° W)	F	AGC	As of 7 April 2008, the SARR on GOES-West has returned to normal operations.
	GOES-13 (105° W)	NO	AGC	During the period when GOES-11 is affected by the solar eclipse, GOES- 13 will be turned on and will remain on for the duration of the solar eclipse season to provide partial coverage for LUTs in view of GOES-13. GOES-13 will be on from 14 August to 19 October 2008.
	INSAT 3A (93.5° E)	L	TBD	System not fully commissioned, however, alerts are used operationally by SAR services.
	MSG-1 (9.5° E)	F	Fixed	Reactivated on 11 August 2008.
	MSG-2 (0°)	F	Fixed	

5 LEO

5 GEO



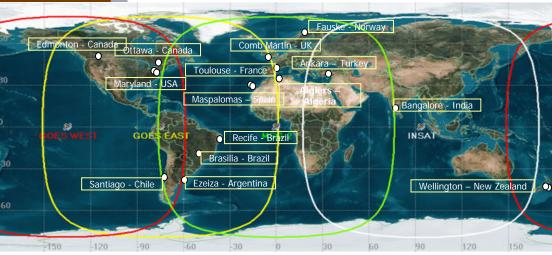


LEOLUTS and **GEOLUTS**



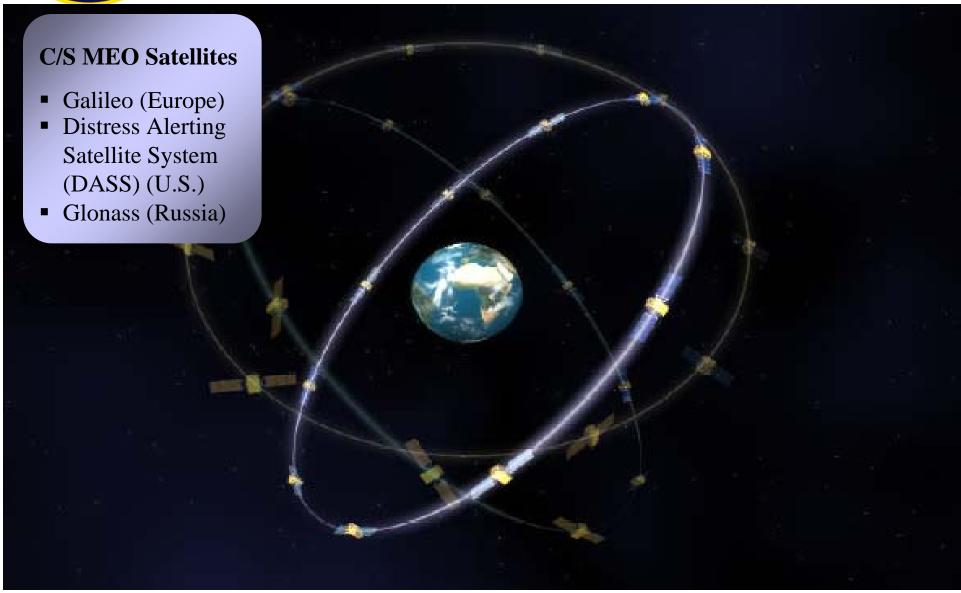
Ground Segment

- 29 Mission Control Centres (MCCs)
- 45 Local User Terminals (LEOLUTs) in the LEOSAR System
- 19 Local User Terminals (GEOLUTs) in the GEOSAR System





Evolution of Cospas-Sarsat: MEOSAR System





Cospas-Sarsat Tomorrow: MEOSAR

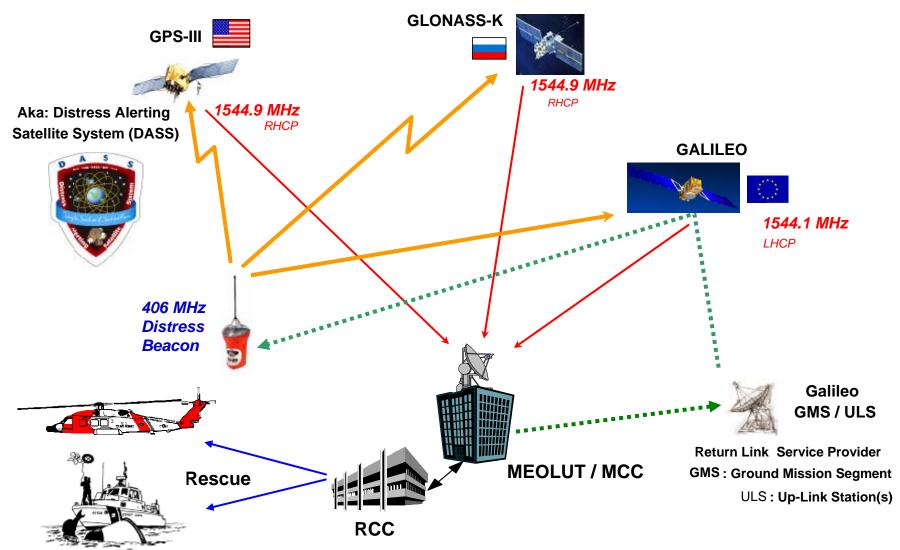
Russia (GLONASS), USA (GPS) and ESA/EC (Galileo) to include 406 MHz repeater instruments on future medium Earth altitude orbiting (MEO) satellite constellations

- Constellations will be fully compatible
- Coordinating with C/S on specifications and compatibility
- Operational alerts could be available in
 System from 2013 2015 time frame





MEOSAR System Concept





4 LEOSAR Footprints





1 MEOSAR and 4 LEOSAR Footprint





MEOSAR Benefits

MEOSAR benefits:

- continuous, global coverage
- multiple signal paths for more reliable reception
- beacons located quickly (in seconds)
- LEO is like slower, dial up Internet
- MEO is like high speed Internet, always connected
- more effective use of SAR resources
- better SAR service, more lives saved
- MEOSAR enhancements will improve system well into 21st century









Cospas-Sarsat Strategic Plan

5 Strategic Goals:

- 1. Continuous and effective System operation
- 2. A comprehensive management structure to support System evolution and ensure Program continuity
- 3. Worldwide support for the Program
- 4. Participants, users and customers use and operate the System to its full potential
- 5. A robust industrial base to support system operations



Cospas-Sarsat Strategic Plan

Some related objectives and actions...

- Coordinate with ICAO, IMO, and other appropriate bodies to identify SPOCs and ensure that proper arrangements and systems are in place to deliver and receive distress alerts
- Develop the Int'l Cospas-Sarsat Handbook for RCCs and Competent Authorities (*now available online for download*)
- Identify Administrations that would benefit from using the System and support their use of C-S alert data
- Encourage a wider use of the Int'l Beacon Registration Database (IBRD)
- Work with int'l agencies to conduct training seminars for non-Participants
- Consider opportunities to lower beacon costs...(to bring the technology into the hands of those who need it)



COSPAS-SARSAT Workshops

UN co-sponsored workshops on Satellites-aided Search and Rescue

1998; 1999 UN/Spain for Western African States; Maspalomas, Spain

2002 UN/India for Indian Ocean region; Bangalore, India

2004 UN/USA for Latin America and the Caribbean; Miami Beach, United States

2005 UN/Australia for the Oceania region; Canberra, Australia

2006 UN/South Africa; Cape Town, South Africa

2009 UN/USA for Latin America and the Caribbean, Miami Beach, United States

19-23 January 2009, Miami Beach, USA –

22 nations participated in training to promote an awareness of the COSPAS-SARSAT System and to establish a formal interface with user countries for better understanding and coordination of the system's operations.





Ship Security Alert System

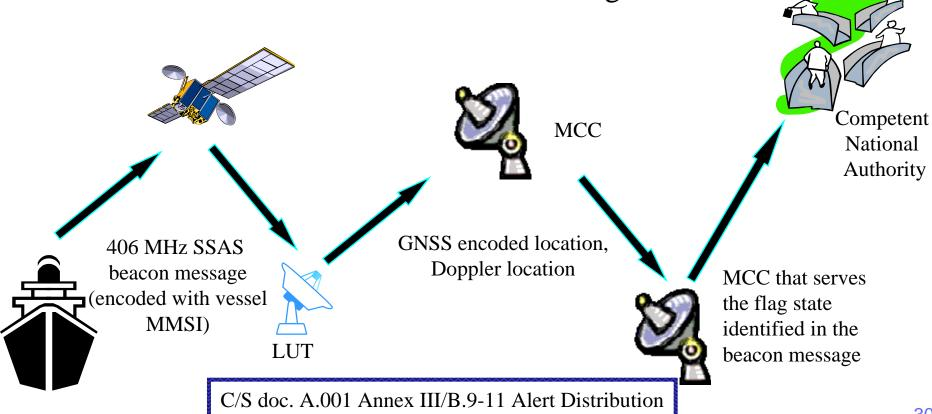
- Cospas-Sarsat has implemented a SSAS service based on 406 MHz transmitters as decided at CSC-31 (October 2003)
- Required minimal modifications to the System were implemented and tested by 1 July 2004
- Requirements for SSAS were outlined by IMO in SOLAS Chapter XI-2 "Special Measures to Enhance Maritime Security"





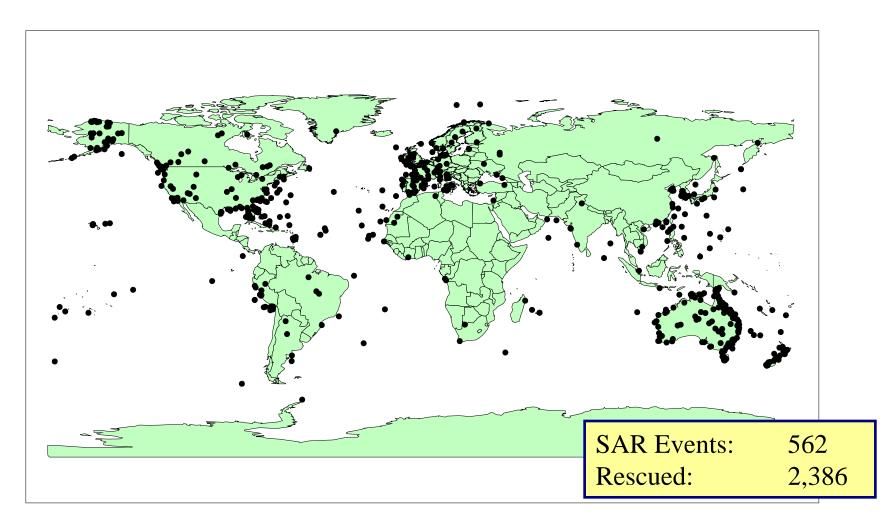
Alert Distribution Procedure

...the alert should be processed according to the same procedures that apply for 406 MHz distress alerts except that the resulting ship security alert message will be forwarded based only on the country code in the beacon message...





Cospas-Sarsat Overview 2007 - Alert Locations





SAR EVENTS and RESCUES

System Operations

From January to December 2007, the Cospas-Sarsat System provided assistance in rescuing 2,386 persons in 562 SAR events:

Aviation distress:
Maritime distress:
Land distress:
194 persons in 98 SAR events
2,048 persons in 369 SAR events
144 persons in 95 SAR events

The 406 MHz system was used in 340 of these events (1,927 persons rescued) and the 121.5 MHz system was used in the other 222 SAR events (459 persons rescued).

From September 1982 to December 2007, the Cospas-Sarsat System provided assistance in rescuing at least 24,798 persons in 6,766 SAR events.











For More Info...

Visit Our Website! www.cospas-sarsat.org

Email: mail@cospas-sarsat.int