

Galileo Terrestrial Reference Frame (GTRF) - Status update GRTF is provided under a contract with Spaceopal







Werner Enderle, Erik Schoenemann, Frank Zimmermann, Tim Springer on behalf of the GGSP Consortium ICG-17 Meeting, 15 – 20 October 2023, Madrid, Spain



ESA UNCLASSIFIED - For ESA Official Use Only

Introduction



As per EUROPEAN GNSS (GALILEO) OPEN SERVICE SERVICE DEFINITION DOCUMENT:

"The GTRF is a highly accurate realisation of the ITRS. At any time, the alignment between the GTRF and the latest physical realisation of the ITRF is such that the difference between the ITRF and the GTRF coordinates of the ITRF stations/markers used in the realisation of the GTRF is less than 3 cm (2σ) . "

Important note:

The current GTRF is based on ITRF/IGS 2020 models except for the Galileo Phase Centre Offsets where Galileo, in contrast to the International GNSS Service (IGS), which decided to adjust the Galileo Phase Centre Offsets (PCO) to compensate the ITRF scale difference, is using the calibrated PCOs published European GNSS Service Centre.



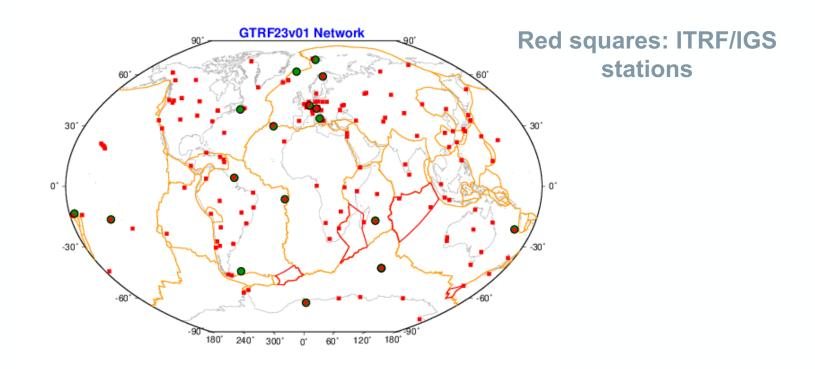
GTRF Generation - Latest realization: GTRF23v01



- The GTRF23v01 was obtained by accumulating (rigorously stacking) all the weekly GTRF combined solutions since 2006 (~650 weeks spanning 15 years)
- GTRF23v01 is aligned to ITRF2020 using the minimum constrains approach over a set of 90 IGS/ITRF sites
- The GTRF23v01 combination process makes use of:
 - 1. annual and semi-annual signals present in the station position time series were estimated during the stacking, and
 - 2. Post Deformation (PSD) parametric models were applied to the coordinates of IGS stations that are subject to major earthquakes before stacking the time series.

The GTRF Reference Frame Network





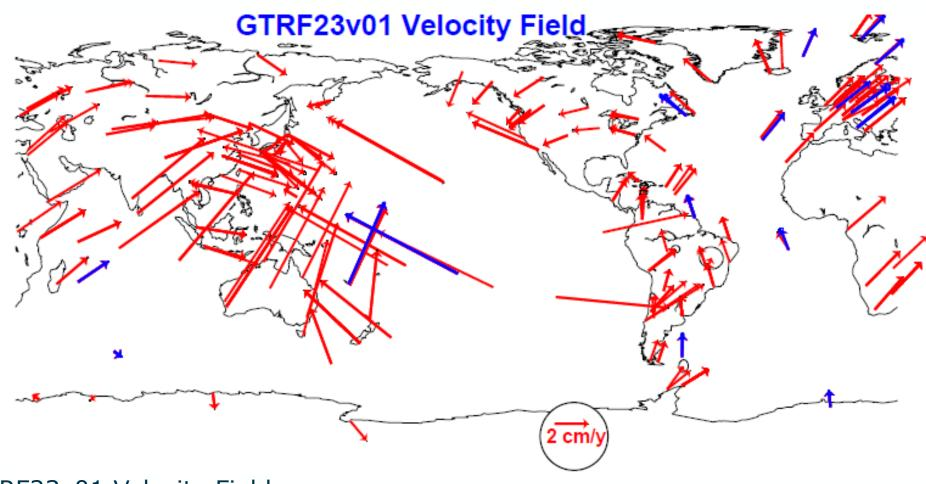
The latest GTRF23v01 is:

- aligned to ITRF2020, is applicable since 05 May 2023
- obtained by a rigorous stacking of 648 weekly GTRF combined solutions
- using minimum constraints approach over a set of 90 IGS/ITRF stations



The GTRF23v01 Velocity Field





GTRF23v01 Velocity Field.

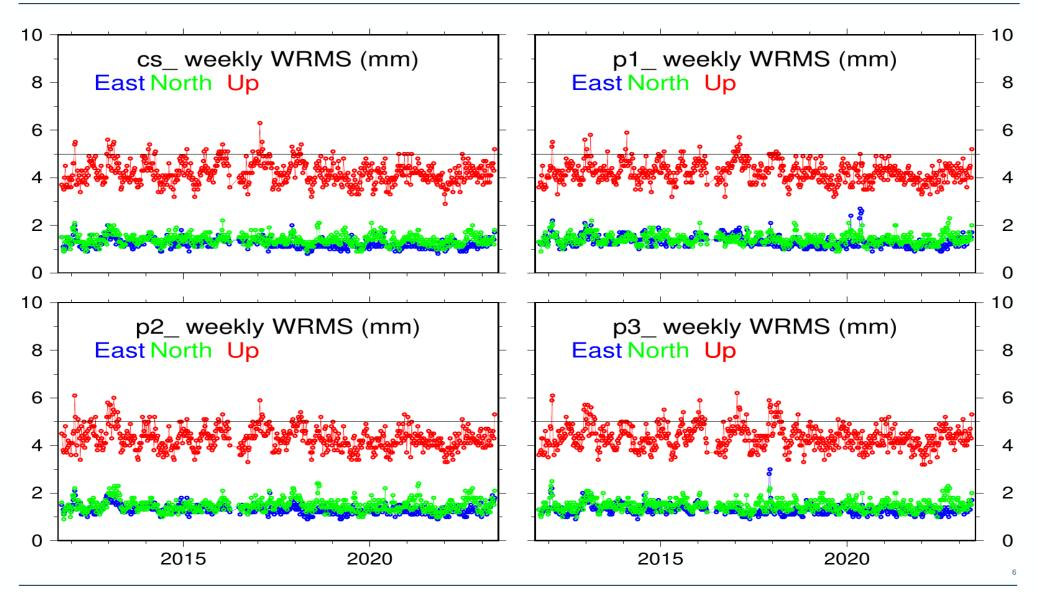
Red: IGS/ITRF site

Blue: GSS site



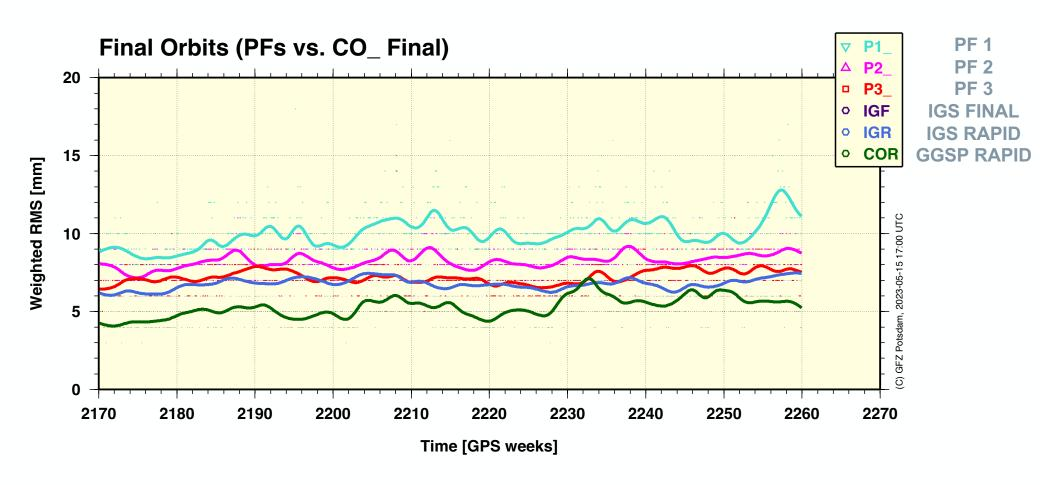
Weekly station coordinate WRMS for the PF's and the combined solution (CS)





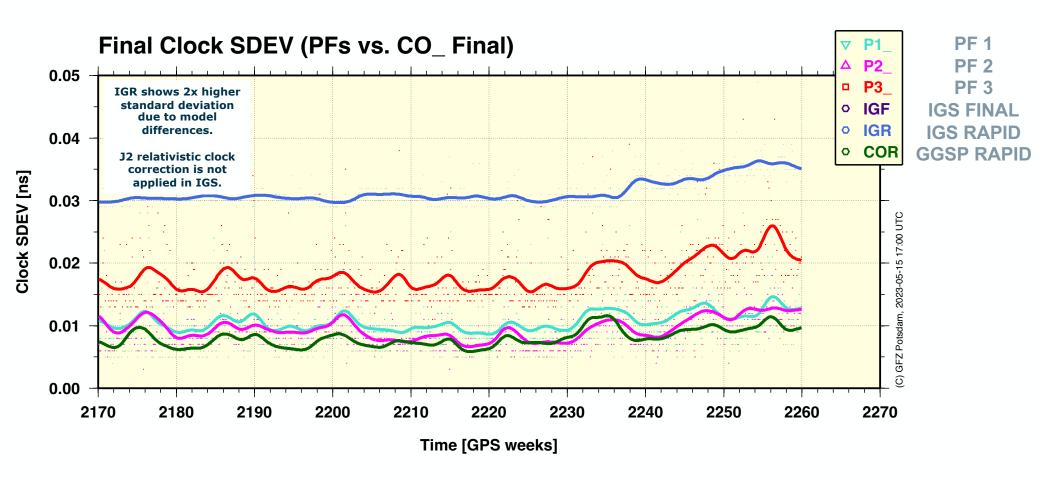
GGSP Orbit Combination





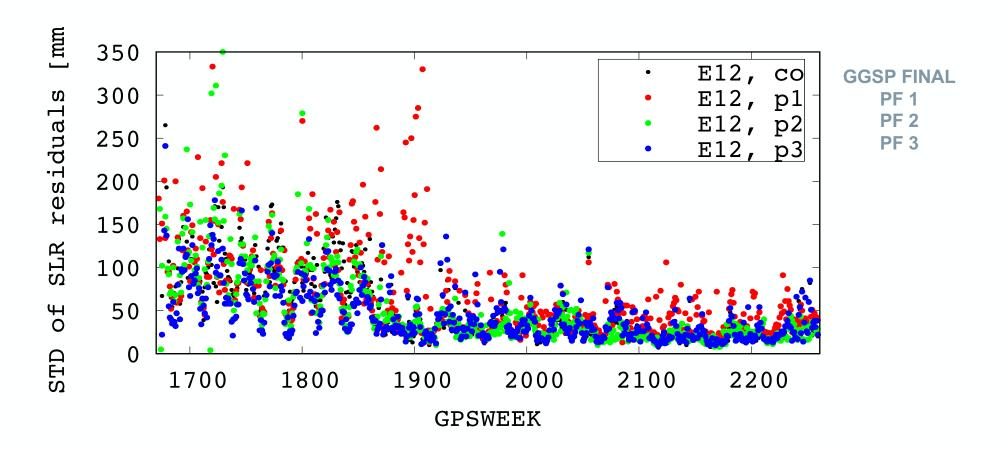
GGSP Clock Combination





GRSP Orbit accuracyStandard deviation SLR Residuals





Notice improvement thanks to improved modelling starting week 1873

GTRF Validation



A GTRF validation is carried out on a weekly basis.

Weekly GRSP solution are compared vs different Reference Frames.

Example for week 2260 in table below:

		#sites	North [mm] East [mm]	Up [mm]
IGS20	RMS / COMPONENT	82	2.04 2.10	5.48
IGS23P2260	RMS / COMPONENT	129	0.85 0.77	3.02
GTRF23V01	RMS / COMPONENT	179	2.27 1.91	5.48

IGS ITRF 2020 realisation
IGS Weekly Solution
GTRF23v01

Conclusions



- GTRF is a state of art realisation of the ITRS for Galileo
- GTRF23v01 is rigorously aligned to ITRF2020 over the 14 parameters
- GTRF is updated on a yearly basis taking into account linear and nonlinear station motions
- GTRF has the same high accuracy as the ITRF, but it is more frequently updated
- The current GTRF is based on ITRF/IGS 2020 models except for the Galileo Phase
 Centre Offsets where Galileo uses the calibrated PCOs provided on the European GNSS
 Service Centre

Thank you very much for your attention



ESA W. Enderle, E. Schönemann, F. Zimmermann, J-C. Berton, T. Springer, V. Mayer, B. Traiser

IGN Z. Altamimi, S. Branchu

BKG W. Söhne, H. Blechschmied, O. Roggenbuck

UNIBE R. Dach, L. Prange, P. Stebler

GFZ B. Männel, A. Brack, M. D'Acquisto,











