



# UN/AUSTRIA SYMPOSIUM: "SPACE APPLICATIONS FOR FOOD SYSTEMS"

Panel 1: Resilience

7 September 2021

# **Resilience:** some definitions



UNITED NATIONS Office for Outer Space Affairs



### **AT5 of the UN Food Systems Summit 2021**

defines resilience as "the ability ... to prevent, resist, absorb, adapt, respond and recover positively, efficiently and effectively when faced with a wide range of risks, while maintaining an acceptable level of functioning without compromising long-term prospects for sustainable development, peace and security, human rights and wellbeing for all".

WFP defines resilience as: "the capacity to ensure that shocks and stressors do not have long-lasting adverse development consequences". Capacities required for resilience include ability to absorb, adapt, and transform.

**IFAD** defines resilience as the extent to which social or ecological systems can (a) maintain functionality, (b) recover from losses, and (c) improve their integrity and functionality when subject to disturbance.

**FAO** defines resilience as "the ability to prevent disasters and crises as well as to anticipate, absorb, accommodate **or recover** from them in a timely, efficient and sustainable manner.

**UNDRR** defines resilience as the ability ... to resist, absorb, accommodate, adapt to, transform and recover from the effects of a hazard in a timely and efficient manner, including through the preservation and restoration of its essential basic structures and functions through risk management

**IPCC** defines resilience as the ability ... to anticipate, absorb, accommodate, or recover from the effects of a hazardous event in a timely and efficient manner, including through ensuring the preservation, restoration, or improvement of its essential basic structures and functions.

# Space-based information

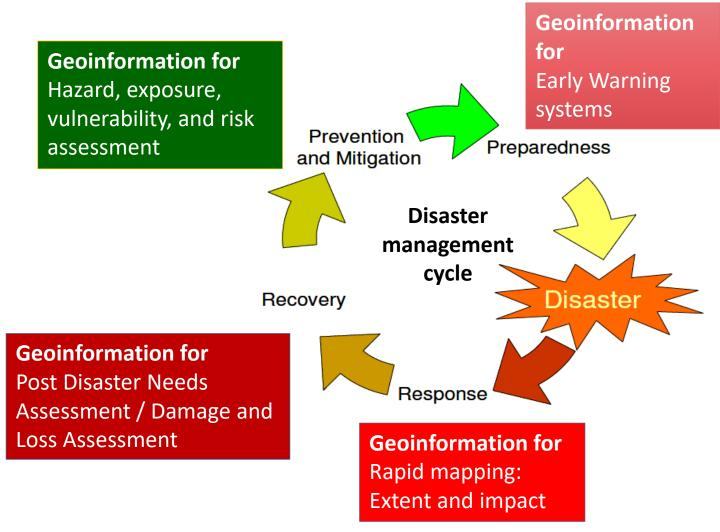


UNITED NATIONS Office for Outer Space Affairs



Satellite data is used to generate relevant information to be used to make more precise decisions.

- Before an event for improved agricultural yield.
- Just before and event to forecast potential impacts and implement measures to minimize impacts.
- During an event to map impacts.
- After the event for recovery efforts.



## Space technologies for food systems resilience

llite Mans 3D Sce

906



UNITED NATIONS Office for Outer Space Affairs SPACE4SDGS




## **Global Navigation Satellite** Systems (GNSS)









## Earth observation

### **Satellite** meteorology

**Satellite** communication



Infrared view: Image courtesy of NOAA of the US

Images courtesy of NASA of the US

## Some examples




UNITED NATIONS Office for Outer Space Affairs **SPACE4SDGS** 

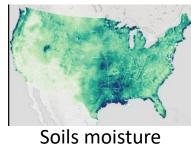


### Land use / Land cover

#### Precision agriculture



### Irrigated areas



Images courtesy of NASA of the US

#### Early warning/Early Action

### Drought monitoring



Forecast-based financing in case of droughts



#### **Response and Recovery**

### Index-based insurance for farmers using NDVI



#### Drought index insurance for Mexico

Protection for low-income cattle farmers





UNITED NATIONS Office for Outer Space Affairs SPACE4SDGS



## **Panel 1: Resilience**

Action Track 5 of the Food Systems Summit addresses food systems resilience, universal food access and climate-resilient development pathways to food systems transformation. The panel will showcase how space solutions contribute to ensure resilience of food systems and discuss how space applications could be further used.

Participatory methods and co-creation for the resilience of productive systems	José Madrigal / Lilian Juarez	CDMX, Mexico
From space to field: WFP innovations for zero hunger	Hila Cohen	World Food Programme
Boost agriculture by data driven decisions	Andreas Prankl	Farmdok, Austria
Discussion		