

GIS is the future of development



Reina Otsuka – Digital Innovation SpecialistBertrand Frot – Deputy CIO

13/12/2021



Local Analysis and Monitoring: Environment, Poverty, Disaster recovery, Reconstruction...

GIS and satellite imagery analysis have become a standard tool to complement local data

UNDP uses space data in the Human Development Report

Las Lomas of Per-

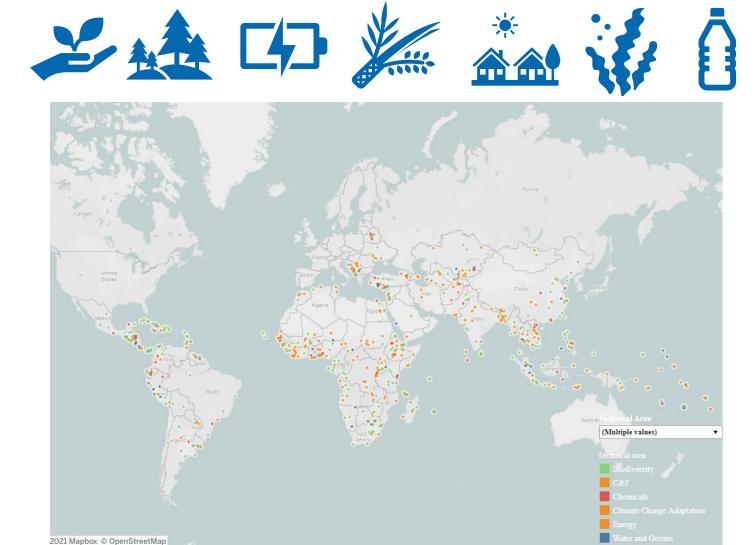
Fog Catcher

mas de Para





UNDP's Nature Climate Energy Portfolio



Active portfolio 5 Billion USD # of projects 754 # of countries 146 Source of funds 45 **Technical areas**



On a Digital Transformation Journey for Climate & Environment







DATA

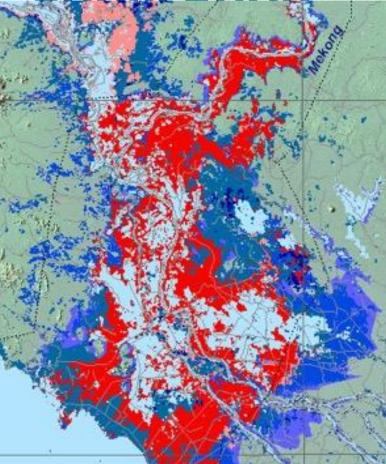
INNOVATION

INCLUSIVITY & SAFEGUARD

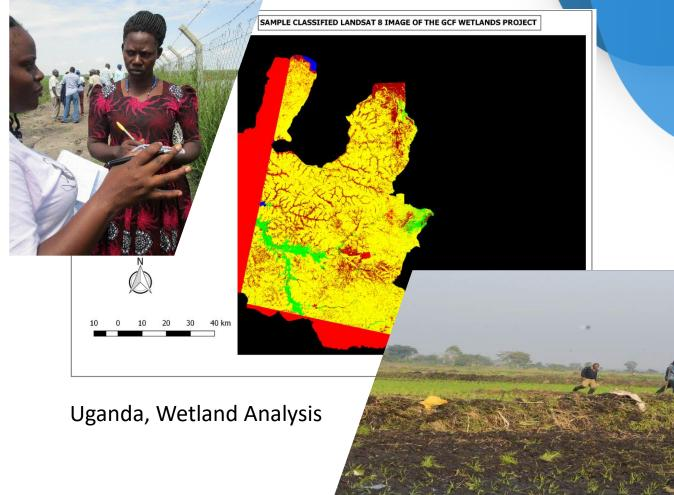
Toward 'a structural transformation, particularly for green, inclusive, and digital transitions' (UNDP Strategic Plan 2022-2025)



Trend 1 Capacity for sustainable



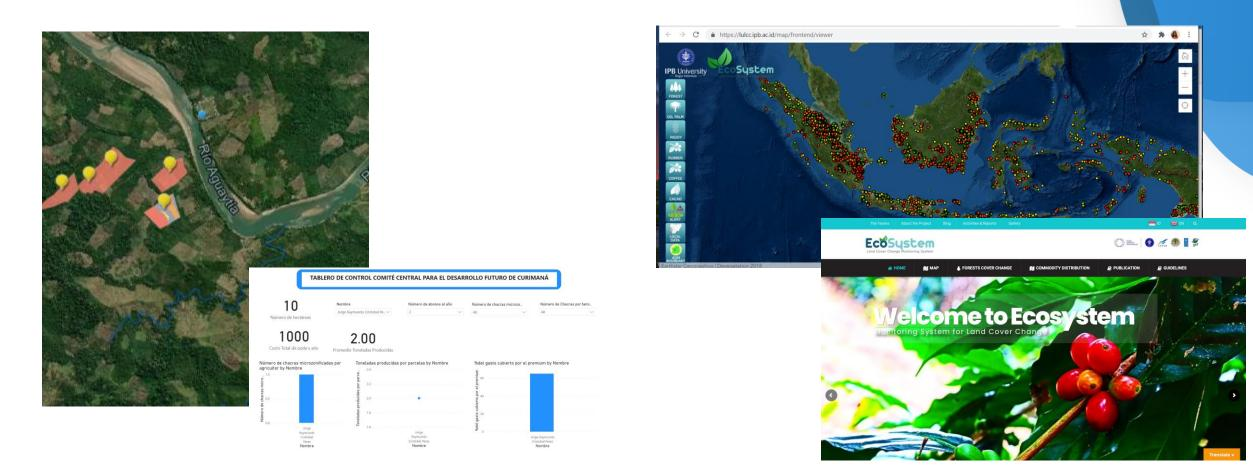
Vietnam, Climate Risk Assessment





6

Trend 2 It is a part of new 'value' creation



Peru, Sustainable Productive Landscape in the Peruvian Amazon

Indonesia, Satellite Monitoring: EcoSystem and INA-Alert

13/12/2021



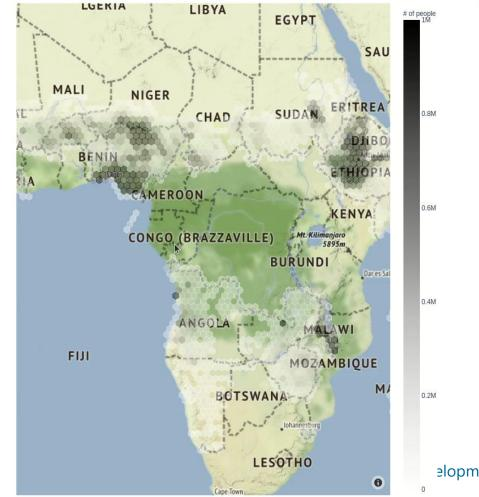
Trend 3 Integration with business process





Trend 4 From bespoke to scale





elopment | 8



Partnership is key to all of these!

- 1. Capacity building open data, open source, innovation ecosystem
- 2. Part of a 'value' chain value-based design, multidisciplinary
- 3. Seamless integration interoperability, cloud, tech integration
- 4. From bespoke to scale ML/AI, ground proofed research



A key to success | open data and partnerships







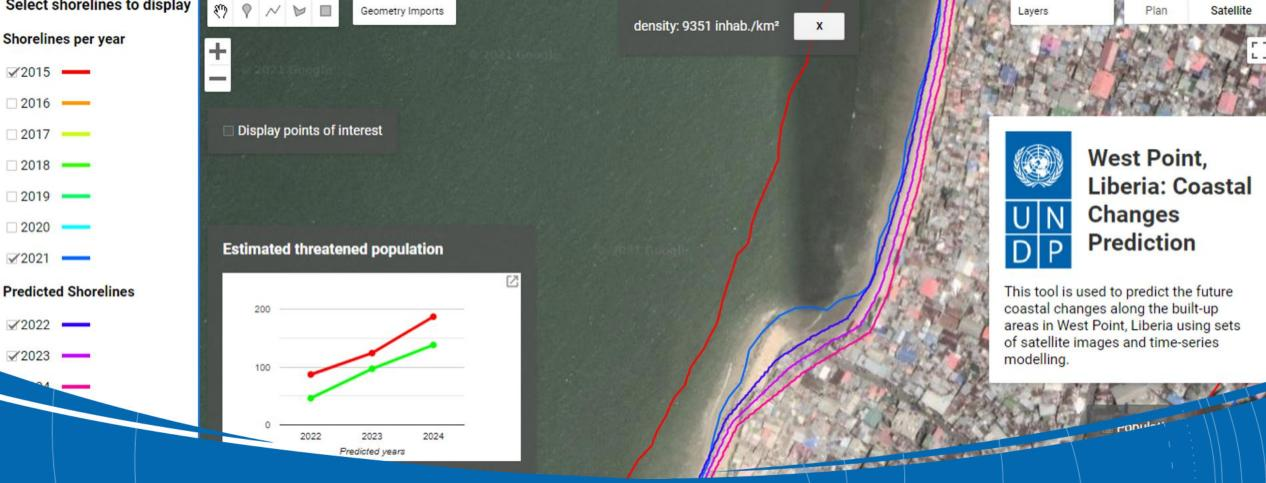












The next challenge: Data models to scale up analysis and scenarios

13/12/2021

Space Data Local data Algorithms/Models

Scalable Scenarios