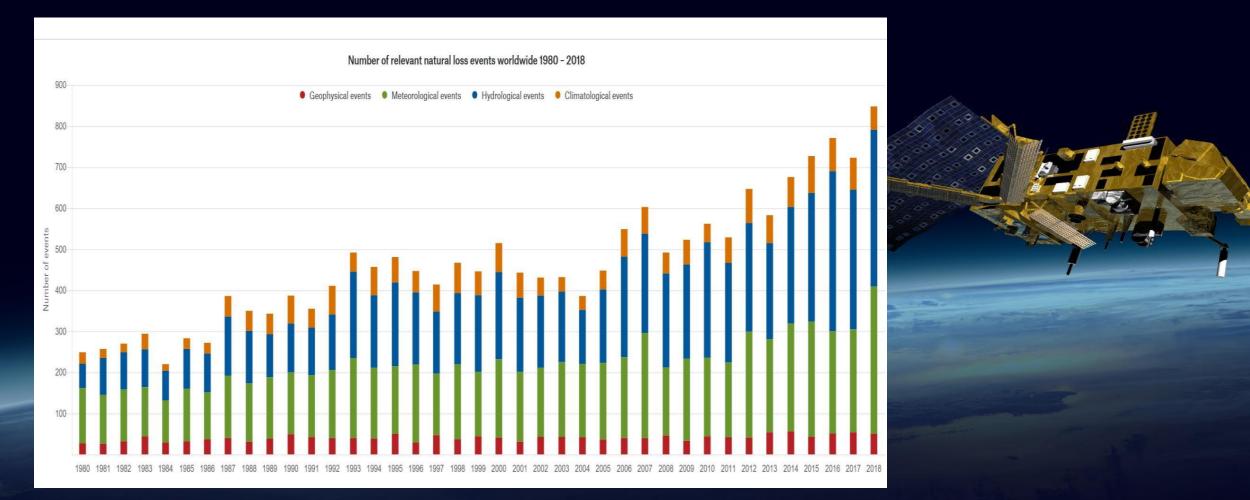


What do countries need from satellites?

Michael Staudinger, PR of Austria to WMO



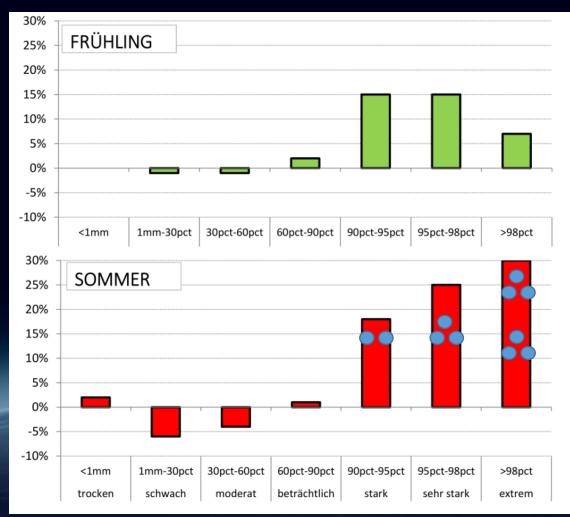










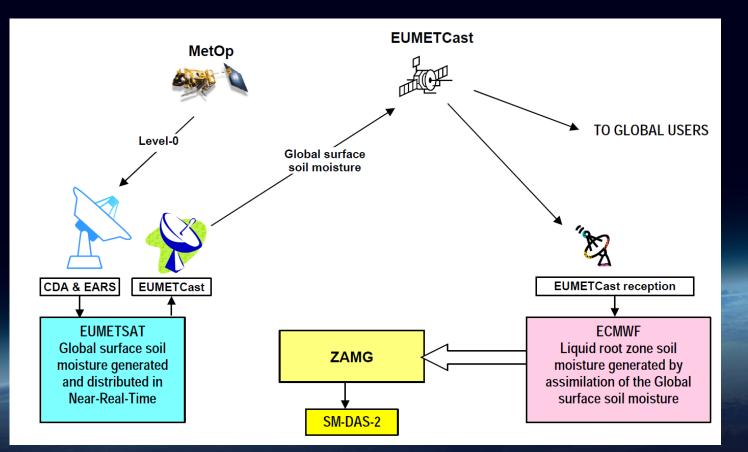








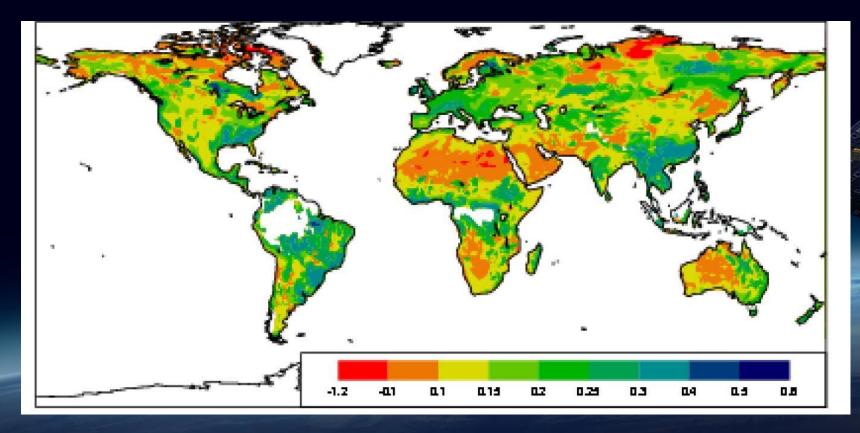






EUMETSAT SAF: Soil moisture production scheme





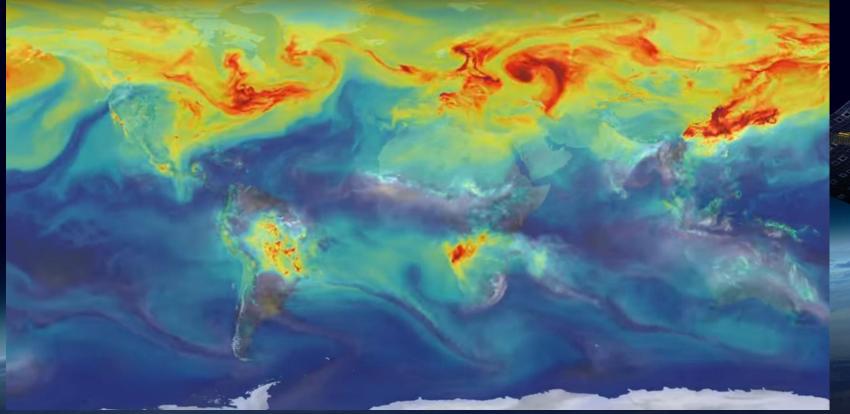
Input to IFS, Climate models

MetOp ASCAT Soil moisture for IFS, de Rosnay 2009



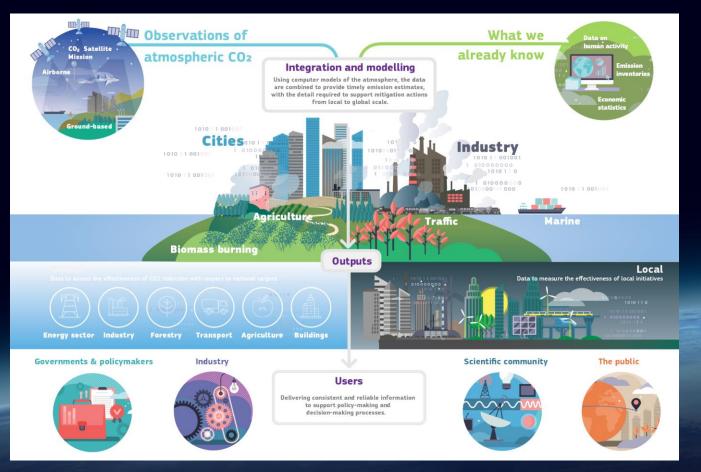
Global CO2

concentrations



NASA OCO2

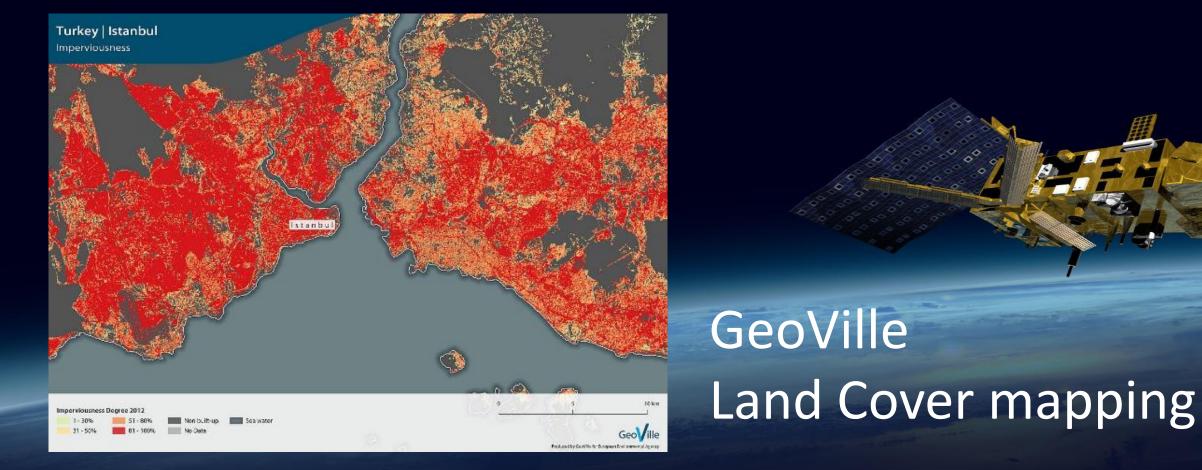




Global CO2 emissions

Copernicus Atmospheric Services: Monitoring and Verification Support Capacity (CAMS CO2MVS)






Corine Land Cover Mapping: GeoVille High Resolution Imperviousness



Support to services for forecasts. warnings. climate scenarios etc.

CryoLand 🛛 Snow / Ice 🖾 Glaciers 🖌 Tools 🗮 Legend 🚯 About 🚱 Help



Enveo Cryoland

Enveo Cry Portal: daily snow cover



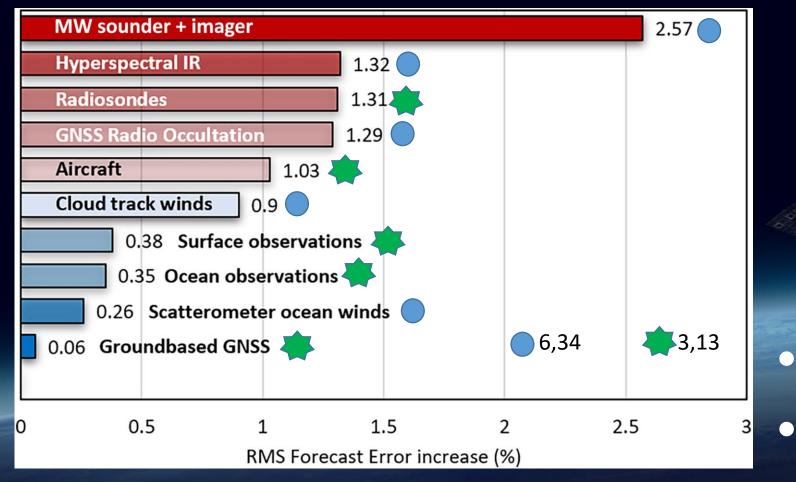
How about other systems?



Complementarity • Calibration



How about other systems?



Complementarity Calibration

R. Saunders RMetS March 2021, Vol 26, Nr. 2



Linking Obs systems – data policies – financing

WMO Unified Data Policy

- Increased exchange of observations by all Members
- Return of high-quality model output to all Members

Global Basic Observing Network

- Regulatory implementation of data policy
- Increased exchange of observations, facilitated by both Data Policy and SOFF

Systematic Observations Financing Facility

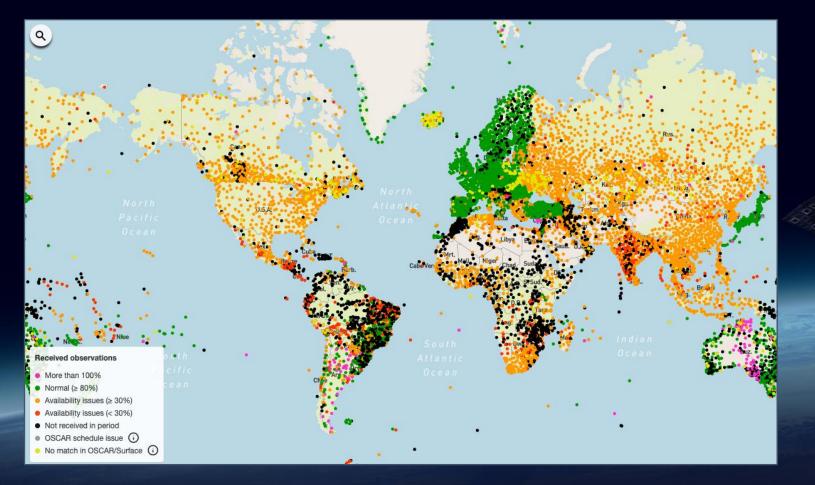
- Technical and financial support for **GBON** implementation where it is most needed
- Building on **GBON regulations**



METEOROLOGICAL ORGANIZATION

Weather · Climate · Water

Linking Obs systems – data policies – financing



Green: In time & correct

Surface pressure received by NWP Centers on Apr 27 2021 (WMO WIGOS)



WORLD METEOROLOGICAL ORGANIZATION

Weather · Climate · Water

SOFF initiators

ALLIANCE FOR HYDROMET DEVELOPMENT MEMBERS

ADAPTATION FUND AFRICAN DEVELOPMENT BANK ASIAN DEVELOPMENT BANK **CLIMATE INVESTMENT FUNDS** EUROPEAN BANK FOR RECONSTRUCTION AND DEVELOPMENT **GLOBAL ENVIRONMENT FACILITY GREEN CLIMATE FUND ISLAMIC DEVELOPMENT BANK** UNITED NATIONS DEVELOPMENT PROGRAMME UNITED NATIONS ENVIRONMENT PROGRAMME WORLD BANK WORLD FOOD PROGRAMME WORLD METEOROLOGICAL ORGANIZATION

Alliance for Hydromet Development





SOFF roadmap

Country Hydromet Diagnostics to assess country hydromet status

5

Year initia

Define national GBON gap

Develop plan to close the GBON gap

Investment

SOFF Targets



SIDS and LDCs supported to become GBON compliant and accessing improved weather and climate products



Million mobilized

Close the GBON gap Make GBON capital investments Strengthen GBON human and institutional capacity



Support sustained GBON compliance

Contribute to operation and maintenance costs via results-based finance

Enable access to improved weather and climate products

On-demand technical assistance and knowledge support



Summary: What do countries and Met services need?

- Sustainable access to Earth System data
- Sustainable financing of Obs systems
- Incentives for investments (PPE)[®]
- Well designed public good approach