

A SATELLITE MISSION TO TRANSFORM OUR UNDERSTANDING OF THE CONTRIBUTION OF AIR-SEA FLUXES TO WEATHER AND CLIMATE

Carol Anne Clayson (PI), Aneesh Subramanian (Deputy PI), Shannon Brown, Tony Lee, Justin Boland, Mark Bourassa, J. Thomas Farrar, Sarah Gille, Kelly Lombardo, Rhys Parfitt, Hyodae Seo



AMS Joint Session J10 11 January 2023



6

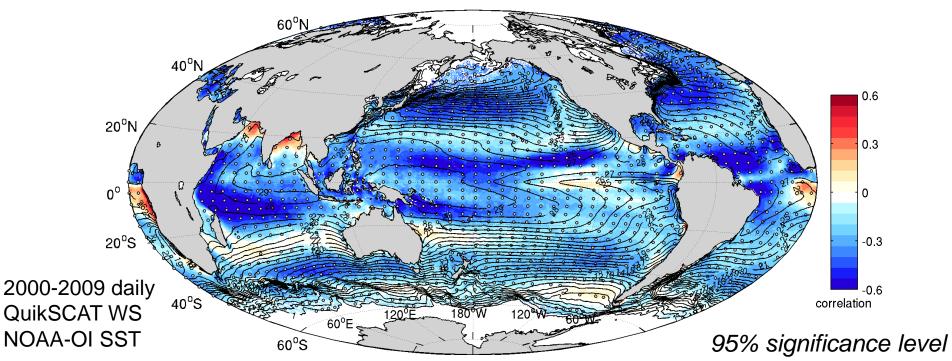
Iniversity of Colorado





Observed air-sea interaction

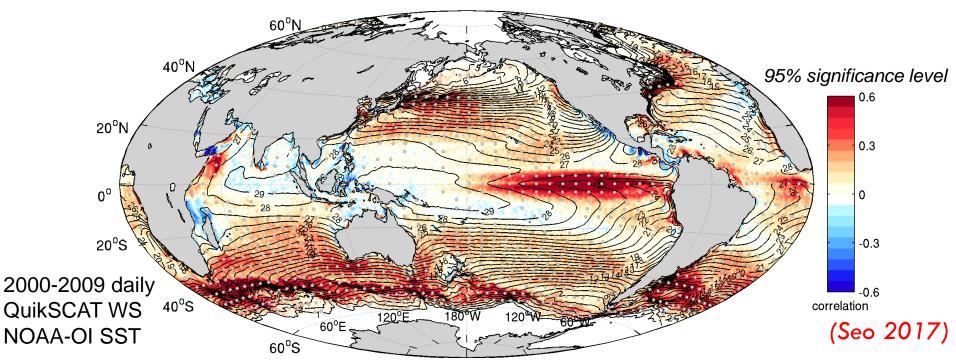
Correlation between unfiltered wind speed (WS) and SST



Negative correlation: Oceanic response to the atmosphere

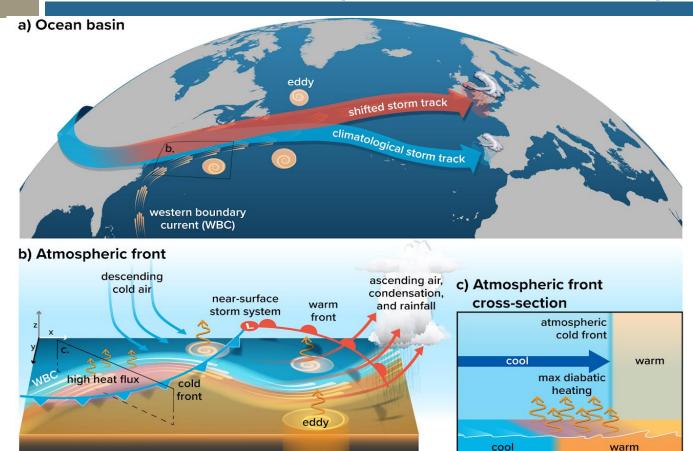
Eddy-mediated air-sea interaction

Correlation between high-pass filtered WS and SST



Oceanic forcing of the atmosphere on frontal and mesoscales

Ocean and atmospheric fronts and impact

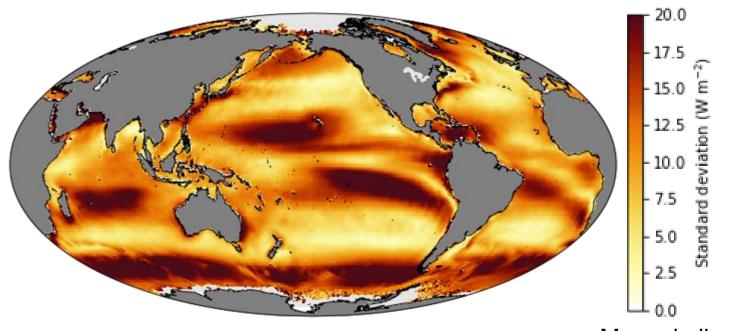


US CLIVAR Working Group on Mesoscale and Frontal-Scale Ocean-Atmosphere Interactions and Influence on Large-Scale Climate

Seo et al., 2022

Current flux products have large discrepancies

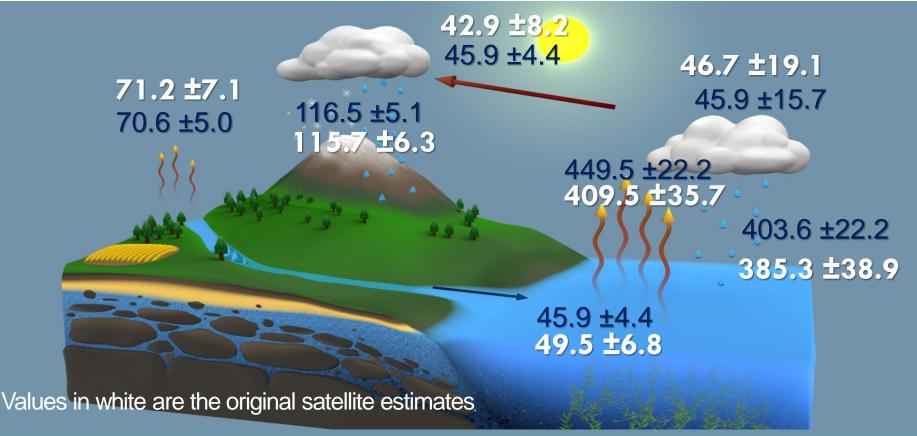
- Not designed for near surface air/humidity measurements
- Different instruments / resolutions
- Aliasing due to mixing measurements from different times



More similar

Very different

Global Mean Water Budget

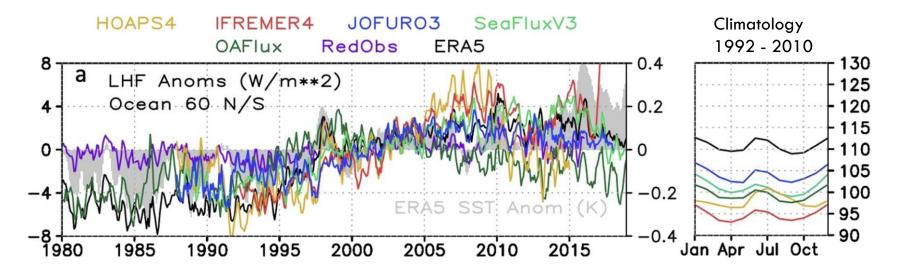


Global mean water fluxes (1,000 km³/yr)

Rodell et al. 2015

What is the global trend in ocean evaporation?

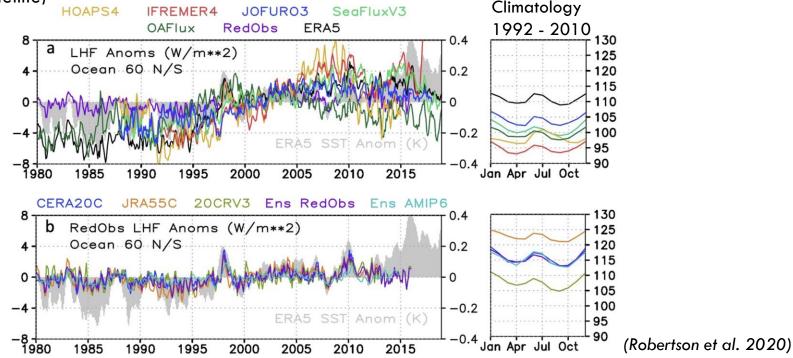
Globally different satellite products have varying ocean evaporation trends



(Robertson et al. 2020)

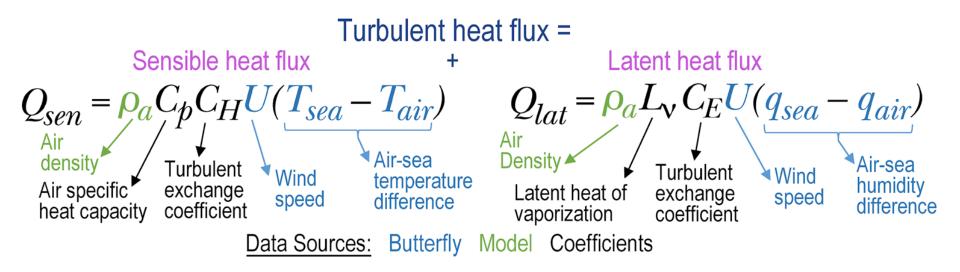
How does this differ from model estimates?

- Globally different satellite products have varying ocean evaporation trends
 - Models with no satellite data (RedObs) have quite similar trends to each other (but not necessarily to satellite)



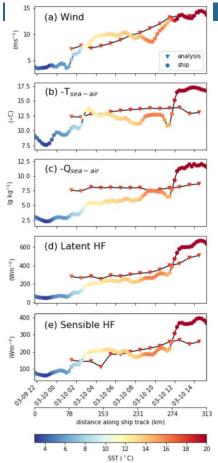
Turbulent heat flux calculations

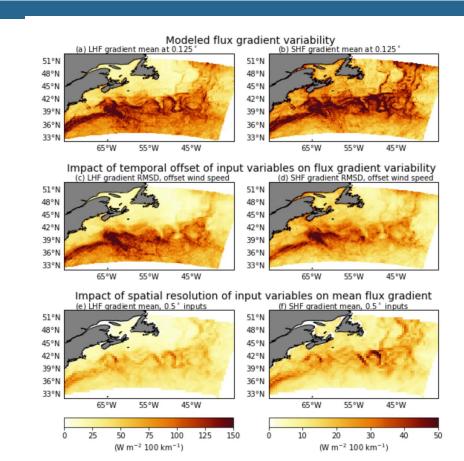
Estimate the air-sea turbulent heat fluxes:



The turbulent heat fluxes include sensible and latent heat fluxes. The latent heat flux is directly related to moisture flux through evaporation.

Satellite analysis across Gulf Stream

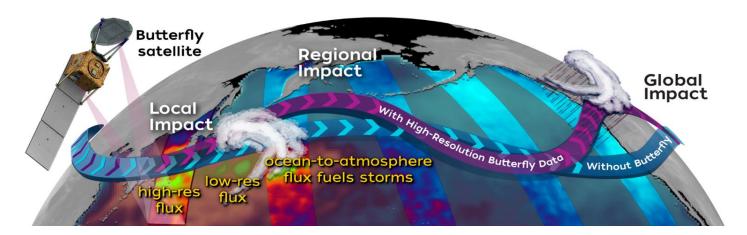




Gentemann, Clayson et al., 2020



revealing the oceans' impact on weather & climate





Principal Investigator: Dr. Carol Anne Clayson
Deputy Principal Investigator: Dr. Aneesh Subramanian
Project Scientist: Dr. Tony Lee
Deputy Project Scientist: Dr. Shannon Brown

Science Team:

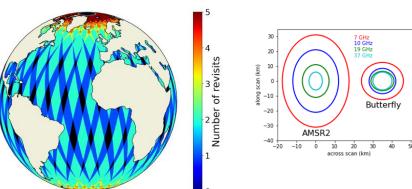
Mark Bourassa, Hyodae Seo, Kelly Lombardo, Sarah Gille, Tom Farrar, Rhys Parfitt

Mission info (EVM3)

2021	2022		2023		2024		2025	20	2026		2028
Butterfly Pha	ses Ph A (8mo)	Ph I	B (9mo)		Ph C (18mo)		Ph D (14mo)		Ph	E (24mo)	F
Major Review	∕s △KDP-A	⊿KDP-B SRR/MDR	K PDR 6/2023	DP-C	CDR △1/2024	⊿SI	AKDP-D	P. 🔸	∧KDP-E Launch 3/2026		∆KDP-F
Funded Schedule Reserve = 22 weeks			0/2020		112021			_	0/2020		

Mission Characteristics

2-DAY COVERAGE



Butterfly's single instrument combines:

Passive microwave channels: 7, 11, 19, 24, 37 GHz

Measures sea surface temperature & wind speed Near-surface sounding channels: 109-117, 150-175 GHz

Measures near-surface air temperature & humidity Two spinning reflectors: Achieves 20 km spatial resolution Digital backend: Improves accuracy and provides RFI-robust data

Key Spacecraft Characteristics

Butterfly leverages Ball's high-heritage spacecraft product line (GPIM, STPSat-3) and experience accommodating rotating reflectors (QuikSCAT & WSF-M).

- Single-string architecture with functional redundancy in safe mode using backup ADCS components
- Solar electric propulsion for orbit transfer and maintenance
- Zero net momentum ADCS

Alternative Access to Space

- SpaceX Falcon 9 dedicated rideshare to 500-600 km altitude
- JPL procurement compliant with NASA insight and approval policies

Operational Orbit

- > 80° inclination
- 425 ±25 km altitude

Low-frequency antenna (sea surface temp, wind)

High-frequency

antenna

(air temp,

humidity)

Butterfly Science: Local to Regional

Addressing <u>**Decadal Survey Question W-3</u>** "How do spatial variations in surface characteristics modify transfer between domains and thereby influence weather and air quality?"</u>

Science Objective 1: Determine the degree to which sub 25-km resolution turbulent heat and moisture fluxes influence midlatitude storm evolution and long-term weather.

Butterfly Science: Local to Global

Addressing <u>Decadal Survey Question C-4</u> "How will the Earth system respond to changes in air-sea interactions?"

Science Objective 2: Balance the global ocean turbulent heat and moisture flux contributions to the energy and water cycles to within 5%.

Why now?


Prediction systems are moving towards high-resolution coupled oceanatmosphere models.

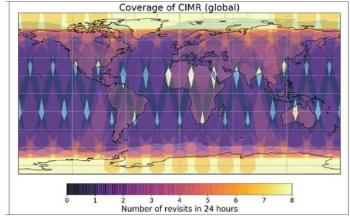
We don't have high-resolution air-sea heat and moisture flux measurements needed to evaluate and improve these models.

Butterfly <u>fills a major gap in our knowledge</u> of how small-scale air-sea exchange of heat and moisture affect large-scale weather and climate, potentially improving forecast accuracy from days to a season by providing global measurements of the air-sea turbulent heat and moisture fluxes.

Synergies with other community efforts

- CIMR (Copernicus Imaging Microwave Radiometer, conically scanning)
 - SST at 15 km (55 km salinity, 5 km sea ice concentration). Currently Phase B2, with view to launch in 2027. 10 years (2 systems)
 - Butterfly could fly in similar orbit
 Gain larger swath, could drop our
 other retrieval resolution to 10 km





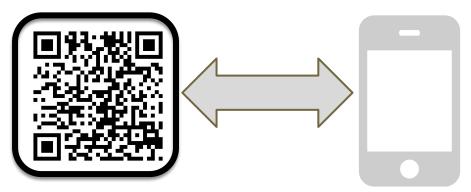
Synergies with other community efforts

- ESA Harmony, selected 10th Earth Explorer mission
 - Multibeam thermal-infrared instrument, receive-only SAR, 2 satellites
 - Will provide cloud movements, SST, winds, waves, and currents
- NASA ODYSEA mission concept
- □ NASA PBL, currently in incubation
 - Science team meetings etc. to be more broadly open to develop larger boundary layer community

Current and planned Butterfly activities

Synthetic data for "early adopters"

- Hackathon & making code available on github
- Simulator
- Webinars
- Need a few early career science team members



Take a picture to go to the Butterfly project page



Butterfly would be the first satellite mission to **simultaneously** measure sea surface temperature, wind, & near-surface air temperature & humidity in order to estimate air-sea turbulent heat and moisture fluxes at a spatial resolution and accuracy sufficient to resolve the impact of small-scale ocean features on large-scale weather and climate.