



BDS-3 globally broadcast ionospheric time delay correction model(BDGIM) for single-frequency users

13th Meeting of the International Committee on Global Navigation Satellite Systems

Insititute of Geodesy and Geophysics, Chinese Academy of Science

Yunbin Yuan

2018-11-06



A new ionospheric model for BDS3(BDGIM)







Background







lonosphere is one of the most important error sources for single-frequency GNSS user. Broadcast ionospheric model is considered as the most convenience and effective approach for ionospheric delay correction of single-frequency users.

- Different broadcast ionospheric models have been adopted by GPS and Galileo
- It is very necessary for BDS3 to develop the global broadcast ionospheric model.











Requirements : a few broadcast parameters and efficient

BDS3: 75%(performance)

Mathematical model Observation data

Estimation method

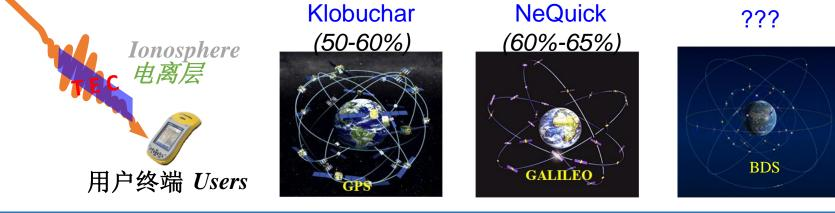


Problems have to be faced

(1) better performance VS. a few broadcast parameters

(2) Global service VS. most of monitoring stations distributed

in China





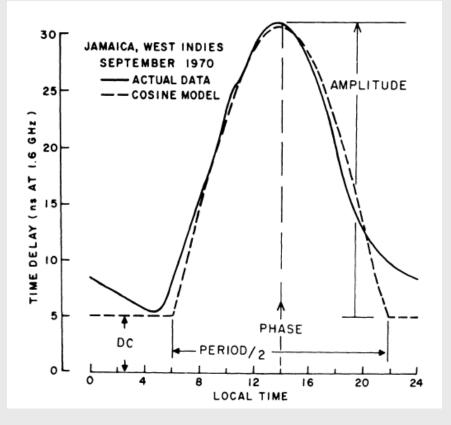


Improved and refined Klobuchar (GPS) model

- Basic structure of Klobuchar
- Method for improving and refining Klobuchar model
- Improving and refining Klobuchar model based on real GPS data



Improved and refined Klobuchar (GPS) model/Basic structure of Klobuchar



$$I_{z} = \begin{cases} 5E - 9 + A_{2} \cos \frac{2\pi(t - 50400)}{A_{4}} & A_{4}/4 > |t - 50400| \\ 5E - 9 & A_{4}/4 \le |t - 50400| \end{cases}$$

Existing problems:

1. The broadcast parameters are not re-estimated based on the real GPS ionospheric data.

2. The structure is simple relative to the variation of global ionosphere.

Daily variation of ionospheric TEC based on Klobuchar

(Klobuchar, 1987)

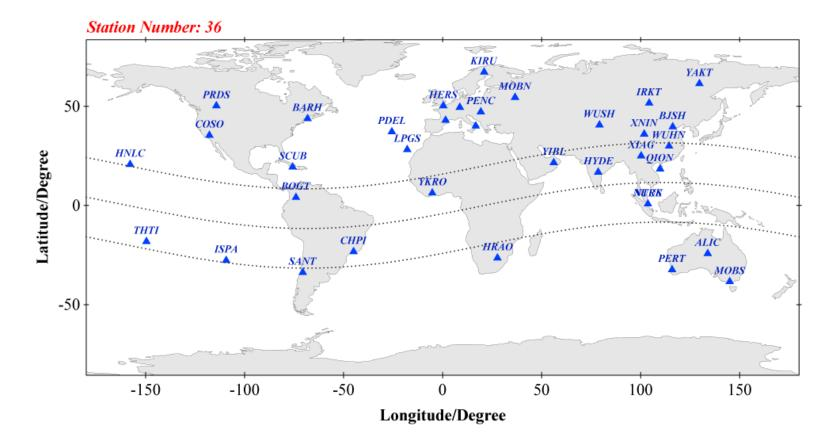


Improved and refined Klobuchar (GPS) model/ Method for improving and refining model structure of Klobuchar

	8Klob	9-14Klob		
Equation	$I_{z} = \begin{cases} 5E - 9 + A_{2} \cos \frac{2\pi(t - 50400)}{A_{4}} & A_{4}/4 > t - 50400 \\ 5E - 9 & A_{4}/4 \le t - 50400 \end{cases}$	$I_{z} = \begin{cases} A - B\phi_{m} + A_{2}\cos\frac{2\pi(t - A_{3})}{A_{4}} & A_{4}/4 > t - A_{3} \\ A - B\phi_{m} & A_{4}/4 \le t - A_{3} \end{cases}$		
No. of		9 (alpha, beta, A)		
Parameters	8 (alpha, beta)	10 (alpha, beta, A and B)		
		14 (alpha, beta, gama, A and B)		
Estimation strategy	Taylor series expansion + LSQ			
Initial values	8Klob 9Klob, 10Klob, 14Klob			
Terminative condition	<1.0E-4 times>5			



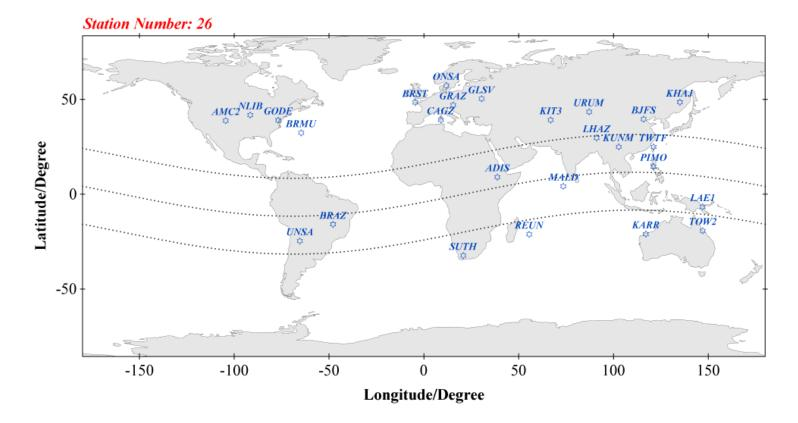
Improved and refined Klobuchar (GPS) model/ Improving and refining Klobuchar model based on real GPS data



Distribution of stations used for estimating the parameters of improved and refined Klobuchar mode



Improved and refined Klobuchar (GPS) model/ Improving and refining Klobuchar model based on real GPS data



Distribution of stations used for validating the performance of improved and refined Klobuchar model



Improved and refined Klobuchar (GPS) model/ Improving and refining Klobuchar model based on real GPS data

Yearly statistical result for different Klobuchar models

Year	Statics	GPS8Klob	RefKlob	IGG8Klob	9Klob	10Klob	14Klob
2002	Per(100%)	65.4	64.0	70.9	68.2	67.2	67.2
	RMS(TECu)	15.1	13.1	11.7	10.8	11.0	11.0
2006	Per(100%)	52.9	58.2	60.0	69.2	69.3	69.3
	RMS(TECu)	5.4	4.3	4.1	4.1	4.1	4.1

The improved and refined Klobuchar based on global real data is also difficult to meet the demand(75%) of BDS in term of the ionospheric delay correction for single-frequency users.





A new ionospheric time delay model for BDS3 (BDGIM)

- Mathematical model of BDGIM
- Estimation of BDGIM broadcast parameters
- Performance validation of BDGIM
- Performance of BDGIM validated by SPP



Aims: Solve the contradiction between the high precise description of global ionospheric TEC and limited number of broadcast parameters.

Result shows that: Spherical harmonic (SH) function has been proved as one of most precise approach of representing the variation of global TEC.

$$VTEC(\phi,\lambda) = \sum_{n=0}^{n_{d \max}} \sum_{m=0}^{n} \tilde{P}_{nm}(\sin\varphi) \cdot \left(\tilde{A}_{nm}\cos(m\lambda) + \tilde{B}_{nm}\sin(m\lambda)\right)$$

Existing problem: Too many broadcast, $15 \times 15 \rightarrow 256$

Two approaches may be applied to reduce the number of broadcast parameters:

- Reduce the order and degree of SH
- Some coefficients are updated not by the way of broadcast

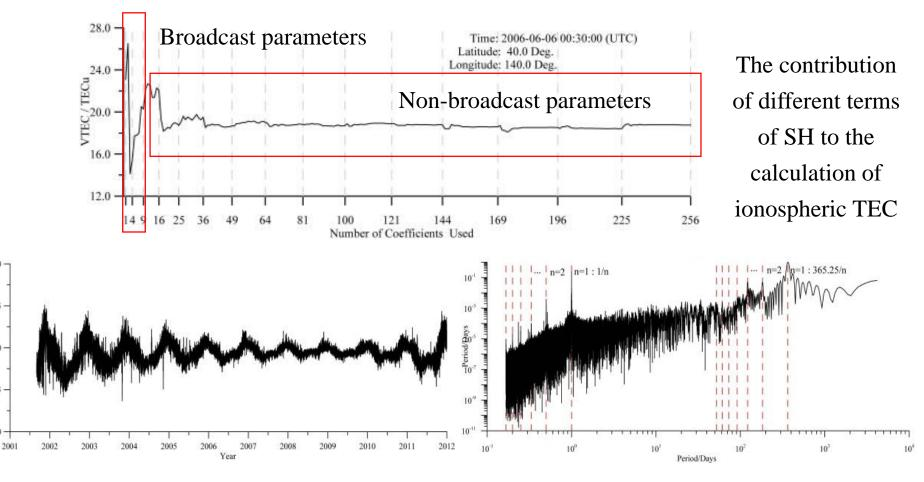


Approach 1: Predict some coefficients of SH

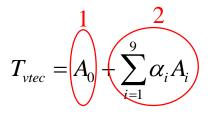
10

-5

SH Coefficient/TECu

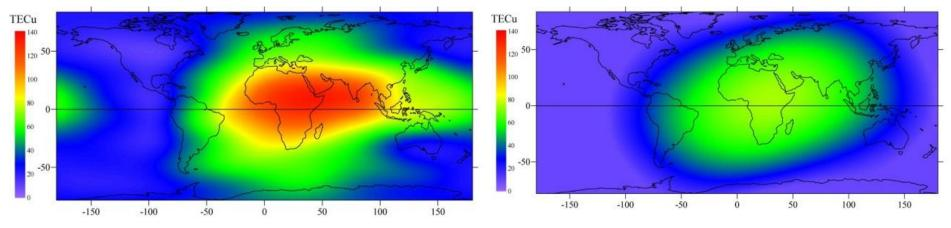






1: Terms calculated base on coefficients predicted at the local receivers;

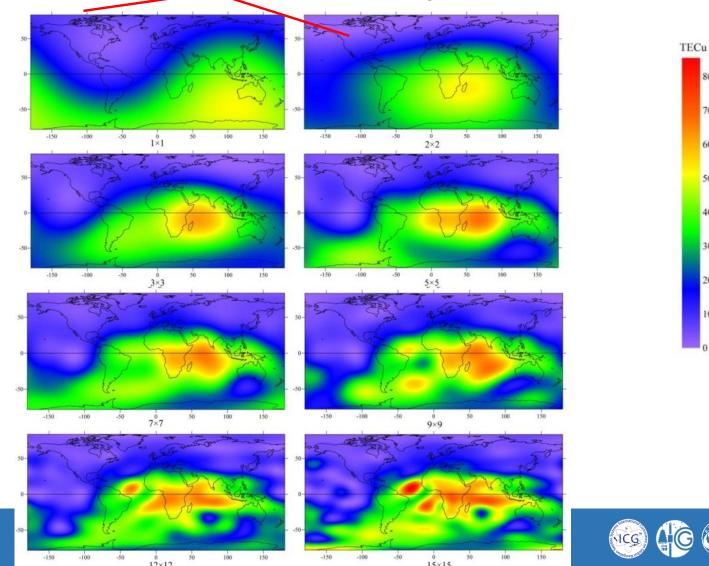
2: Terms calculated based on coefficients broadcast by BDS navigation.



BDGIM(Number of broadcast parameters: 9) Klobuchar(Number of broadcast parameters: 8) Comparison of ionospheric TEC map produced by BDGIM and Klobuchar on the 80th day of 2002 respectively

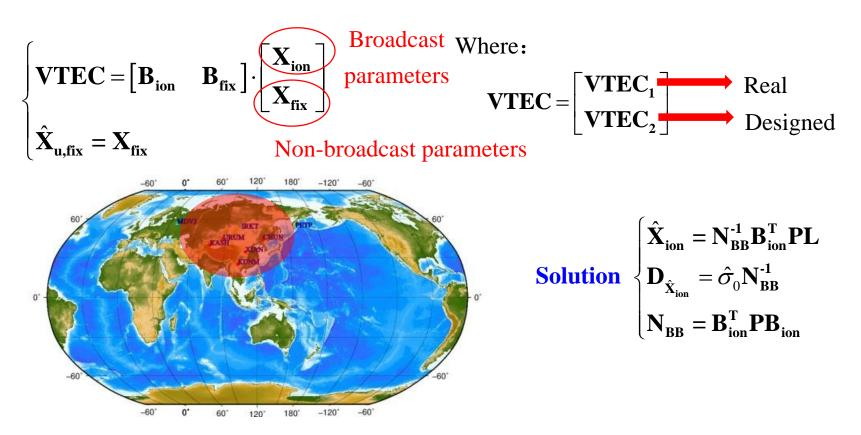


Approach 2: directly reduce the order and degree Impossible



A new ionospheric time delay model for BDS3 (BDGIM)/

Estimation of BDGIM broadcast parameters



Most of the stations are only located in China and a few of them in other area

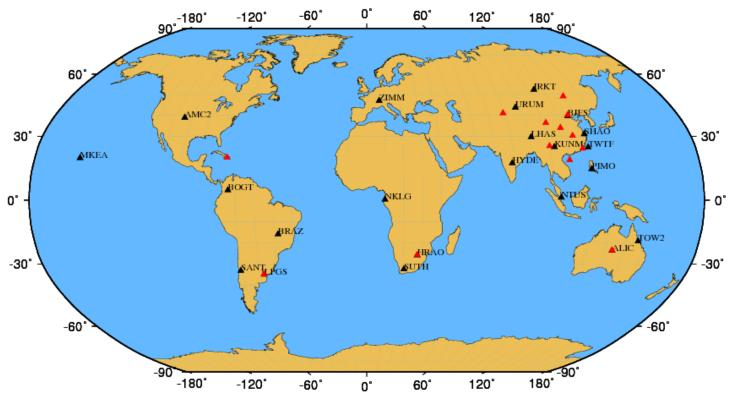


A new ionospheric time delay model for BDS3 (BDGIM)/ Performance validation of BDGIM validated by GPS-TEC

Date: 2001-2010, 2012(1-80)

Monitor station(\blacktriangle): 9(China)+4(other area)

Validation station(\blacktriangle): 19(global distribution)

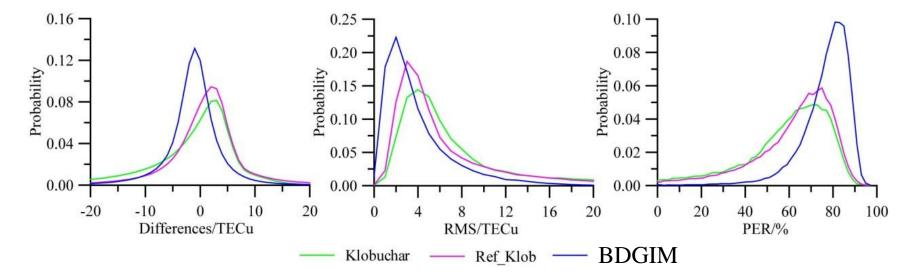




A new ionospheric time delay model for BDS3 (BDGIM)/ Performance validation of BDGIM validated by GPS-TEC

- Compared with the ionospheric TEC from real GPS data
- Validated by the SPP (one epoch and single frequency)
- GPS and CODE Klobuchar models are introduced for comparison

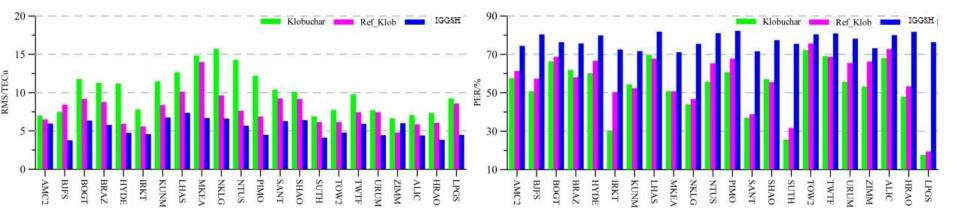
Distribution of accuracy indices for different broadcast ionospheric models w.r.t. the ionospheric TEC from real GPS data





A new ionospheric time delay model for BDS3 (BDGIM)/ Performance validation of BDGIM validated by GPS-TEC

RMS(left) and correction percent(right) of different ionospheric model averaged from 2001-2012 over each station



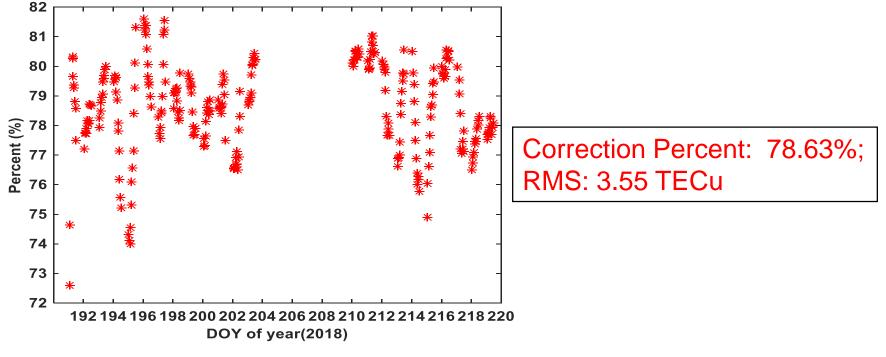
Models	Over the area	of China	Other area in global		
	RMS/TECu	Percent	RMS/TECu	Percent	
BDGIM	5.3	79.6%	6.4	74.2%	
Klob	9.5	61.5%	10.1	58.3%	
Ref_Klob	8.0	63.8%	8.3	61.6%	



A new ionospheric time delay model for BDS3 (BDGIM)/ Performance of BDGIM validated by BDS-TEC

Monitor station: 25(China)+0(other area)

Date: 2018, 192 to 204 and 211 to 220



Correction percent and RMS of BDGIM over China



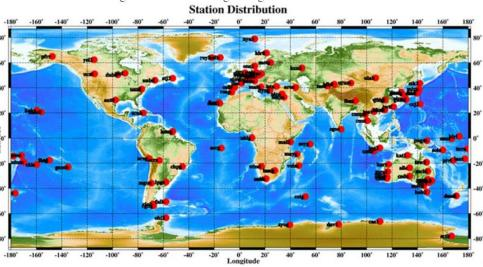
A new ionospheric time delay model for BDS3 (BDGIM)/ Performance of BDGIM validated by BDS-TEC

Validation station:

140 (global distribution)

Date: 2017, 002 to 032 and 240 to 272

			H			
Models	Comparison again Bias/TECu	st GPS-TEC RMS/TECu		¥.		
BDGIM	-0.24	3.56	-80°	-120' -100' -80' -60' -40'	-20' 0' 20' 40' 60'	80' 100' 120' 140' 160
Klob	-1.53	5.49			Longitude	
Gal Nequick	1.68	4.66	Models	-	rison against RMS/TECu	IGS GIM Perce
			BDGIM	4.00	3.58	77.2%
			Klob	1.79	5.71	71.3%
			Gal Nequick	-1.57	4.44	72.6%

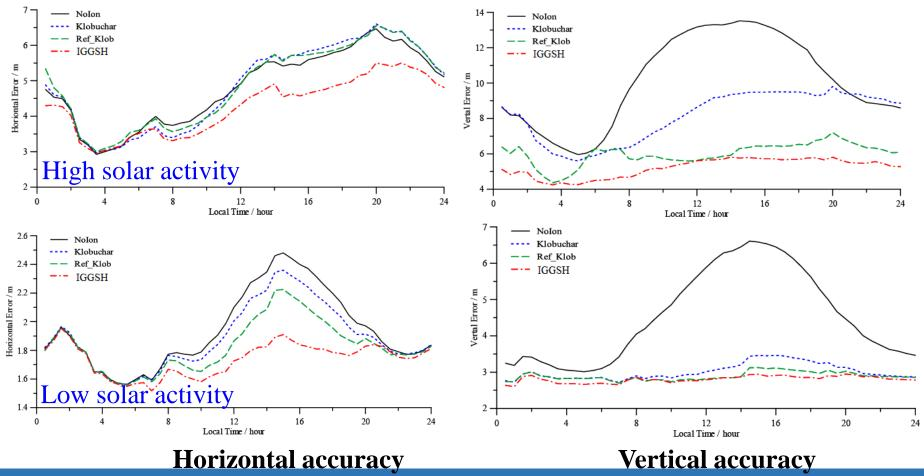




Percent

A new ionospheric time delay model for BDS3 (BDGIM)/ Performance of BDGIM validated by SPP

Horizontal and vertical accuracy of SPP based on different ionospheric model





A new ionospheric time delay model for BDS3 (BDGIM)/

Comparison between BDGIM and Klobuchar

Model Items		BDGIM	Klob	Ref_Klob			
7	Math.	Ι	Day	Improved SH	Cos function		
Method	Iviatii.	N	Nigh		Constant(5ns)		
nod	Estimation of Para.		of Para.	LSQ	experience LSQ		
Ch	No. of Brd. Para.		Para.	9	8	8	
aract	Period of update		pdate	2 hours	7 days	One days	
Characteristics	No. of Stations		tions	9(China)+4(other area)	5-7 (global)	~ 200	
	Percent (GPS-TEC)LocalImprovement of accuracy for SPPHorizontal accuracy		Local	79.6%	58.3%	61 50/	
Р			Global	77.5%	59.3%	61.5%	
erforma				60.1%	49.7%	52.8%	
ance	Horizontal accuracy		ccuracy	significant	No significant		
	Vertical accuracy		curacy	Vey significant	significant		





Conclusions





- A broadcast ionospheric model with high precision is needed by BDS and the existing methods and approaches (e.g. Klobuchar) cannot meet the corresponding demand.
- A new broadcast ionospheric model, named as BDGIM, has been developed for about 10 years by our group based on the spherical harmonic function and it is especial for BDS3, as well as GPS/Galileo.
- BDGIM can be updated with the real GNSS data and only 9 parameters need to be broadcast via the BDS navigation.
- The yearly average correction percent is greater than 75% for BDGIM and it is munch better than improved and refined Klobuchar.
- The contribution of BDGIM to the improvement of SPP is reflected both on the horizontal and vertical accuracy, while that of Klobuchar model is only on the horizontal accuracy.



THANK YOU!

13th Meeting of the International Committee on Global Navigation Satellite Systems

