Improving GNSS for Future Natural Disaster Reduction:

Earthquakes & Tsunamis

Kenneth W. Hudnut U. S. Geological Survey



ICG-3

December 9, 2008 Pasadena, California

Muloh, Sumatra

GPS site & photo by J. Galetzka



San Francisco - 5:12 AM on April 18, 1906...

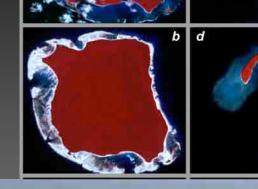


Photos courtesy Carol Prentice, USGS

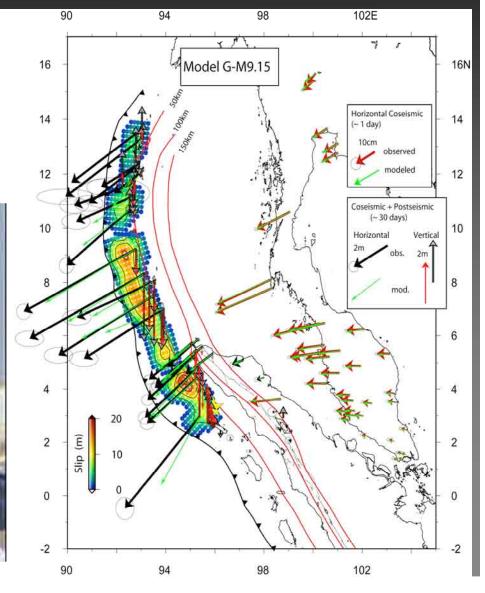
3000 people were killed; 225,000 of the 400,000 living in San Francisco were left homeless. Much of the city was in ruins.

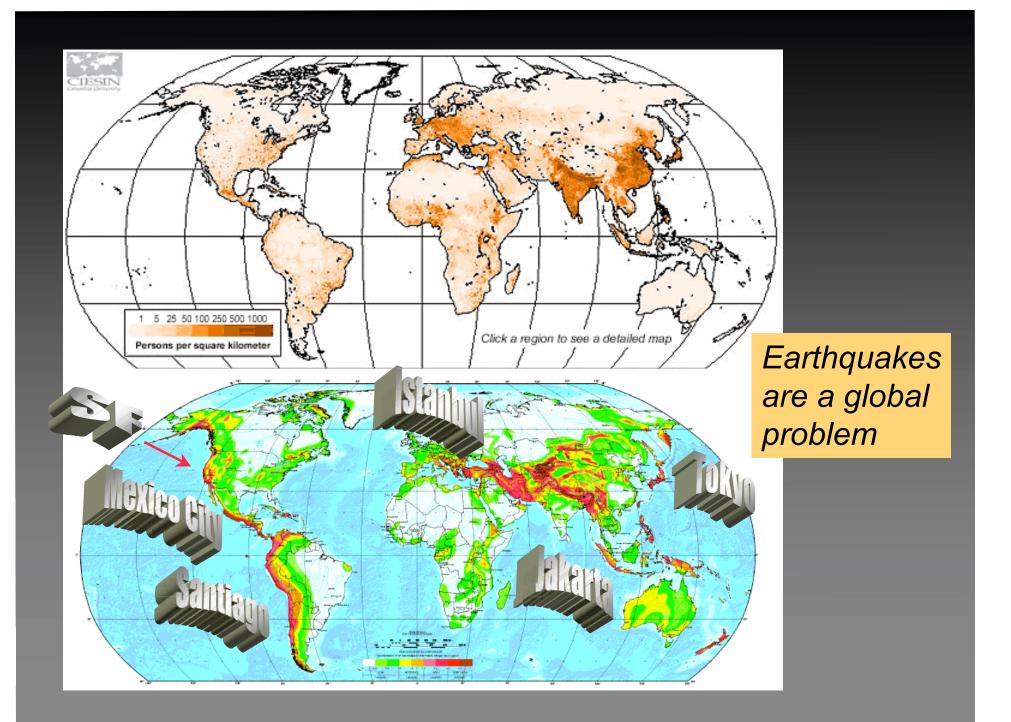


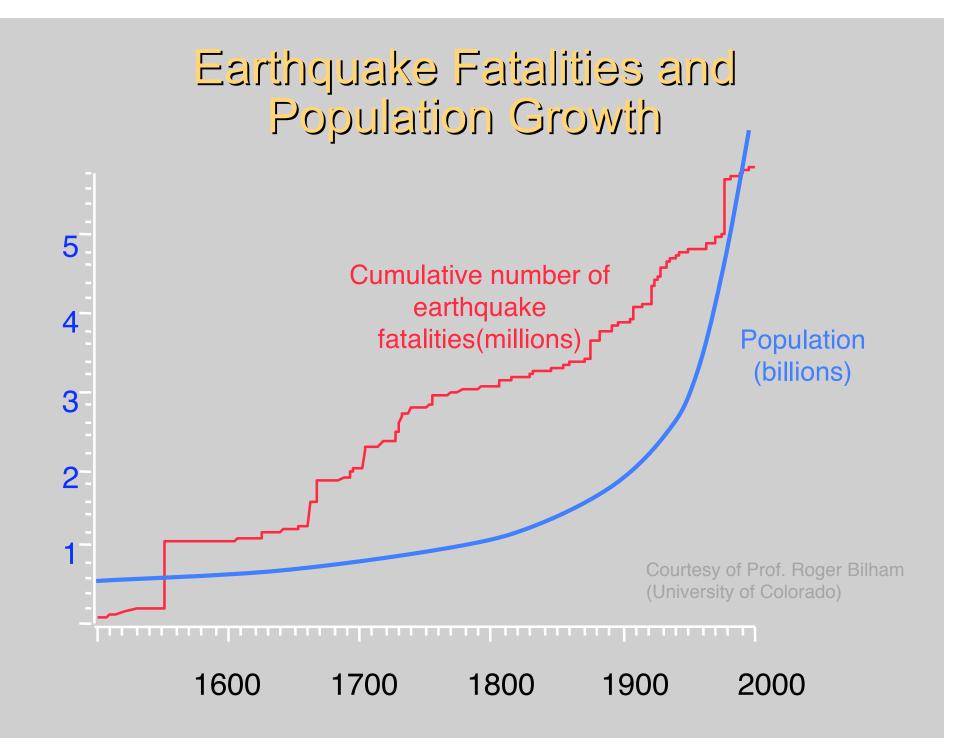
December 26, 2004 Sumatra-Andaman earthquake and Indian Ocean Tsunami



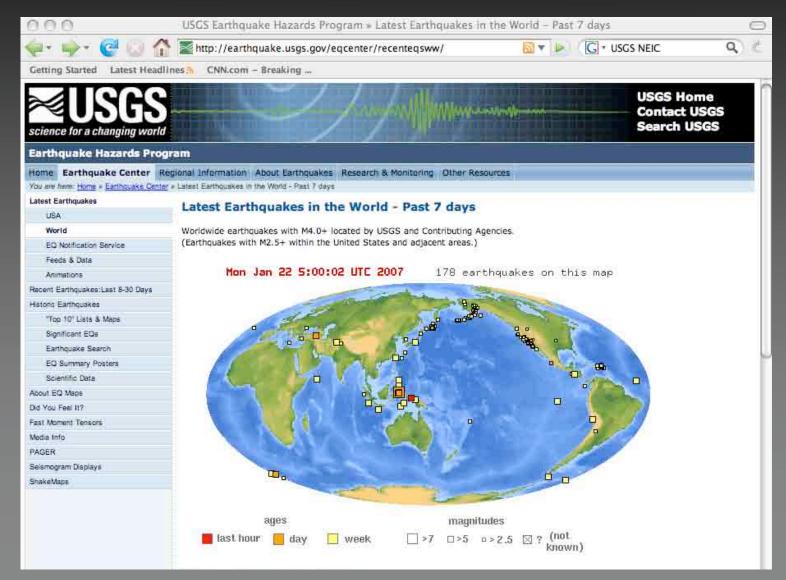


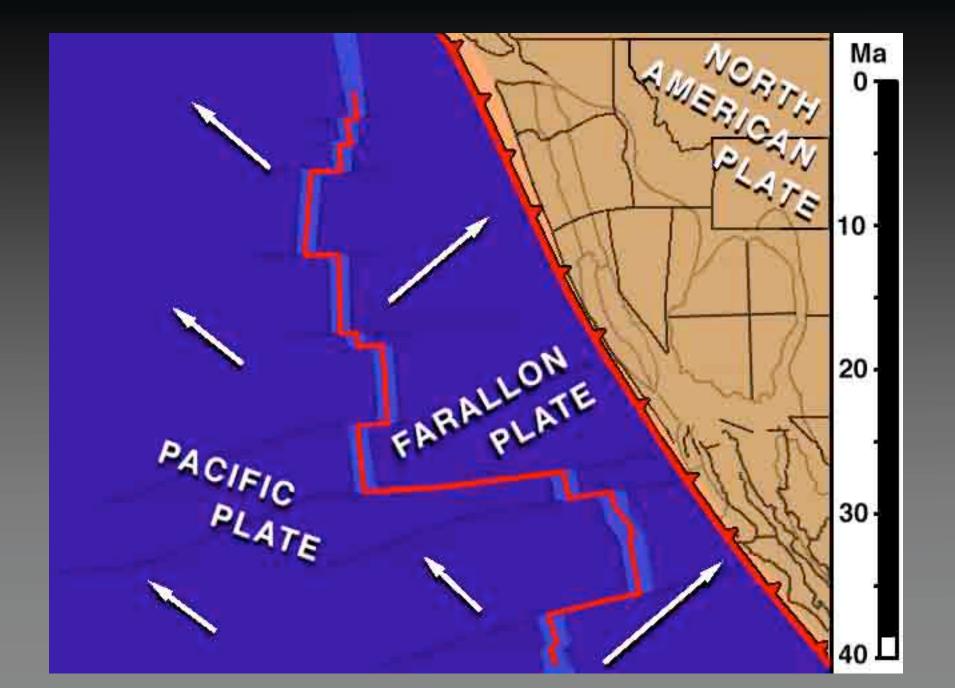




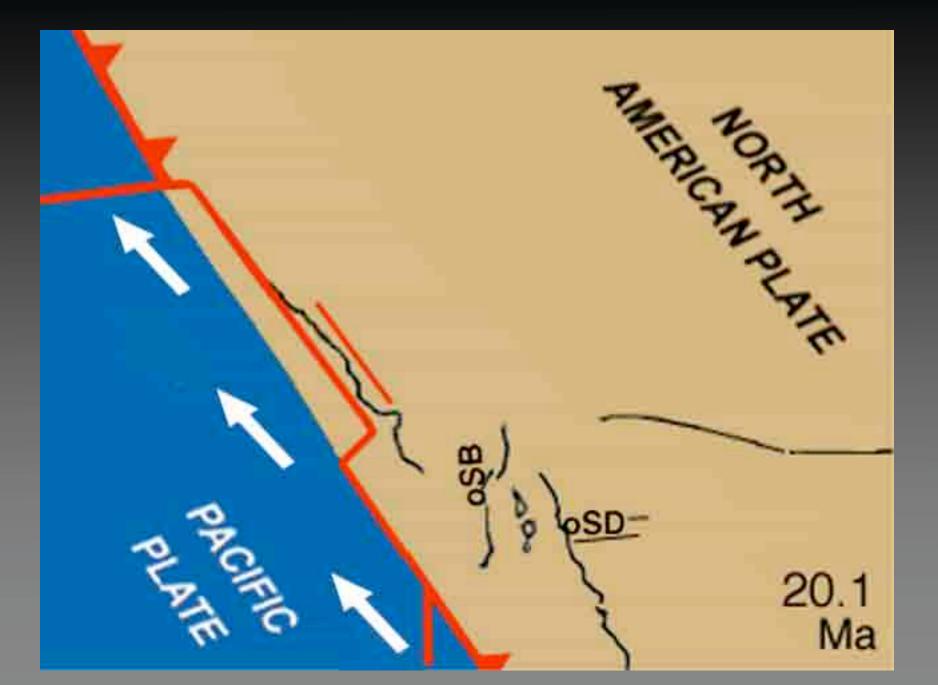


GNSS timing for precise earthquake location worldwide - also vital for tsunami alerts





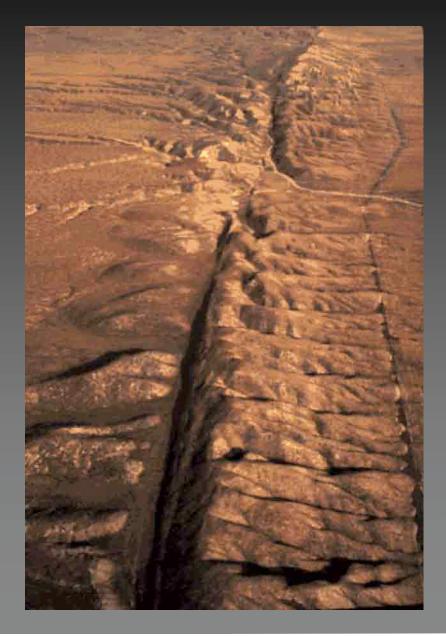
Courtesy of Prof. Tanya Atwater, UCSB




Courtesy of Prof. Tanya Atwater, UCSB


San Andreas fault

- 35 mm/yr slip rate;
 - >70% of plate motion
 - 1685, 1812, 1857 eq's
- Big Bend compression
 - 1971 Sylmar (M 6.7)
 - 1994 Northridge (M 6.7)
- California is now very heavily 'wired' with many GPS stations
- GPS measures plate motion strain accumulation and large earthquake displacements
- 'Natural laboratory' to study future 'Big Ones'
- B4 Imaged by airborne LiDAR - GPS was crucial!

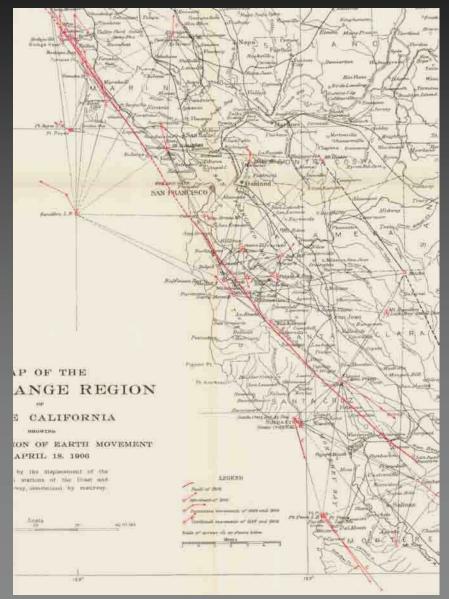




Reid's theory of "Elastic Rebound"



Triangulation networks were resurveyed in the 15 months following the 1906 earthquake.



Surveyors measure the location of mountain peaks

Mt. Hamilton


Loma Prieta



Pre-earthquake Post earthquak




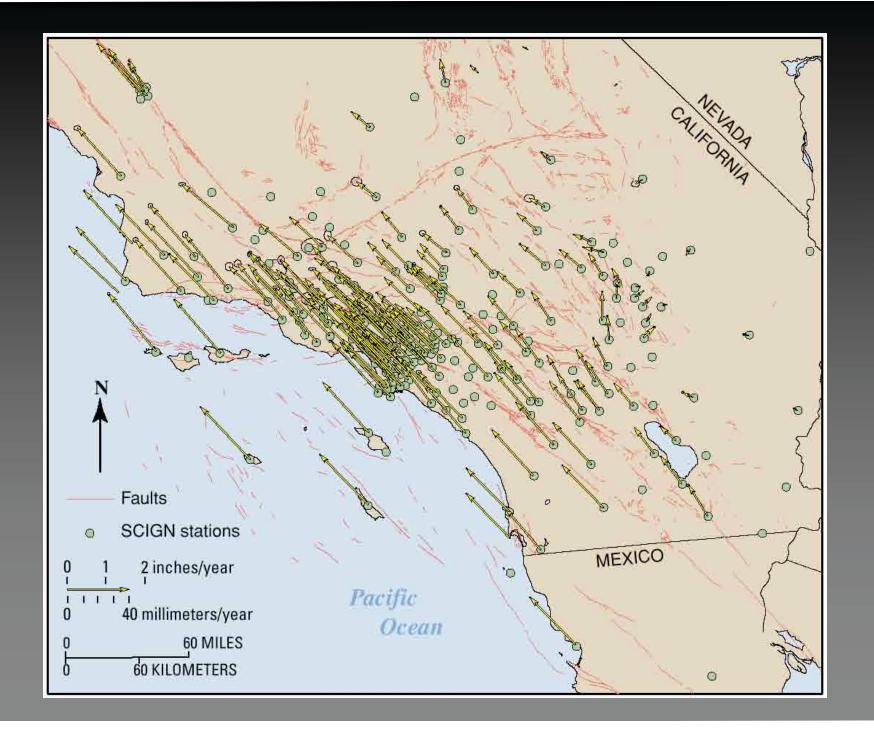


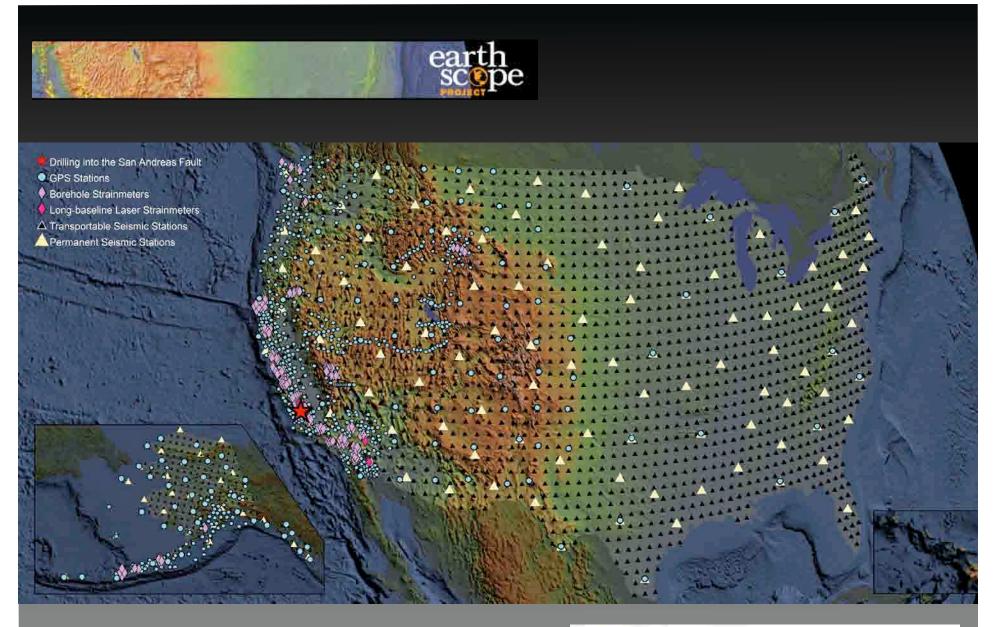


GPS network measures plate tectonic motions to an accuracy of better than 1 mm/yr

We can see whether the motion is 'slow and steady,' or perhaps more interestingly it may sometimes accelerate or decelerate

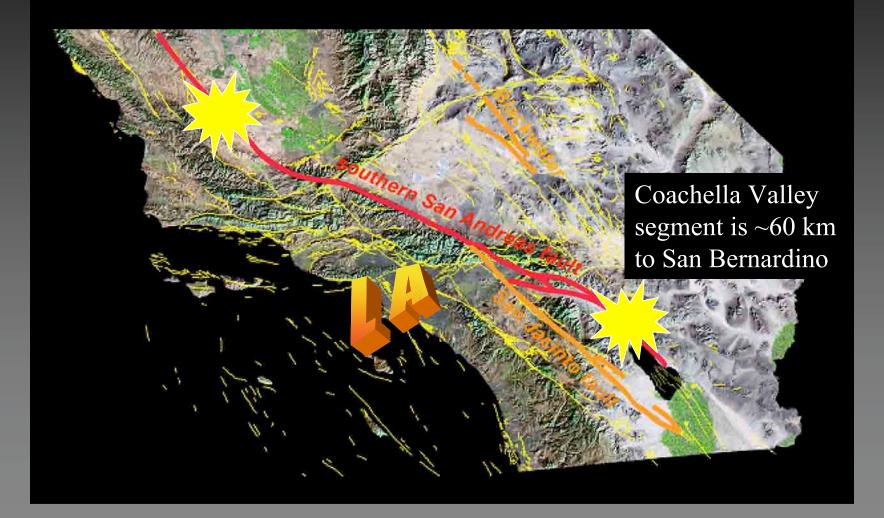


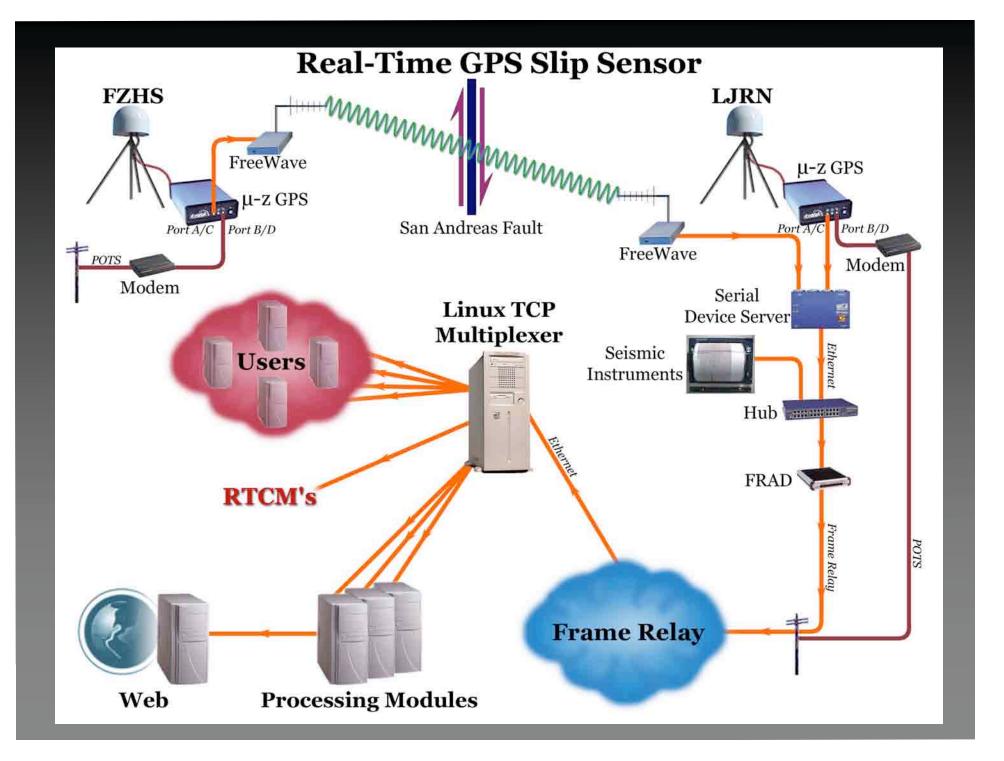






San Andreas - place two bets both ~120 km from Los Angeles (LA)





Lone Juniper Ranch and Frazier Park High School

Prototype GPS fault slip sensor; up to 10 Hz





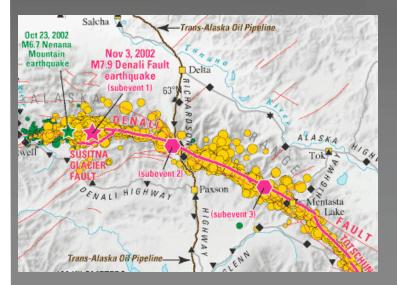
Spans the San Andreas fault near Gorman, California

"Good science, when applied in the way that the people of Alaska have done, made the difference between an emergency and a tragedy."

Charles Groat, Director, United States Geological Survey

Each day, the Trans-Alaska oil pipeline carries one million barrels of oil, about 17% of the domestic oil supply for the United States, valued at about \$25 million. If the pipeline had ruptured during the 2002 Denali earthquake, the lost revenue and cost of repair and environmental cleanup would have been incalculable.

M 7.9 - similar to the anticipated San Andreas fault 'Big One' TAPS pipe striking VSM with damaging force south of fault Cashion on east side

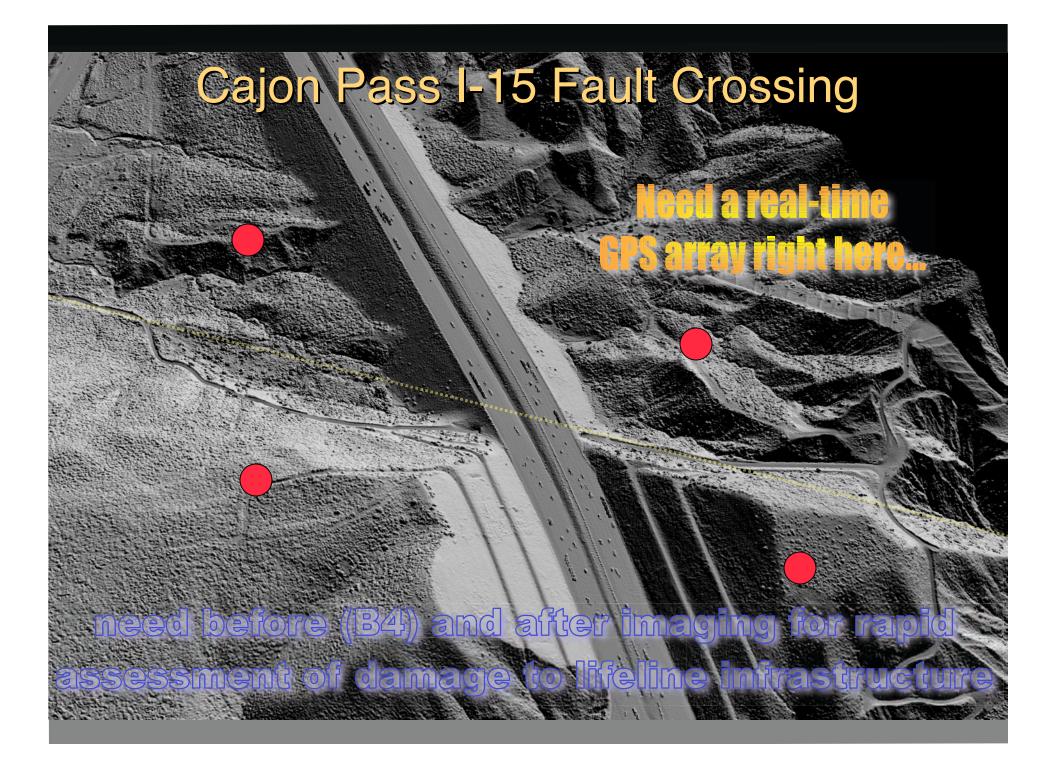






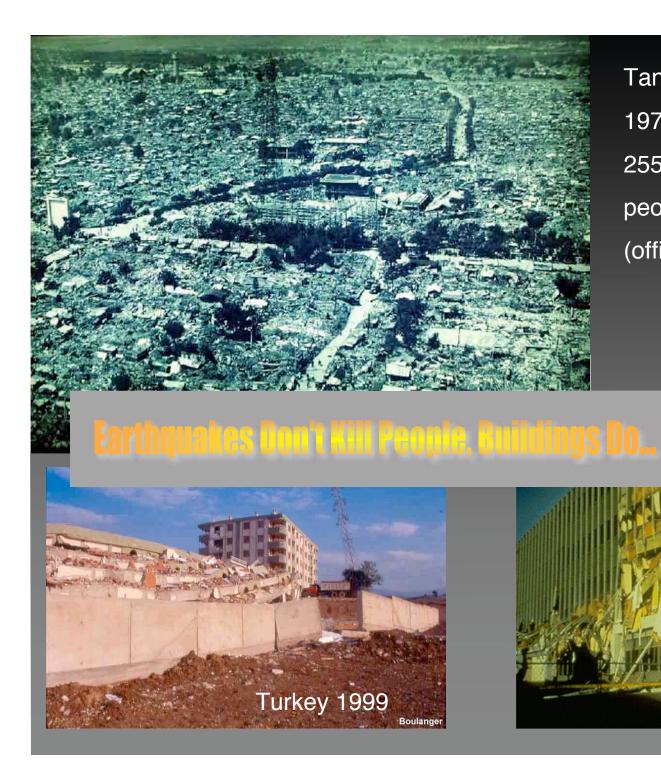
San Andreas - instrument major lifeline infrastructure crossings





Earthquake Early Warning

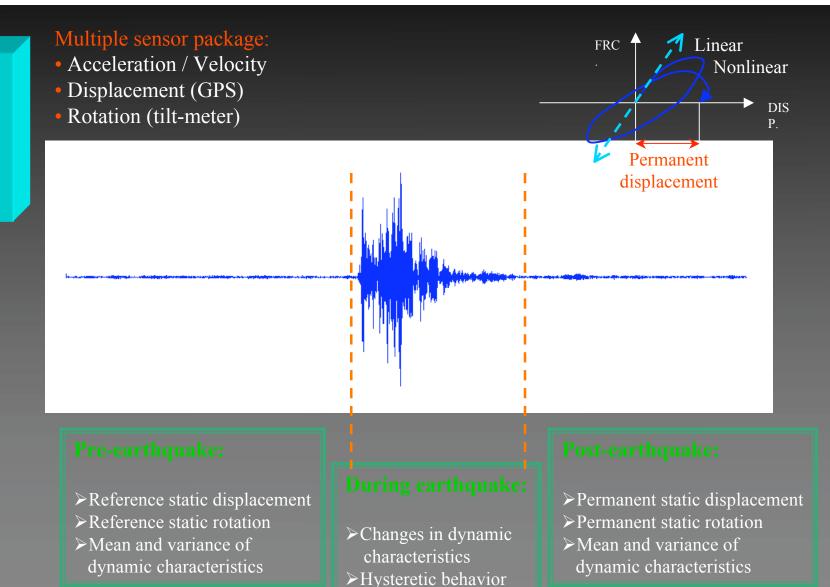




Tangshan, China 1976 - M 7.5 255,000 people died (official)

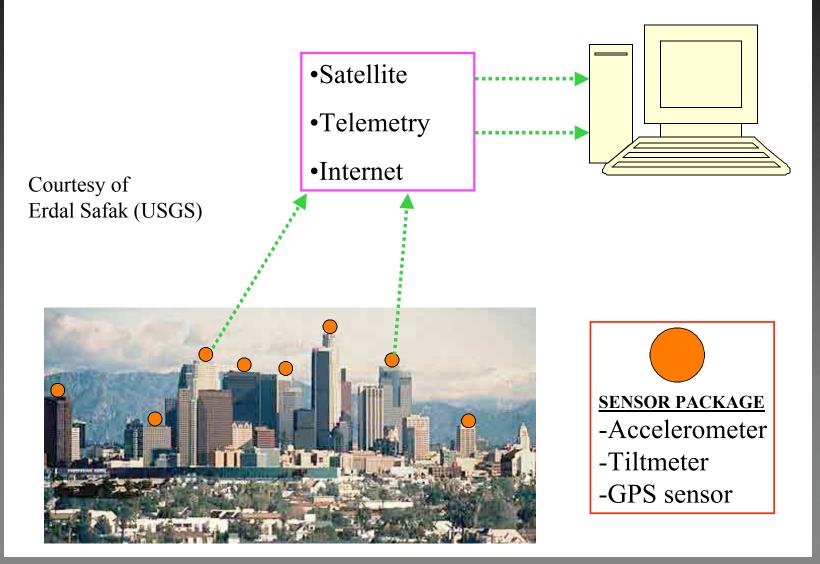
> Northridge, CA 1994 - it *can* happen here

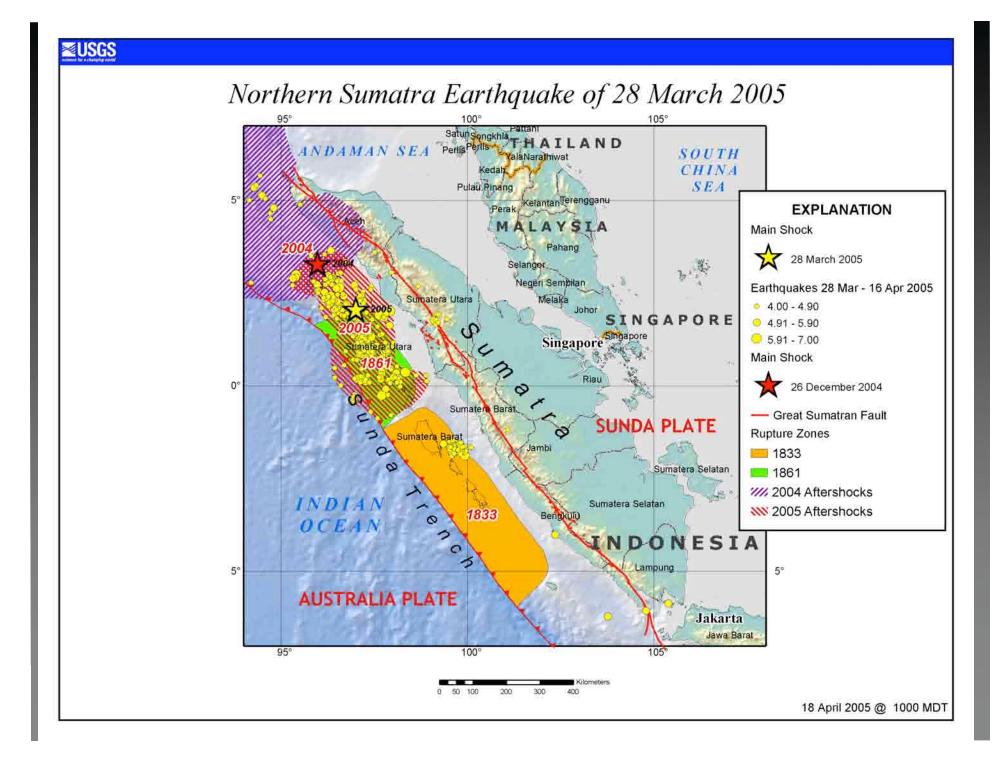
Automated Tagging and Real-Time Damage Distribution Maps



➢Damage initiation

REAL-TIME DAMAGE ASSESSMENT





Caltech Tectonic Observatory GPS Array: *SuGAr* USAID funds to upgrade to real-time GNSS

The helicopter, the people, and the antenna at the Simuk Island GPS station.



On-land GPS stations are essential for real-time detection of large slip: Blewitt et al. (GRL, 2006)



GNSS buoy systems

- NOAA DART buoys are expensive and require regular maintenance
- GPS buoys developed by GFZ and Univ. Tokyo groups
- GPS can be used for large numbers of low-cost buoys to complement existing system
- NavCom-AXYS contract for US Navy (NAVOCEANO);
 2 cm inshore, 10 cm offshore
- NOAA-USGS testing program for warning application (MBARI)
- Tie in with existing earthquake and weather monitoring and alerts



Padang - what to do?




Photo by John Galetzka Caltech Tectonic Observatory Inexpensive package of GPS/INS can be added (after R&D and testing) to existing NOAA buoys offshore of So. Calif. to complement other Instrumentation for earthquake and tsunami early warning systems



Photo by John Galetzka Caltech Tectonic Observatory

SoCal - What to do?



GNSS Benefiting Humanity: Earthquake and Tsunami safety

- Global earthquake observation and tsunami alerts (ANSS)
- Airborne imagery positioning for fault zone characterization and damage assessment (B4)
- Tracking plates and strain accumulation and release (PBO)
- Earthquake early warning & rapid slip observation at lifeline fault crossings (Gorman SAF)
- Building monitoring and damage assessment; automatic 'tagging' (Factor Building)
- Fault displacement (SuGAr) and tsunami buoy measurement (MBARI)

Nearly everything we do is helped by CNSS

- GNSS will become even better than it is currently for these applications:
 - GPS L2C, L5 and L1C will improve over current capabilities (e.g., tri-laning)
 - GLONASS, QZSS, Galileo and other GNSS will help (e.g., increased coverage)
- GNSS could be improved beyond currently planned system enhancements:
 - Aiding through internet or wireless will enhance real-time precise results
 - Added signals could nearly eliminate the real-time ambiguity resolution problem