



GNSS Applications EC-ESA initiatives

OOSA Training Course

Beijing 2006

Franco Emma

Galileo Programme Representative in China email: francesco.emma@esa.int





Presentation Outline

- Applications what for and why?
- The range of GNSS services
- Projects sponsored by ESA
- Conclusions






Applications what for and why?

You can be as imaginative as you want!





Can be this: an instrumented sheep...

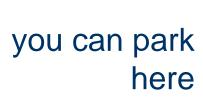


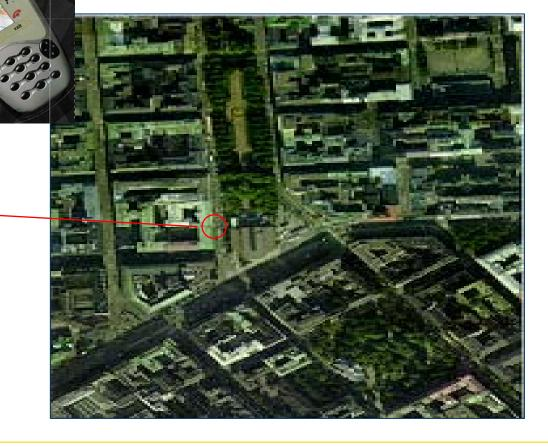
Specimen used for scientific applications: collection of grass samples in remote access areas.





..... or a handy parking locator.







Already an importan reality GPS on Cell Phone



- 5 millions already in Japan -





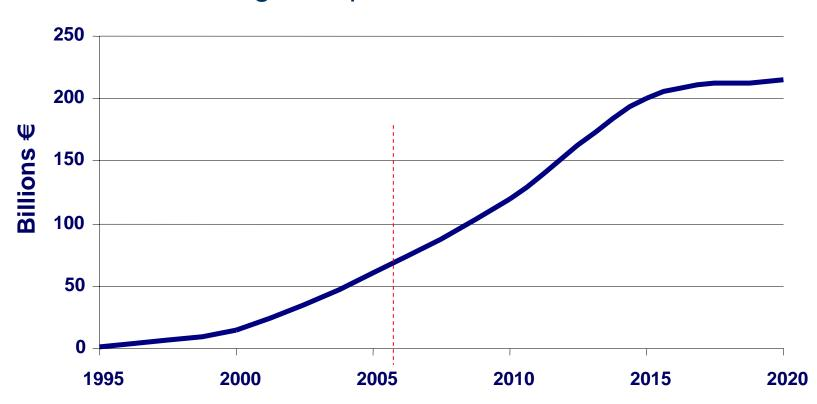
地図: 韓文社 @Shobunsha Publication, inc






...and a business opportunity! GNSS Applications

Satellite navigation products and services turnover













Applications







Let's have a look!

- Roads
- Aviation
- Agriculture and fisheries
- Civil engineering
- Energy





Applications Examples

Roads



- Route guidance
- Traffic management
- Fleet management
- Road Tolling
- Advanced Driving Assistance Systems
- Reduced travel time
- Increase confidence in tracking of goods
- Improvements in driving by the use of ADAS





Roads Transport cont.

- The combination of GNSS positioning and cellular communications opens the way to the introduction of road tolling with minimum deployment of road-side equipment and widespread socio-economic benefits:
 - Elimination of queues at highway tolling booths,
 - Pay-per-use of the road infrastructure
 - The vehicle on-board units can be used to support safetyrelated applications, traffic management, ...
- ESA is exploring these aspects in support of a recently approved European Directive on Interoperability of Road Electronic Fee Collections systems across Europe.

Needs a certified system!

Galileo is going in this direction.





Aviation



- En-route guidance
- Landing and take-off
- Traffic monitoring in areas with limited radar services
- Assistance to S&R operations under bad weather conditions
- high performance to complement ground infrastructure
- increased safety of navigation in all flight phases
- increased efficiency in flight operations management, improving exploitation of airspace
- safer navigation of rescue helicopters under all weather conditions





Agriculture and Fisheries



- Precise chemical spraying
- Crop yield monitoring
- Navigation and monitoring of fishing vessels
- Aids to nets laying
- Improved distribution of chemicals
- Improved parcel yield from customised treatment
- More efficient property management
- Improved fishing capabilities
- Improved navigation aids for fishermen





Civil Engineering



- Structures monitoring
- Machinery guidance
- Road and Rail management (i.e alignment, inclination control)
- Improved logistics
- Increased safety
- Increased efficiency





Energy



- Network Synchronisation
- Perturbation measurements
- Electronic mapping of users
- Outage management
- Rig anchoring and marine seismic operations
- Improved control of energy infrastructures
- Time synchronisation
- Increased safety and efficiency in drilling facility





.....and many others.....





The World of Applications

(GJU source)

Safety of Life

- Aviation
- Rail
- Maritime
- Inland waterways
- **Ambulance**
- Police / Fire
- Search and Rescue
- Personal Protection
- Traffic surveillance
- Dangerous goods trans.
- ADAS

Integrity (error-free), Standards, Regulation, Continuity, Availability, Accuracy

Mass Market

- Personal communication
 Oil and Gas and navigation
- Cars / motorcycles
- Trucks & buses
- Light Commercial Vehicles
- Personal outdoor recreation
- Others...

Low costs,

Low power cons., Small size. Friendly use, Best perf. accordingly

Professional

- Mining
- **Timing**
- **Environment**
- Fleet Management
- **Asset Management**
- Geodesy
- Meteorological forecasting
- Land Survey
- Precision survey
- **Precision Agriculture**
- **Fisheries**
- Vehicle control and robotics
- Construction / Civil **Engineering**
- Space



OOSA Training Cou

High precision High accuracy, High reliability



ESA complements the work of the EC: focus on Safety-critical GNSS applications.

Those applications require

development () demonstration () validation () certification () operation

... commercial exploitation only after certification / validation of safety cases













ESA Experimental Applications





Harbour Trials

- Trials carried out in the Hamburg harbour in 2002
- EGNOS proved to be a reliable service even under unfavourable conditions, compared to Radar
- Positioning, True Heading, Angular Velocity and Acceleration and radius of turn were measured
 - specific set-up (two antennas on each side of the vessel)

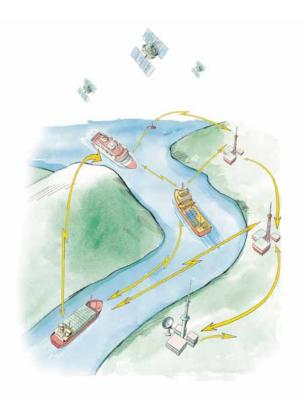






Automatic Identification System (AIS)

- AIS is a new international system used to enhance safety at sea, harbours and inland waterways.
- Main purpose:
 - Collision avoidance
 - Costal surveillance
 - Improved efficiency
 - Search and Rescue
- Data is exchanged between vessels and ground base stations.
- A picture of the maritime traffic can be composed at the base stations
- AIS Data communication capability can be used to re-broadcast EGNOS data.








EGNOS-AIS Trials

- Tests done in Trondheim in 2003
- Accuracy of EGNOS after adaptation to AIS was comparable to IALA DGPS (1-2 m).
- EGNOS accuracy can support AIS alarming system to prevent ships collision.





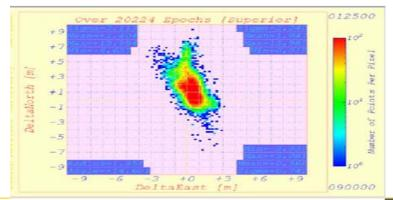


Fluvial Test in China

- Demonstration done in China in 2003
- Local augmentation done with only three extra ESTB Stations
- Excellent result obtained with mean accuracy 1.8m











ECORAIL

Automatic level crossing system





- Simple fusion of EGNOS, odometer and map matching by interpolation
- Barrier activated by Radio
- Improvement road traffic control by adapting the activation of the barrier to actual speed of the train
- For use in scarcely populated areas





Urban Areas - SISNeT

- Dissemination of EGNOS messages via internet via SISNeT concept
- SISNeT makes EGNOS correction data easily available in urban environment.
- SISNET particularly well suited for Location Based Services (LBS)
- Several demonstrations done



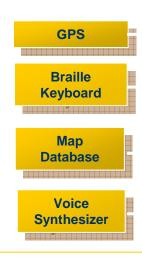




SISNeT Application

- Blind pedestrian navigation demonstration done in Spain
- EGNOS confirmed to significantly improve service wrt GPS-based existing application







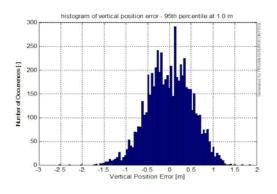






Flight Demonstrations MIDAN

- Flight Trials Performed in 2002 in Egypt
- Sequence of ILS approaches performed
- Proved APV-1 level service performance provided by EGNOS





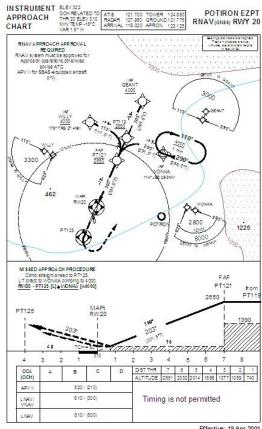






Flight Demonstration **Nice Airport**

- Flight trials performed in 2002 in Nice (French Riviera)
- Proved EGNOS capability to support curved instrument guided approaches to airports









EUROCOPTER Flight Trials

- High EUROCONTROL interest in the frame of their "All-Weather Helicopter Research"
- Guidance candidates are:
 - Stand-alone GPS
 - EGNOS / SBAS
 - D-GPS / GBAS
- Flight Trials made for Medical Helicopters
 - Almost all Medical Helicopters operations are today still performed in day / night VFR,
 - even in adverse weather conditions
- EGNOS proven valid candidate for guided approaches
 - No ground installation required
 - Sufficient accuracy for most IFR helicopter operations
- Important market expected for Other critical helicopter applications (North sea Platforms, ..)









EGNOS-VDL-4 Trials

- Trials carried out at Kiruna airport in March 2003
- Dissemination of EGNOS data via standard ground-air and groundground VHF link (VDL-4).
- Low cost alternative to deployment of local differential stations.
- Aircraft navigation.
- Surveillance of vehicles at the airports.









GPS/EGNOS & Galileo Enabling GNSS sole mean for Critical Applications

GPS

GPS+ EGNOS GPS/EGNOS + Galileo



Robustness to Interferences

system failures tolerance
Integrity

Continuity

Availability

Accuracy

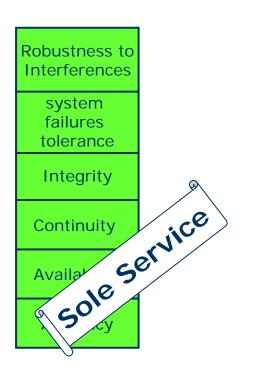
Robustness to Interferences

system failures tolerance
Integrity

Continuity

Availability

Accuracy







Conclusive remarks

- GNSS applications are:
 - An asset which may change the life of every one
 - A possibility to change working conditions in a vast range of applications
 - Galileo improved accuracy and service guarantee will expand the use of Satellite Navigation Systems beyond the current set of applications
- EU and ESA are promoting to dedicated projects the increase of awareness on the strategic importance of Navigation Satellite System Applications



