

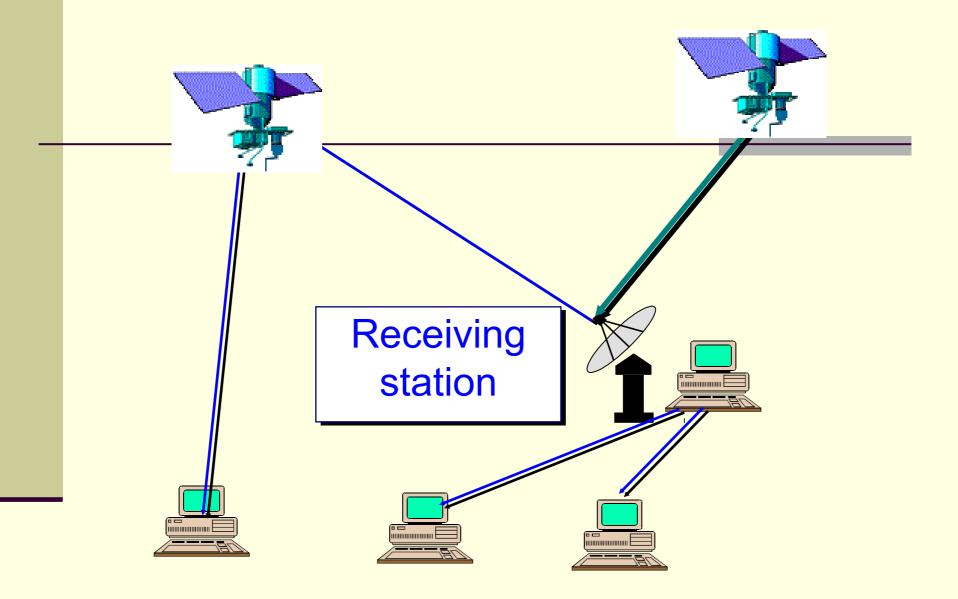
United Nations/Austria/European Space Agency Symposium on Space Applications for Sustainable Development to Support the Plan of Implementation of the World Summit on Sustainable Development "SPACE TOOLS AND SOLUTIONS FOR MONITORING THE ATMOSPHERE AND LAND COVER" 9 – 12 September 2008, Graz, Austria

GIS Technology for Dynamic Monitoring Land Cover/Land Use Changes for all of Azerbaijan Using High Resolution Space Images

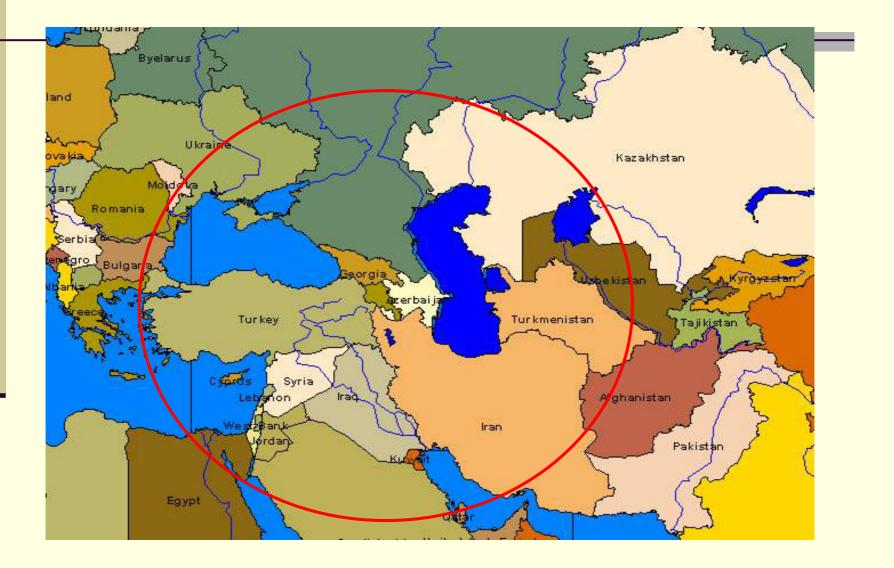


Dr. Sevda R. Ibrahimova

National Aerospace Agency of Azerbaijan



Ground Receiving space Information

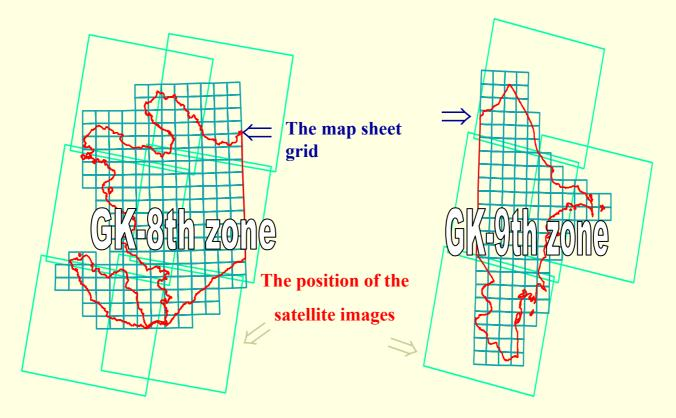


THE GIS PROCESSING PHASE

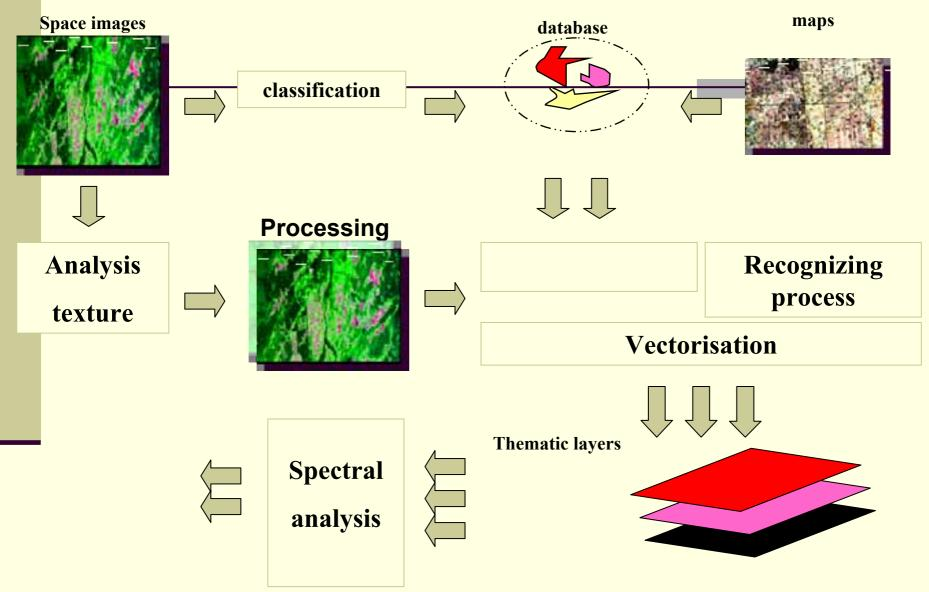
THE VECTOR DATA - GIS AND DATA BASE REALIZATION


•Digitization of the thematic layers (Vegetation, Climatic, Administrative, Physical, Geomorphology, General);

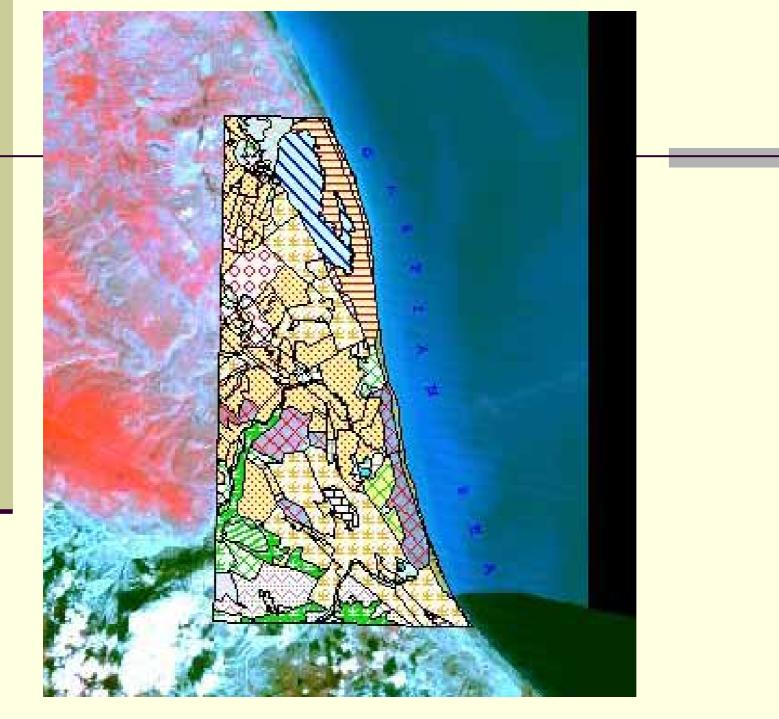
Creation of the general sketch of the project (topographical sheets and satellite images)
Visual interpretation and manual digitization, creation of the attribute data base according to the legend

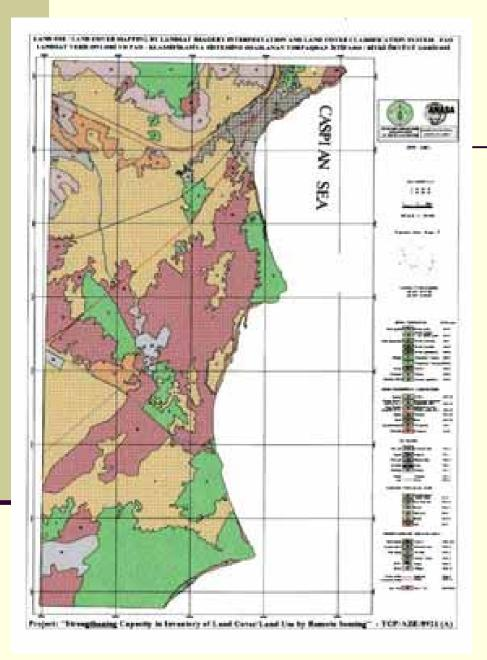


Processing









Printing of results

The results of the project for whole territory of republic were printed as separate sheets (841x 594 mm). The total number of the printed sheets are 148 pieces. Besides the sheets in all 76 administrative areas of republic were prepared. In these sheets

were submitted:

- Name of the project;
- Logos of ANASA and FAO;
- Scale of map (1:50.000);
- Legends of map;
- Current number of map in the project;
- Section of appropriate topographical map;
- Code of project.

Results of project

The digital map of Land Cover / Land Use for whole territory of republic in scale 1:50000 using the base of LANDSAT TM 1998-1999 interpretation of space images was created ;

- The database of raster and cartographical data was created in uniform base projection which includes:

a) thematic maps of district in scale 1:500 000;

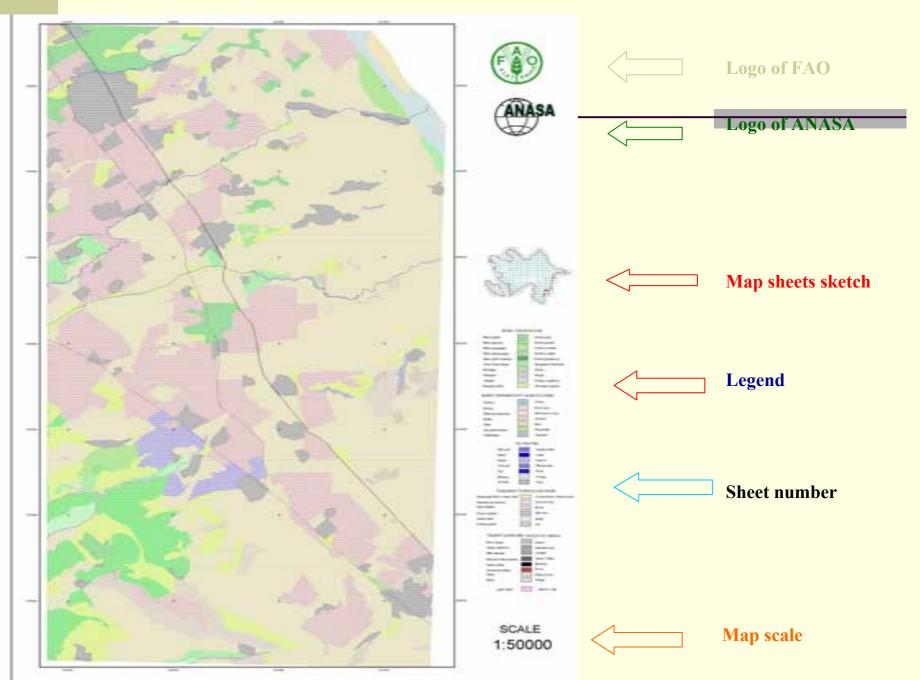
b) topographical maps of whole territory of republic in scale 1: 100 000;

c) the legends of Land Cover / Land Use responding the LCCS standards, showing the most specific for region representative classes with the number of 38 pieces were developed.

- The digital map of water resources of internal reservoirs was created: the rivers, lakes, reservoirs, ponds, lagoons, dams, network of channels and drainage systems;

- The map of highways and railways network was developed; In practice the theoretical aspects of the new approaches to modern cartography with attraction of expert systems were checked.

THE EDITING/PRINTING PHASE











LANDSAT 1999

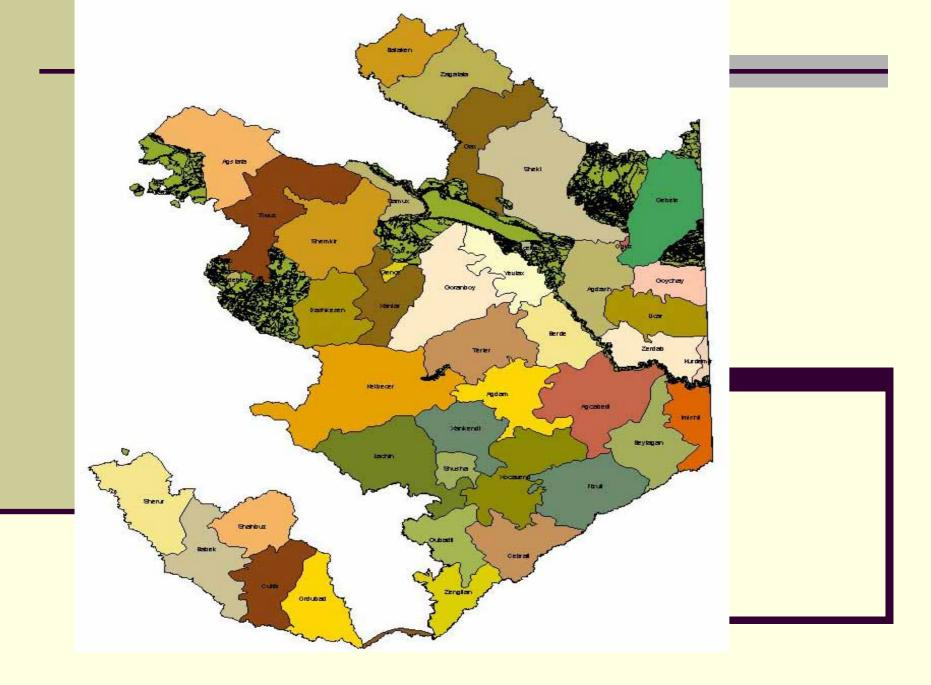
Map for area




IKONOS 2007










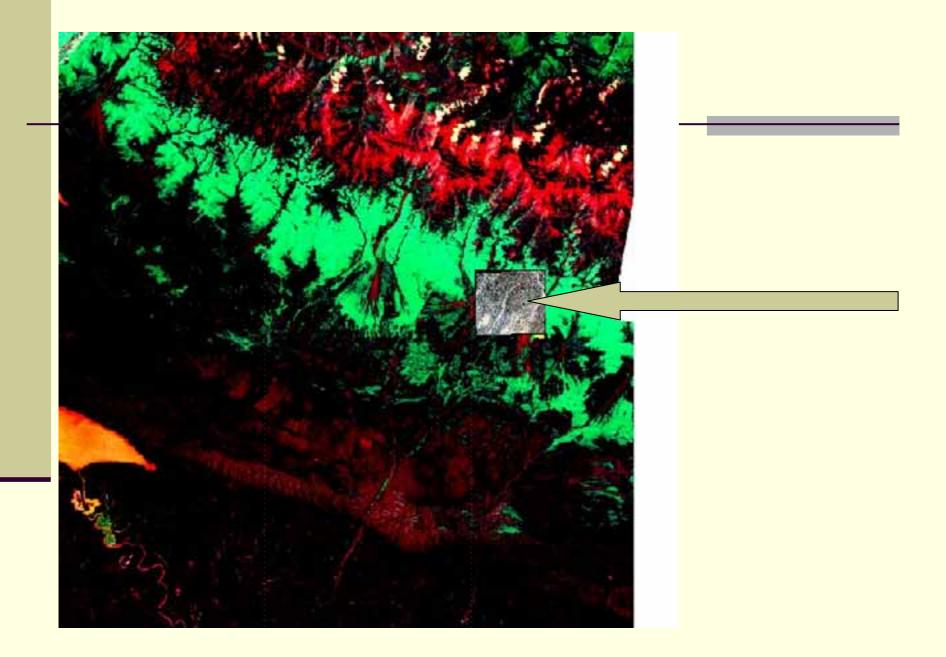










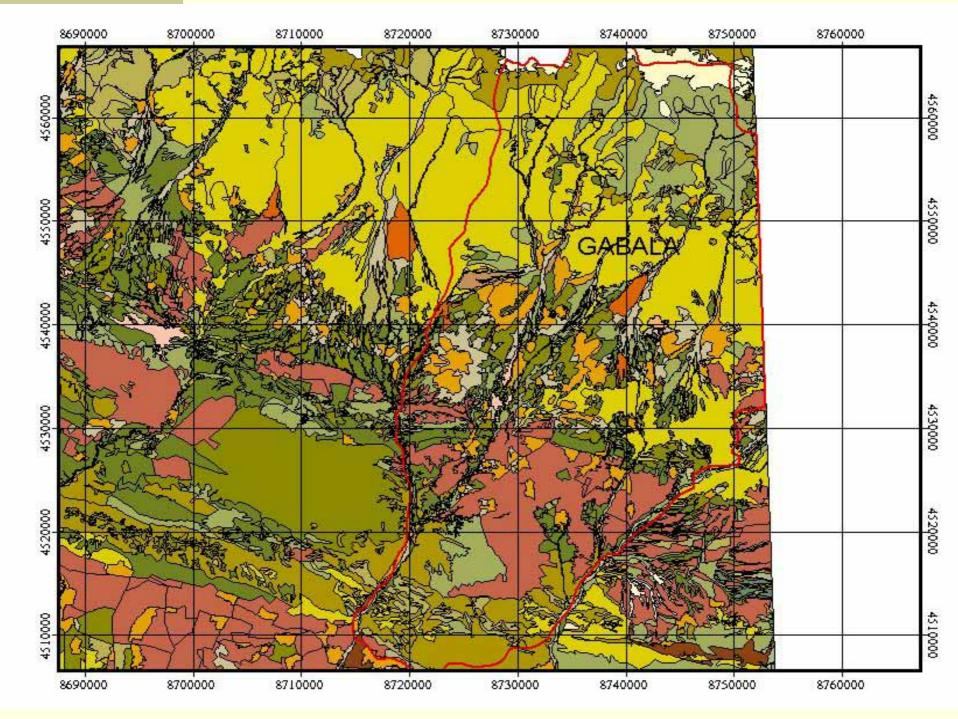















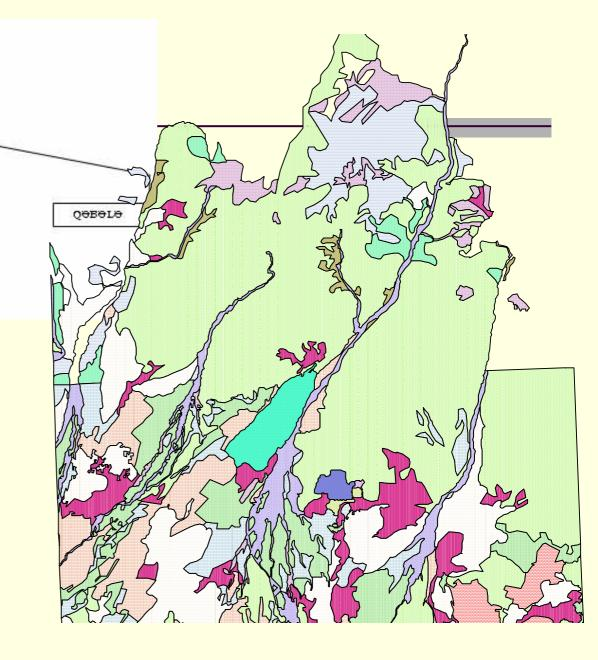
SPOT 2007



ALOS-2006










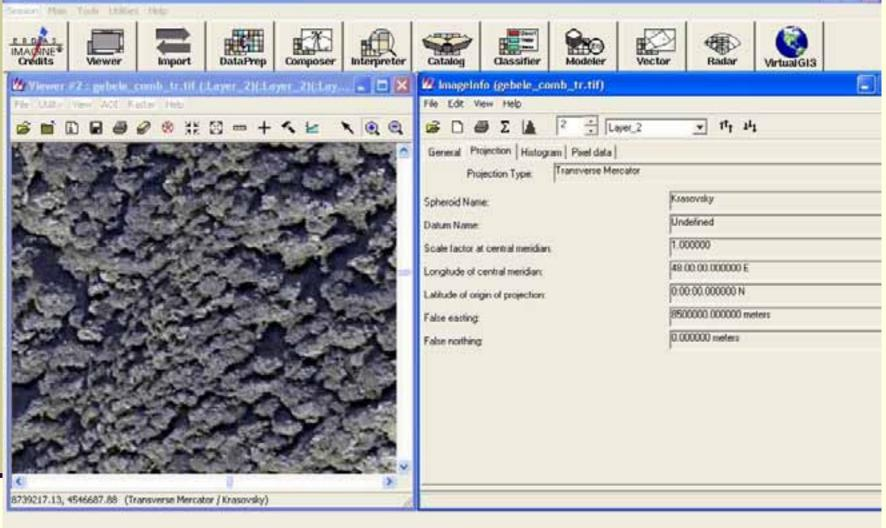
Viewer #2 : gebele_comb_tr.tif (:Layer_2)(:Layer_2)(:Layer_3)



🛎 🖬 🖬 🖉 🧶 💥 🖾 🚥 🕂 🔨 🔍 🍭 🕀 🔗



EPDAS MAGINE 8.5



🏄 пуск


California -

ERDAST. 🖉 Verrer #..


💯 2 mag... - 🐚 gab - Pant 🛛 😰 🦓 🏒 7:15

_ 6 X

Example of canopy cover measurement using the NDVI



EPDAS MAGINE 8.5



🏄 пуск

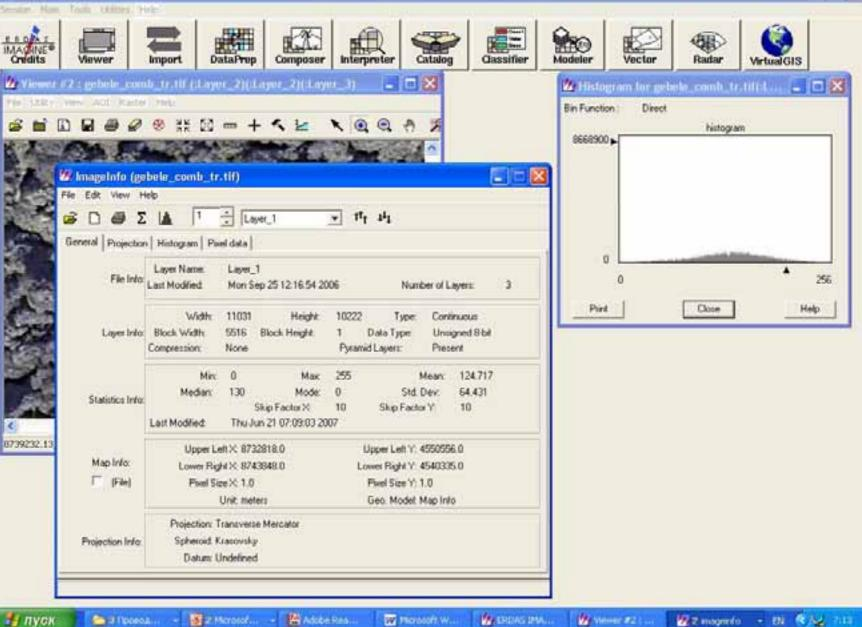
California -

ERDAST. 🖉 Verrer #..

💯 2 mag... - 🐚 gab - Pant 🛛 😰 🦓 🏒 7:15

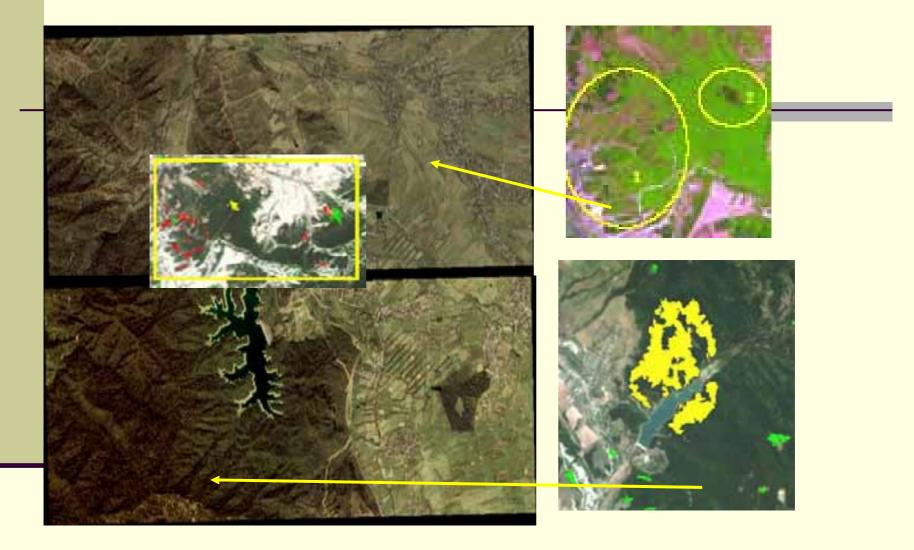
_ 6 X

BERDAS MAGINE IS 5




- 17 X

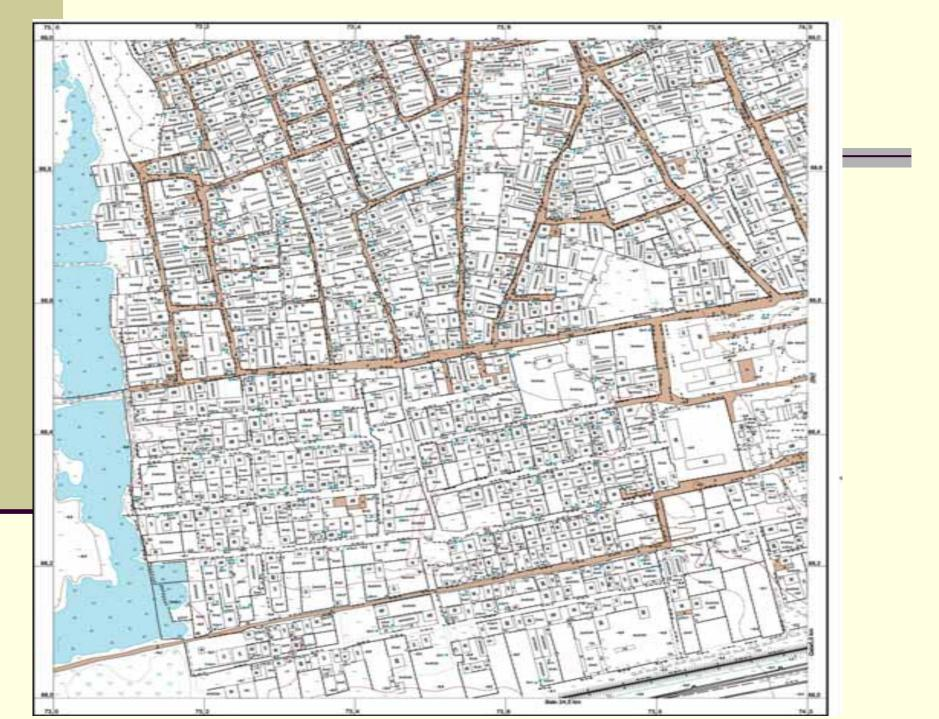
low	5109	5110	5111	5112	5113	5114	5115	5116	5117	5110	5119	5120	5121	5122	5123	5124	5125	5126	5127	5128	5129	5130	5131	5132	^
1332	14	14	Û	3	52	138	149	109	107	113	95	120	105	127	132	117	99	84	115	117	125	126	136	104	
1333	124	105	63	60	50	57	- 90	111	119	132	110	119	105	137	110	141	136	143	144	153	102	49	67	152	
1334	110	142	127	132	121	40	72	132	120	91	72	129	162	151	125	143	128	140	56	57	75	84	141	105	
1335	101	161	176	160	136	- 05	70	50	132	126	79	0	20	74	169	154	123	- 107	107	102	107	- 92	136	126	
1336	141	176	147	166	122	148	151	123	154	27	0	0	8	63	83	151	124	119	100	- 38	128	109	115	114	
1337	168	157	107	113	107	128	141	- 95	33	47	48	84	114	102	104	84	114	83	105	128	110	- 90	86	132	
1338	174	171	114	109	109	104	- 36	115	104	- 96	02	109	76	115	00	04	67	42	47	- 91	110	139	149	146	. 1
1339	184	112	125	176	170	137	127	75	95	76	103	77	91	110	111	43	18	9	56	18	52	14	6	78	. 1
1340	112	151	166	149	174	114	- 47	49	105	129	122	04	02	74	126	77	50	- 52	59	20	40	Û	0	0	.
1341	104	181	105	45	47	75	31	21	53	99	138	135	164	73	21	47	59	65	60	65	60	85	79	42	
1342	52	10	0	Û	0	40	52	64	31	63	121	112	119	84	30	23	82	109	70	70	64	84	96	92	. 1
1343	0	0	35	30	13	- 36	76	112	90	113	136	135	117	109	103	05	62	102	71	70	90	105	101	136	. 1
1344	75	61	61	47	76	85	101	107	85	61	85	139	147	100	95	113	75	77	124	116	77	94	90	87	
1345	30	102	109	109	102	96	106	70	30	75	70	53	100	147	117	32	125	70	110	(1)	79	106	124	116	
1346	63	78	102	115	115	106	88	70	84	87	82	35	3	20	144	154	144	80	105	108	134	107	108	89	
1347	92	97	105	121	92	92	82	125	106	70	107	144	121	115	149	166	169	132	89	102	102	- 91	104	110	
1348	117	97	90	100	117	100	103	- 99	130	130	112	122	131	121	102	124	131	153	170	121	126	107	110	130	- I
1349	102	90	116	122	124	121	136	136	139	113	112	122	141	124	127	155	143	112	129	154	170	171	116	107	- 1
1350	01	106	110	119	129	147	169	167	167	127	132	135	126	141	124	151	144	152	162	143	90	152	156	71	
1351	74	114	112	91	117	152	156	150	154	154	153	130	163	172	114	98	81	115	126	33	0	45	50	1 35	- 1
1353	110	87	92	82	92	110	131	147	124	131	131	157	164	153	122	95	62	33	0	13	15	31	25	30	- I
1353	115	121	110	116	92	107	152	136	120	129	107	107	114	100		60	26	15	15	70	104	74	63		- I
1355	122	119	92	85	95	113	124	117	112	79	57 72	64	64	79	71	72	82	57	59	81	87	107	103	91 105	- 1
1356	126	109	107	105	117 87	83	43	67	80	121	80	82	90 84	90 61	53	45	63 84	60 91	70	94	75	90 92	- <u>99</u> 114	114	- I
1357	110	122	145	176	114	33	0	90	146	163	149		121	125	117	117	114	126	124	123	119	115	125	121	- 1
1358	97	75	125	124	90	23	â	0	79	125	136	150	152	106	- 94	109	109	1120	107	110	124	126	114	110	- I
1359	70	80	2	0	0	15	11	0	24	121	163	145	102	77	83	89	104	104	109	112	118	109	100	147	4 I
1360	28	19	ð	0	10	111	118	26	63	36	112	119	60	43	60	67	108	109	109	112	126	102	116	174	41
1361	11	5	55	107	40	61	115	47	75	112	34	52	55	68	105	117	148	179	155	155	137	138	110	137	
1362	64	82	69	88	118	121	190	98	36	56	109		90 80	134	184	179	159	210	197	156	156	176	168	116	
1363	105	117	109	120	207	151	142	141	10	106	154	164	160	173	159	113	101	115	141	150	160	160	206	107	
1364	100	139	157	131	93	84	80	82	98	82	90	140	170	176	155	74	102	87	123	159	176	177	177	94	
1365	123	68	105	82	105	104		06	32	10	0		163	200	193	163	194	206	211	203	187	123	114	114	
1366	137	29	43	30	65	68	30	87	92	35	0	48	87	63	184	240	171	152	87	17	60	115	117	113	
1367	81	43	21	21	40	73	87	100	108	61	80	25	0	0	0	29	113	150	83	24	53	77	44	77	
1368	40	124	60	73	00	72	109	72	77	132	92	45	65	55	31	119	159	160	112	06	15		50	107	
1369	127	92	78	91	68	68	109	80	112	163	84	43	132	108	25	47	45	20	96	127	105	122	116	122	
1370	125	122	102	70	124	37	124	75	60	60	30	37	33	64	15	0	0	10	53	91	124	177	156	140	
1371	97		137	119	138	127	97	119	62	134	78	25	109	109	126	53		114	70	53		48	69	80	Y
		1000	1011		1001	1001	-		-	104	1	2.71	1001	1001	10.01	-91	-				2.91			3	
Charles	1										-													Hale	-
Close																							_	Help	
ny	-	Con la	Провоз		1000		ŧ •		tobe Rea	I	-	orosoft W	- L	100	AS INA	1		er #2 :		-	ageinfo		and the second second	U 70	

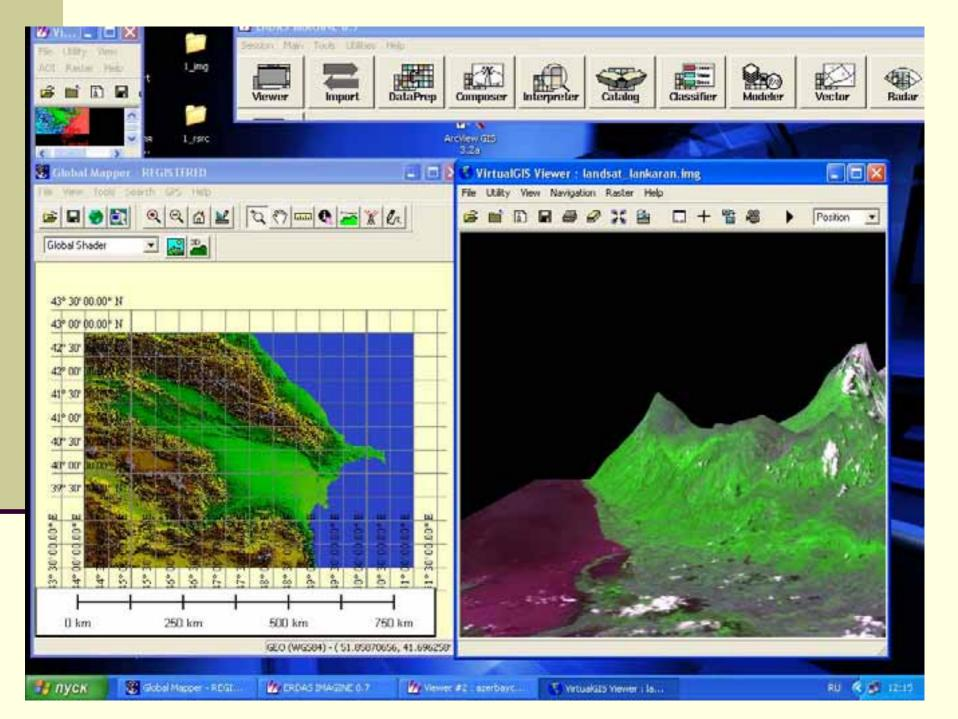


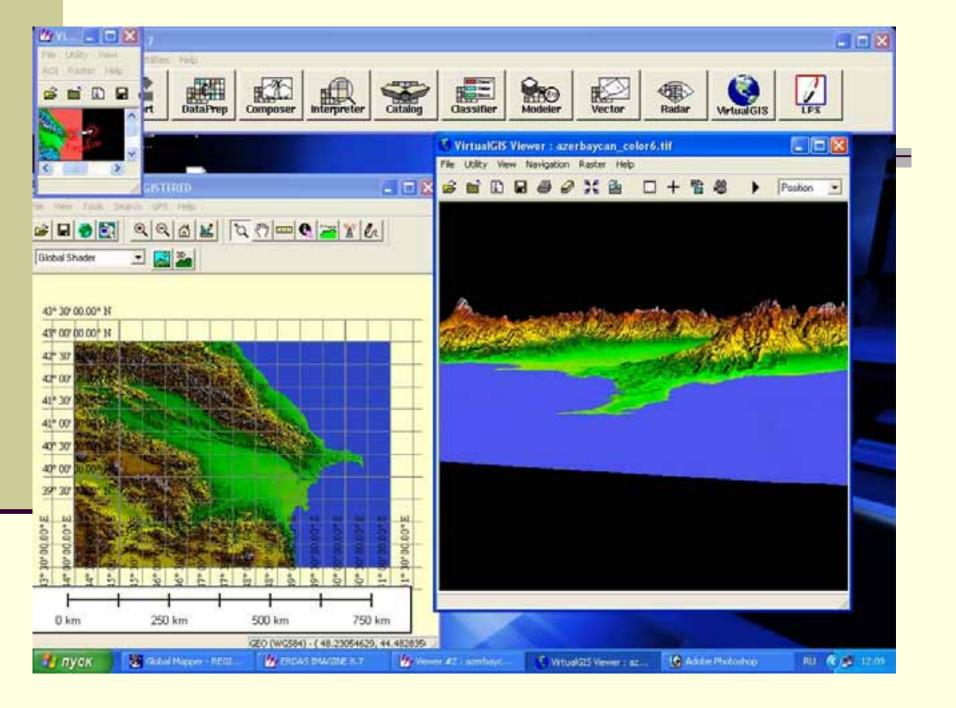
Different resolution images for area of interest

Mapping forest types classes with GIS (IKONOS)



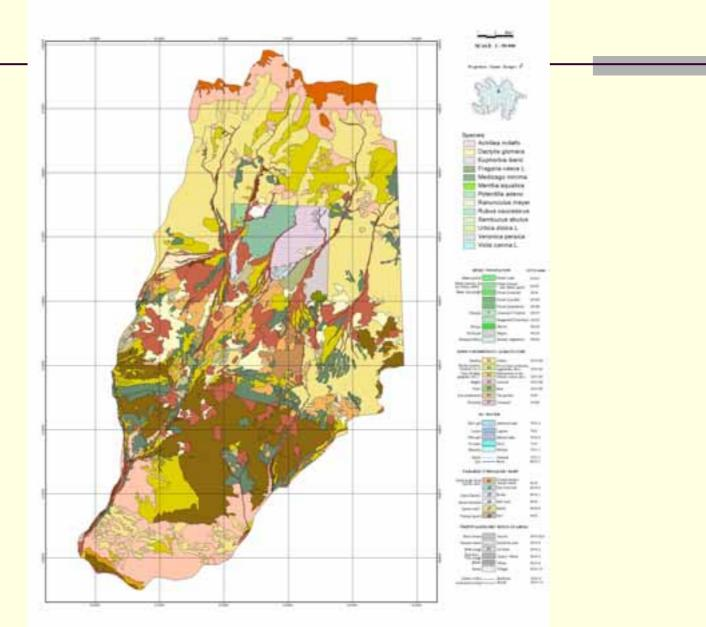


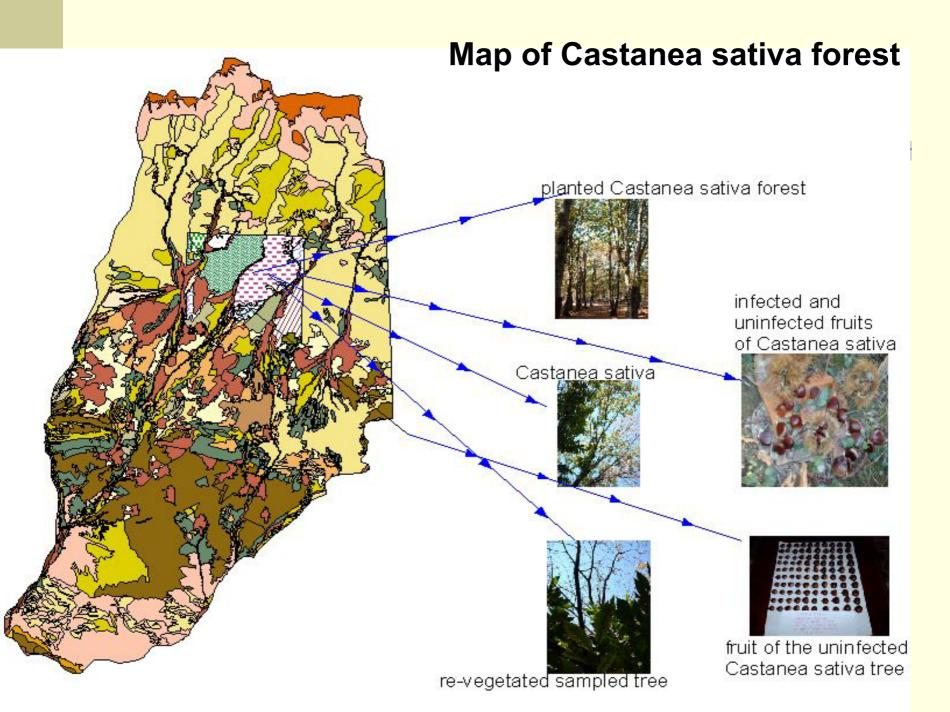






Classification map for Gabala





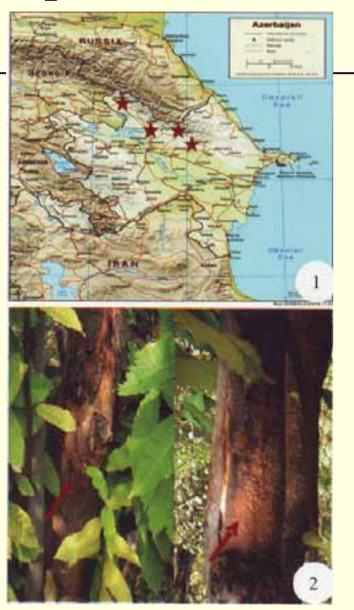


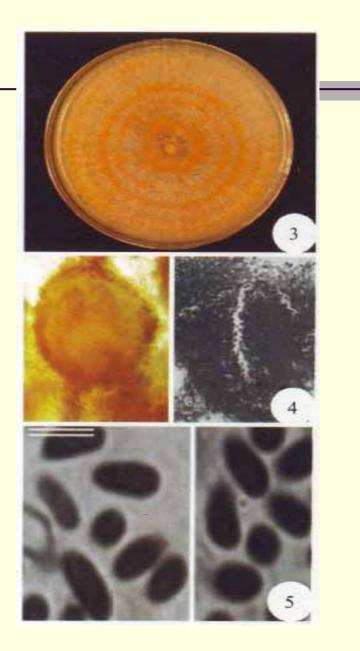






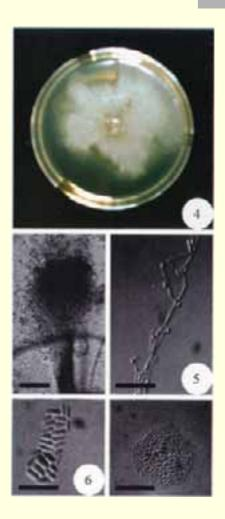




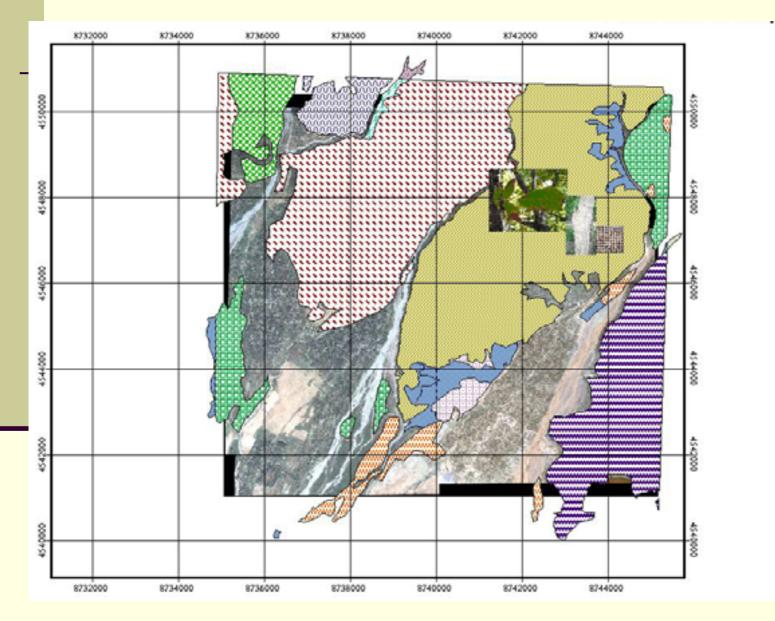








Species map for GABALA







CONCLUSION

On the basis of performed research and work experience a conclusion is made: the offered technology allow us to perform the whole class of tasks of on-line quantitative assessment of damage (changes) to the environment; but one thing becomes a necessary conditions (with availability of direct access to remote sensing materials), this is the implementation of high volume and complex activities on creation and maintenance of regional information systems (of different scope and scale dictated by a spectrum of tasks) about ground objects of research based on modern information technologies.