

**DEFENCE AND SPACE** 

1st Access to Space for All Expert Meeting
Office for Outer Space Affairs (Online 15-17 May 2023)

Simone Valeska Sasse, Key Account Manager United Nations and Affiliate Organizations



## Collaboration between UNOOSA and Airbus Defence and Space based on a Memorandum of Understanding signed in 2018

Provision of Access to Space for All by:

- ➤ All-in-One Space Mission Service on Bartolomeo
- Capacity Building in Usage of Earth Observation Satellite Data

Presenting an Overview on the Achievements of the past 5 years:

- Announcement of Opportunity in 2019 for one experiment on the International Space Station
- Trainings provided // Recommended Practices
   UN-SPIDER Knowledge Portal



## Call for Opportunity with UNOOSA: Access to Space for All

By providing the opportunity to deploy a mission developed at *educational or research* institutions from developing countries which are United Nations Member States, Airbus provides support to UNOOSA for raising awareness of the role that **space science** and technology plays in promoting sustainable development and contributes to building capacity in space science and technology.

Selection based on the *scientific and technical value* of the Mission, as determined by either:

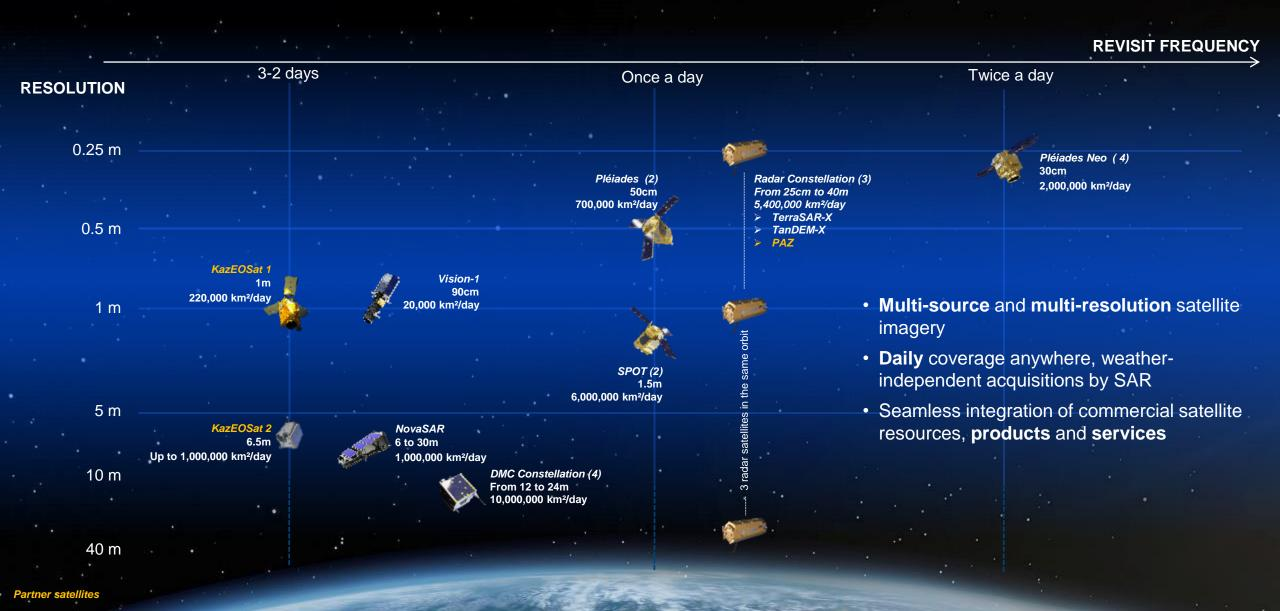
- The Mission's expected contribution to developing human knowledge and capacity to undertake activities in the field of space science and technology; or
- The Mission's expected contribution to enhancing research and development through the technological demonstration of developing and operating the Payload; and/or
- The Mission's expected contribution to the Sustainable Development Goals







## Capacity Training on Airbus Defence and Space's extensive Imagery Solutions



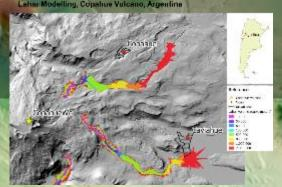
## Capacity Building with the UN-Spider Office

Online & Physical Trainings conducted during Regional Support Offices Meetings to institutional and private entities.

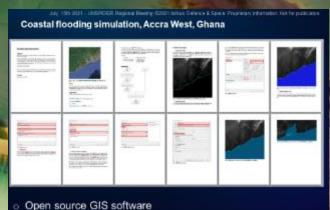
Developed practices in collab. with UNOOSA partners:

- Flood Hazard Assessment with SUPARCO (Pakistan)
- Use of Digital Elevation Data for Storm Surge Coastal Flood Modelling with NADMO (Ghana)
- > Flood maps to enable first aid to land in safe airfield (Nigeria)









https://www.un-spider.org/advisory-support/recommended-practices