

GENERAL AUTHORITY FOR LAND ADMINISTRATION, GEODESY AND CARTOGRAPHY

GEODETIC NETWORK OF MONGOLIA

Manila, PHUPPINES 2024.04.22

SENOR SPECIALIST responsible for LEVELING AND GRAVITY NETWORKS

UNDARMAA Dashbalbar



Country: MONGOLIA Population: 3.4 million Territory: 1.56 million square kilometers. Location: Mongolia is located in Northern Asia, bordered by Russia in the north and China in the south, east, and west.

Tr-



STRUCTURE OF OUR ORGANIZATION

GOVERNMENT OF MONGOLIA

CABINET SECRETARIAT OF GOVERNMENT

GENERAL AUTHORITY FOR LAND ADMINISTRATION, GEODESY AND CARTOGRAPHY

DIRECTOR-GENERAL





GEODETIC NETWORK OF MONGOLIA:

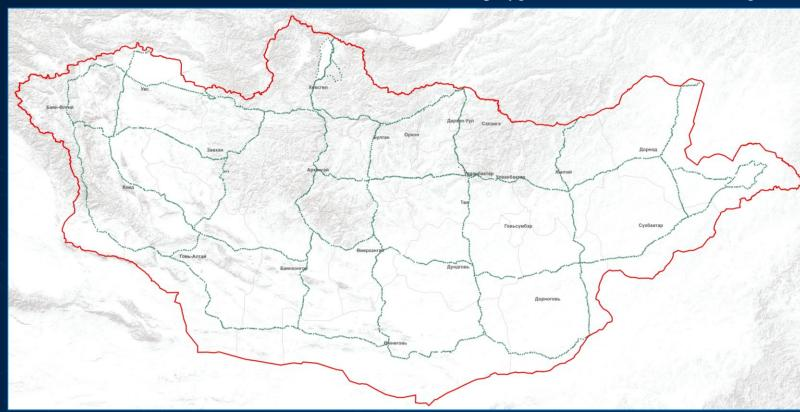
- LEVELING NETWORK •
 - **GRAVITY NETWORK** •
 - TRIANGULATION NETWORK •
 - **GNSS NETWORK**
 - GNSS CORS •
 - DATUM POINT •
 - COORDINATE SYSTEM •



RE-MEASUREMENT OF 2ND CLASS LEVELING NETWORK

2nd class Leveling network established in 1936-1954:

- 2500 bench marks31 lines
- 14 polygons
- 9302 km length.



- Mongolian Government activity plan in 2020-2024: Re-measurement of 2nd class leveling network
- 14000 km: 43 lines, about 2500 benchmarks.

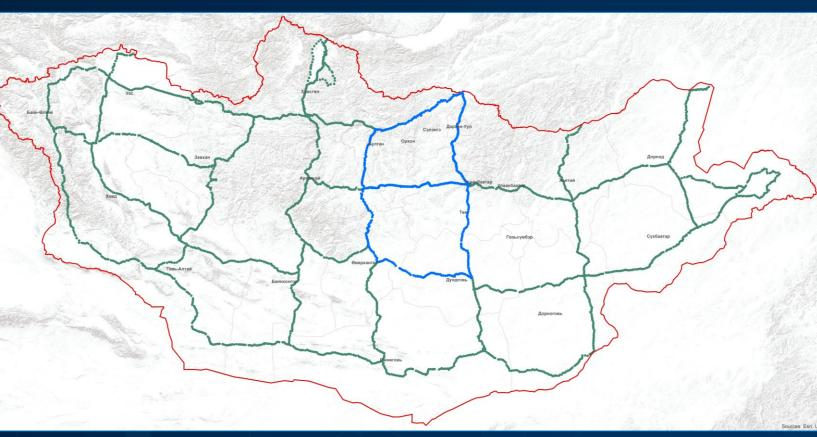




ESTABLISHMENT OF 1ST CLASS LEVELING NETWORK

1st class Leveling network establishment in 2014-2021:

- 520 benchmarks
 7 lines
- 2 polygons, 4300 km



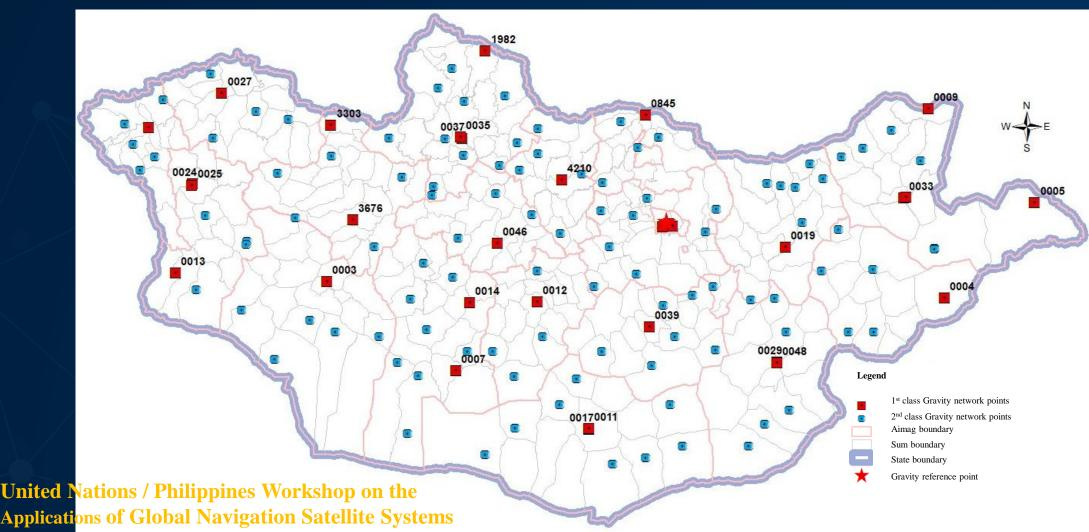
- Levelling measurement
- GNSS measurement
- Gravity measurement
- Adjustment

2022-2023:2 polygons adjustment



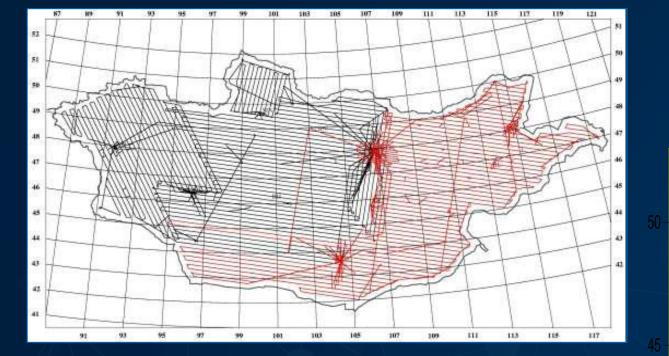


1st class Gravity network established in 1983-1985: **31 points** 2nd class Gravity network established in 1985-1989: **103 points**



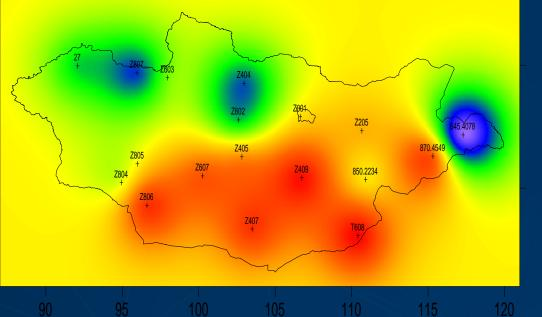






Airborne gravity measurement in 2004-2005.



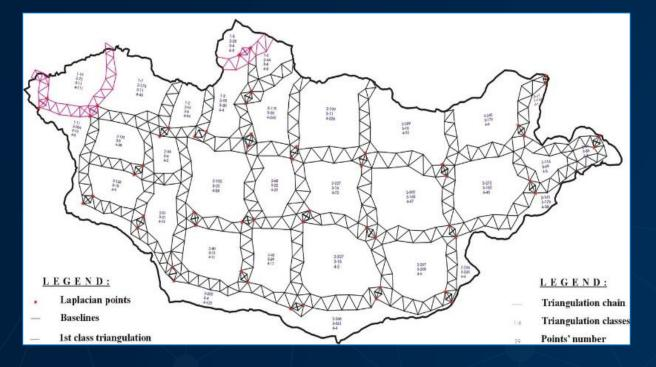




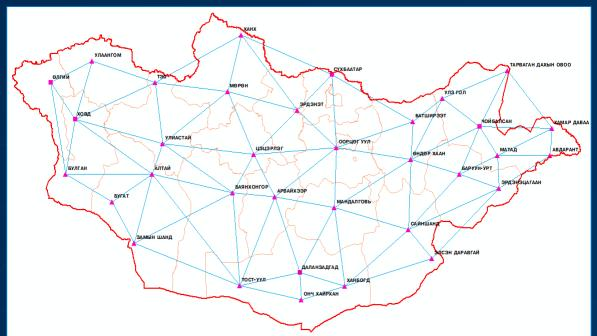


TRIANGULATION NETWORK AND GNSS NETWORK

Triangulation network established in 1940-s:



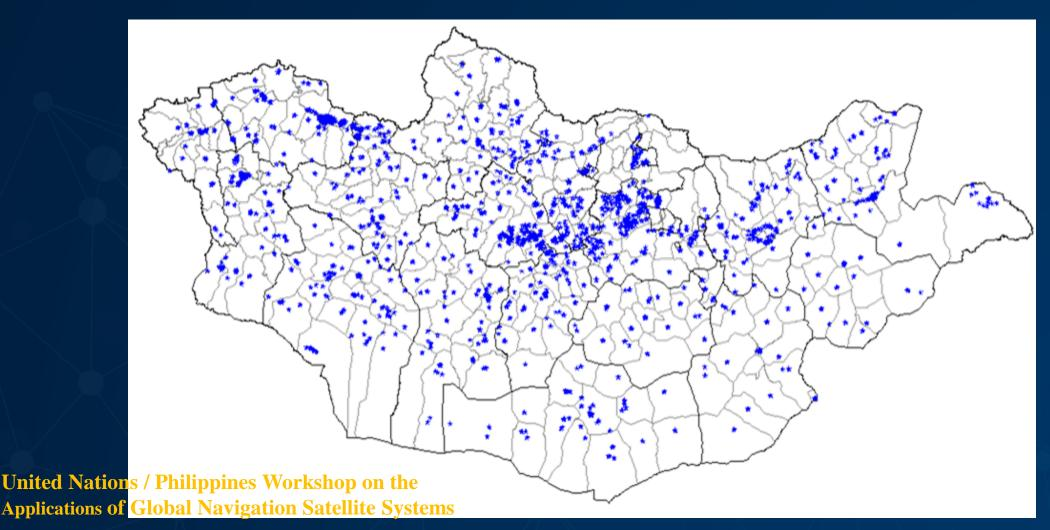
GPS primary network established in 1997-1998 /MONREF97/: **34 points** Adjusted by BERNESE software







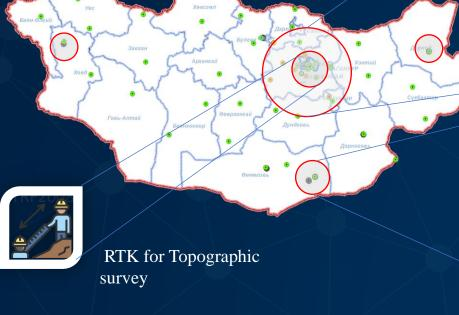
- GPS primary network densification:
 - 3760 points in 2013: adjusted in ITRF2008
 - For 1:1000 scale topographic and cadastral mapping in Ulaanbaatar city, 21 aimag and 330 soum centers.





GNSS CORS NETWORK





PUBLIC CORS - 43

PRIVATE CORS - 10

PUBLIC AND PRIVATE GNSS-CORS

RESEARCH (Academy of Science) CORS-12



Mining survey



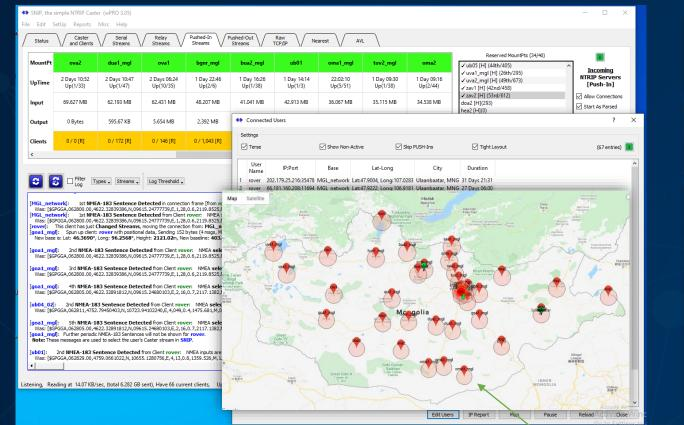


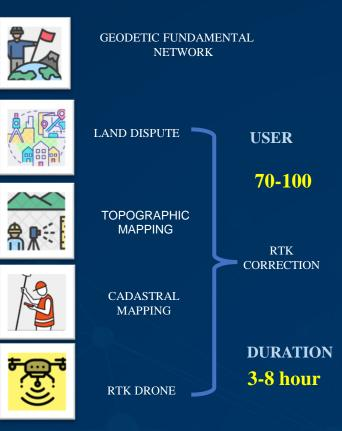






DAILY USAGE OF THE CORS-GNSS in MONGOLIA







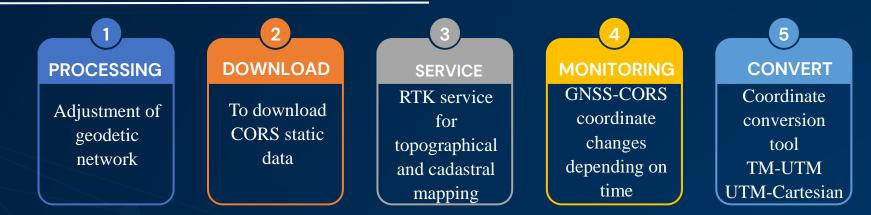
United Nations / Philippines Workshop on the Applications of Global Navigation Satellite Systems

Radius-35km





ONLINE POSITIONING PROCESSING SERVICES



https://monpos.gazar.gov.mn



CORS: TUV2

CORS		0.6	
bho1	~		
Он		0.45	แนนของและเข้าสูญสมุขและจากและจากและเหลือมากกระหางการการการการการการการการการการการการการก
2020	~	0.3	
		0.15	
		0	ในแนะในการและสูงหรือเหรือแนะให _{้อ} นและแหน่งและและสารที่สุดและเหรือเหรือและและและและและสารที่สุดเหรือรับสารที่สุด แนนแปกการและสูงหรือและในการที่แนะสารและและและเหรือรับสารที่และในและและและและและให้การก็อุแทนไปร้อยเรืองและก็และใ
		-0.15	



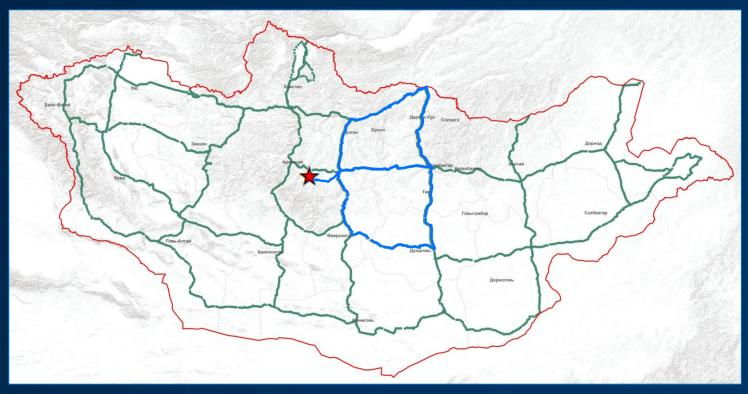


DATUM POINT





- Datum points of Mongolia was established in Tsetserleg city of Arkhangai aimag in 2019.
- Datum point was connected to 1st class leveling network in 2022-2023.







GEODETIC POINT





COORDINATE SYSTEM

INVALID:

Mongolian Government Decree Number 25 from 2009 says to use WGS84 coordinate system, the Baltic sea level height system and UTM projection for surveying and mapping.



GOVERNMENT RESOLUTION (No 267) in 2022

To approve updating Geodetic coordinate system, height system and projection

- ITRF2020 coordinate system
- Baltic Sea level height system
- UTM map projection



2023-2025 оны тесвийн хүрээний мэдэгдэл, тесвийн тесеелеп болон жил бүрийн улсын тесвийн теселд тусгаж байхыг Барилга, хот байгуулалтын сайд Б.Менхбаатар, Сангийн сайд Б.Жаяхлан нарт тус тус даалгасугай.

4. Энэ тогтоол гарсантай холбогдуулан "Геодезийн солбицол, өндөр тусгагийн нэгдсэн тогтолцоог батлах тухай" Засгийн газрын 2009 оны 1 дугаар сарын 28-ны өдрийн 25 дугаар тогтоолыг хүчингүй болсонд тооцсугай.

Монгол Улсын Еренхий сайд Л.ОЮУН-ЭРДЭНЭ

Барилга, хот байгуулалтын сайд Б.МӨНХБААТАР











THANK YOU FOR YOUR ATTENTION