



Report on a Multi-GNSS Demonstration project in the Asia/Oceania region

 Asia Oceania is the "Showcase of New GNSS Era" -

Japan Aerospace Exploration Agency

ICG 5@Turin, Italy October 19, 2010

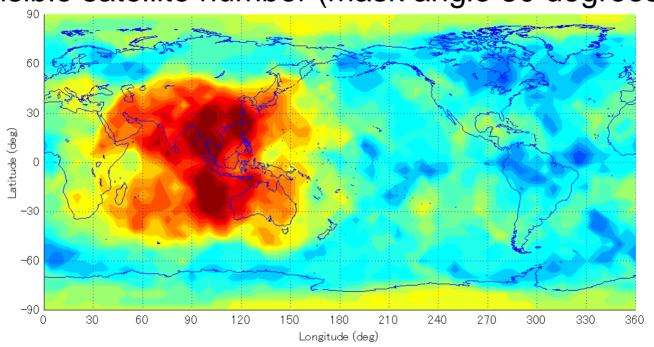
Contents

- Back Ground
- Multi-GNSS demonstration campaign
- Progress after the previous ICG at St. Petersburg
- Next Steps



Background Showcase of New GNSS Era

Visible satellite number (mask angle 30 degrees)



2020:

GPS(27)+Glonass(24)+Galileo(30)+COMPASS(35)+IRNSS(7)+QZSS(3)+SBAS(7)





Background Showcase of New GNSS Era

In Asia Oceania region, we can utilize

Four major global systems

- GPS (24 SVs in nominal constellation, currently 32 SVs)
- GLONASS (24 SVs)
- Galileo (27 + spare 3 = 30 SVs)
- Future COMPASS (35 SVs)

Plus two regional satellite PNT systems and SBAS

- QZSS (3 SVs)
- IRNSS (7 SVs)
- MSAS, GAGAN (2 SVs, respectively)
- New modernized GNSS signals, multi-frequency and multi-GNSS signals can be utilized earlier rather than other region in the world



Background Showcase of New GNSS Era

- User benefits from Multi GNSS
 - Increase in usable SVs, signals and frequencies



- Increase in availability and coverage
- More robust and reliable services
- Higher accuracy in bad conditions
- Less expensive high-end services



Emerging new and expanding existing applications are to be expected.



Multi-GNSS Demonstration Campaign

Objectives

- Encourage and promote the introduction and utilization of satellite PNT services in the Asia and Oceania region through assistance with the integration of GNSS services into their infrastructures;
- Promote new multi-GNSS utilization and applications in the region and feedback needs and requirements related to interoperability from user communities to GNSS providers
- Encourage GNSS provider and users in Asia Oceania region to develop new applications and carry out experiment or demonstration jointly.



Multi-GNSS Demonstration Campaign

Asia Oceania Multi-GNSS Demonstration Campaign

- is a series of activities for five years from 2010
- comprises the following parts

1. Multi-GNSS Monitoring Network

- CORS (Continuously Operating Reference System), Data center, Analysis Center
- Sharing resources and observed data among participated organization

2. Applications Development & Demonstration

- Development of multi GNSS applications
- Carrying out Experiments and Demonstrations

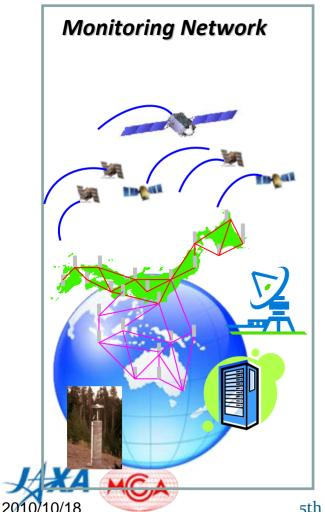
3. Regional Work Shop

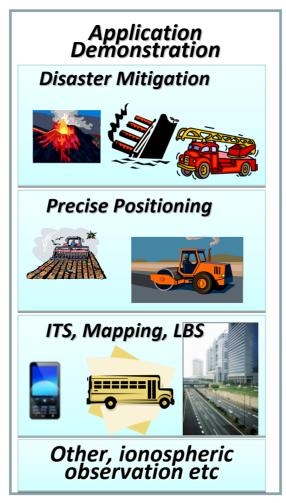
- Annual base Workshop in Asia Oceania region
- Announcement of joint experiment plans and reporting results of the experiments



Multi-GNSS Demonstration Campaign

Planned Applications





Regional Workshop

1st Asia Oceania Regional Workshop on GNSS, 25,26 JAN, 2010, Bangkok



195 Participants, 18 Countries, 95 Organizations

Next is 21,22 Nov. 2010 @ Melbourne, Australia



Progress after the previous ICG(1/3)

- The concept of "Multi-GNSS demo. Campaign" was presented at ICG-4 and obtained endorsements from Two WGs (WG-A and D)
- The first regional Workshop was held at Bangkok, Thailand on January 25-26, 2010 successfully.
 - 195 participants from 18 countries
 - 4 discussion groups were established for future joint experiments
 - 1. Multi-GNSS observation network
 - 2. Disaster Mitigation and Management
 - 3. Precise Positioning
 - 4. ITS&LBS



Progress after the previous ICG(2/3)

- JAXA is developing 30 multi-GNSS receivers for the establishment of multi-GNSS observation network.
 - Commercial-base 3G receiver is being modified to track and process QZSS signals.
 - Those receivers will be used for domestic technical demonstration in Japan in 2011, will provide IGS stations and/or relevant institutes in Asia and Oceania region.
- Participation in APEC GIT meeting at Seattle on June 21-24, 2010.
 - The proposal was adopted as one of new project on the GIT work plan.



User Receivers / JAXA's approach Receiver Distribution

JAXA is developing and will distribute (rents out) receivers.

The receivers and antennas are based on the followings.

JAVAD Delta-G3T

216 channels



JAVAD GrANT-G3T

0.5kg





User Receivers / JAXA's approach Receiver Specification

GNSS	Signal	Reception
GPS	L1-C/A, L2C, L5	0
	L1P, L2P(Y)	0
	L1C	0
GLONASS	L1-C/A, L1P, L2- C/A, L2P	0
GALILEO	E1, E5a	0
QZSS	L1-C/A, L1-SAIF, L2C, L5	0
	L1C	0

- Interface
 - TNC (~Antenna)
 - BNC (~Reference Frequency input)
 - Ethernet, USB, RS232C(~PC)
- Output data format
 - •NMEA0183 v2.3, v3.0~
 - RINEXv2.11, v3.0
 - RTCMv2.3, v3.0~
 - BINEX

Update of above data formats which includes QZSS is being investigated with IGS and related organization.



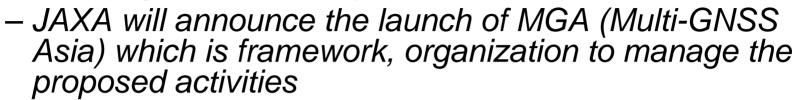
Progress after the previous ICG(3/3)

- Participation in IGS Workshop at Newcastle, UK on June 27- July 2, 2010
 - IGS adopted the recommendation to support the proposal.
 - Investigation on some data exchange formats, such as RINEX, BINEX, RTCM etc. was started to include QZSS into those formats as a new constellation.



2nd Asia Oceania Regional GNSS Workshop

- The 2nd Workshop is to be held in Melbourne, Australia on November 21-22, 2010.
 - To discuss future joint demonstration projects
 - Multi-GNSS Monitoring NW
 - Disaster Mitigation
 - Precise Positioning
 - Intelligent Transportation System (ITS)
 - Mapping, Location Based System



http://www.multignss.asia/





Next Steps

- More close communications with ICG
 - Frequent activity reports and discussion during each ICG and Providers forum.
 - Inviting ICG WG-A and D co-chairs to be members of the steering committee in MGA.
- To be more attractive and aggressive activities
 - Call for contributions from other providers and industry
 - Multi-GNSS receiver for
 - Monitoring Network
 - Applications demonstration
 - Proposal for joint applications demonstration

