

SUPERIOR

STITUTO

DELL

MARI



INGV

nav

Space Weather Effects on GNSS: Ionospheric Monitoring in South East Asia in the ERICA Study

EQUATORIAL IONOSPHERE CHARACTERIZATION IN ASIA

Gabriella Povero, Marco Pini, Lucilla Alfonsi, Luca Spogli, Domenico Di Mauro, Fabio Dovis, Rodrigo Romero, La The Vinh, Prayitno Abadi, Le Huy Minh



European Space Solutions Den Haag, 1st June 2016



Motivations of the work



- Southeastern Asia is a very interesting area from the ionosphere monitoring point of view.
- The ionosphere-magnetosphere coupling presents features which differ from other geographical sectors.
- The lack of extended networks of monitoring stations makes peculiarities in Southeastern Asian ionosphere not exhaustively known and understood.

Objectives

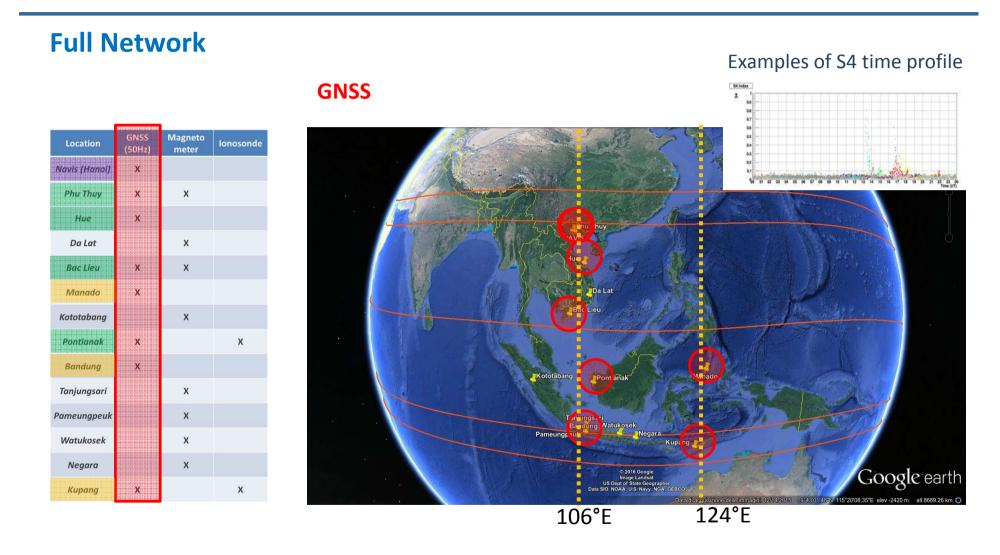
- To characterize the ionospheric variability of the Equatorial Ionospheric Anomaly (EIA) in SEA, in particular the variation of the plasma electron density in the EIA southern and northern crests and over the dip equator identified by the Equatorial Ionospheric Trough (EIT)
- To conduct an **ad hoc measurement campaign** with ground-based instruments at the footprints of EIA and EIT in Vietnam and Indonesia
- To provide training to the South East Asian researchers involved in the project



Full Network

Location	GNSS (50Hz)	Magneto meter	lonosonde
Navis (Hanoi)	х		
Phu Thuy	х	х	
Hue	х		
Da Lat		х	
Bac Lieu	х	х	
Manado	x		
Kototabang		х	
Pontianak	х		х
Bandung	x		
Tanjungsari		х	
Pameungpeuk		х	
Watukosek		х	
Negara		х	
Kupang	х		х





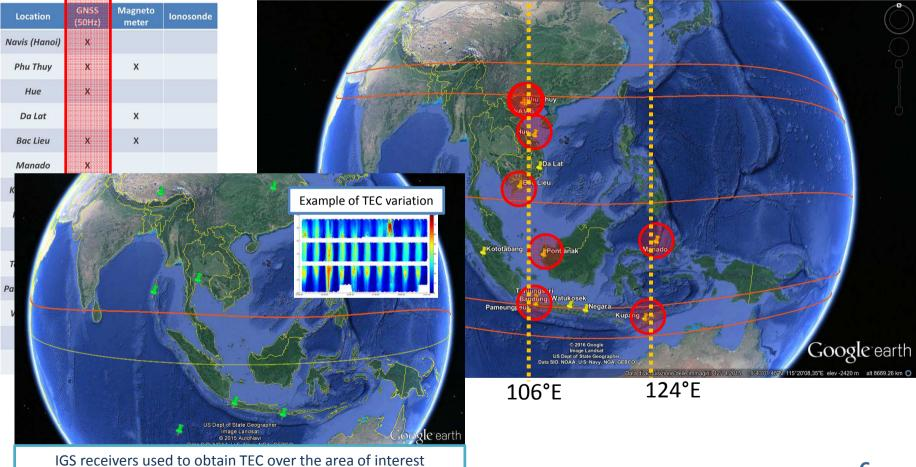
Novatel Station6



Software receiver

Full Network

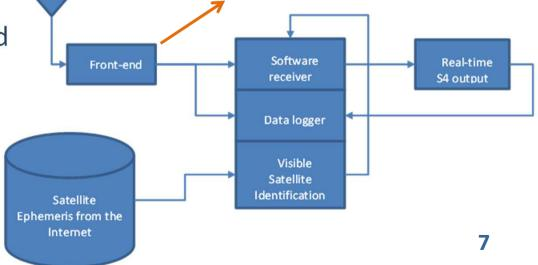
GNSS



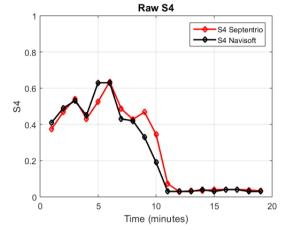
GNSS raw data was envisioned to complement the measurements obtained from co-located professional receivers in Vietnam and Indonesia.

- ✓ Front-end built with flexible configuration of frequency bands.
- Data processing by means of software receiver.
- Large amount of data (1minute=1GB). Data recorded only upon detection of scintillation indexes above a threshold.

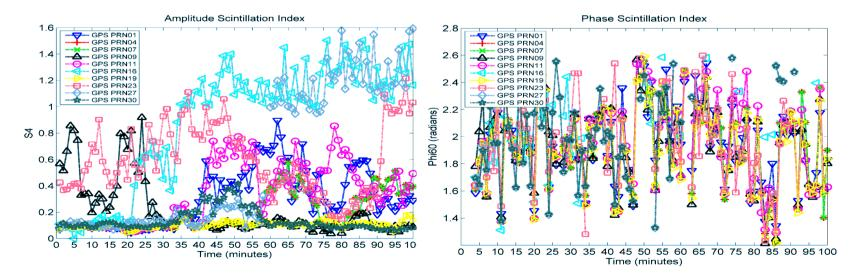




 ✓ Scintillation estimations were initially validated against those of professional receivers.

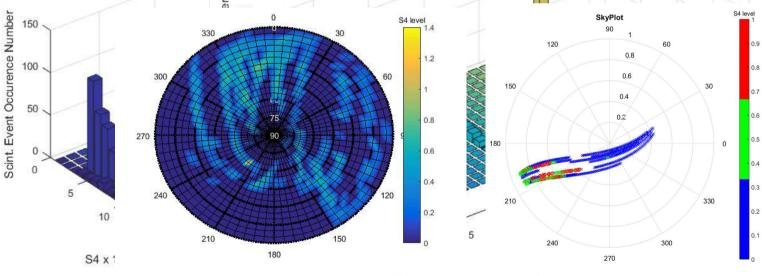


 Performance of the complete setup was fully validated under scintillation activity over Hanoi.

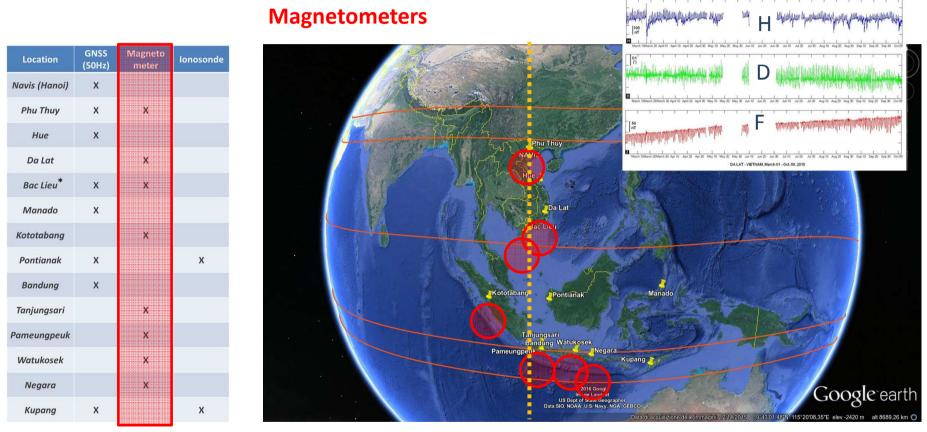


The developed graphical interface allows a quick snapshot of the scintillation activity of selected satellites during spans of hours, days, or even months.

It also allows to map the scintillation activity onto the local sky, be it in amplitude or phase. This permits to easily identify the portions of the sky above the receiver where scintillation events occurs.



Scintillation activity location Statistical Analysis: S4 Statistical Analysis: S4 x Day

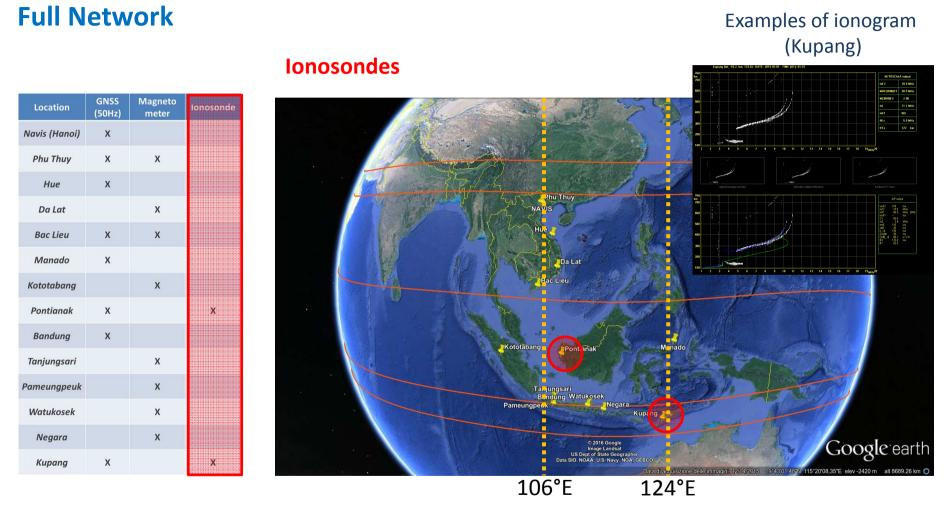


Examples of dataset (Da Lat)

106°E

- Vector magnetometers for the recording of the field variations in the three-dimensions.
- Scalar magnetometers for the recording of F, the amplitude of the field.

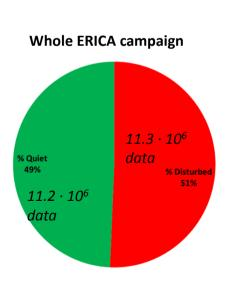
Full Network

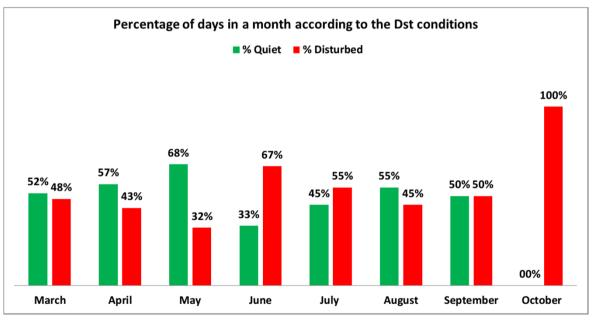


- Two Indonesian stations equipped with Canadian Advanced Digital Ionosondes (CADI)
- Sounding repetition rate of 15 minutes
- Sweeping frequency range from 1 to 20MHz

Climatological assessment of the ionosphere

- **CLIMATOLOGY**: assessment of the general recurrent features of the ionospheric irregularities dynamics and temporal evolution on long data series
- GNSS grouped into quiet and disturbed conditions according to Dst index and local K index.
- A good balance in the number of days with quiet and disturbed conditions for reliable climatology was achieved.





Analysis of collected data

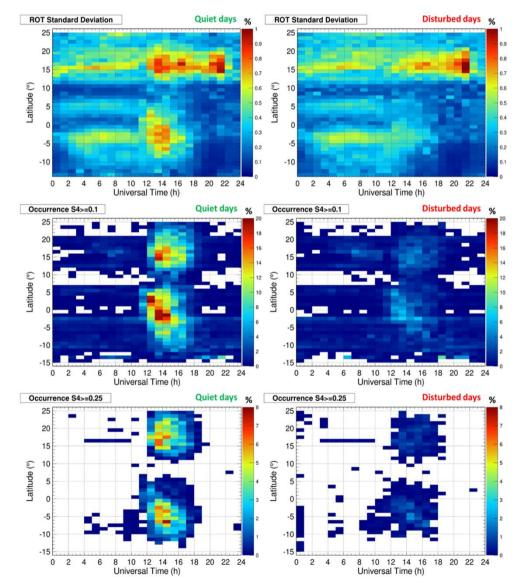
Climatological assessment of the ionosphere

Ground Based Scintillation Climatology

- GBSC maps describe the variation of occurrence in geographic latitude and UT.
- Calculated over 1-minute interval, from all the satellites in view above 30° of elevation
- Thresholds are chosen in order to distinguish between different scintillation scenarios

Highlights

- Inhibition of the scintillation occurrence during post sunset hours
- Penetration of electric fields from auroral latitudes during storm periods may inhibit the formation of the two crests of the EIA
- Not all TEC spatio-temporal scales are effective in producing scintillation-leading irregularities in the ionosphere



Analysis of collected data

Quiet days

Climatological assessment of the ionosphere

Ground Based Scintillation Climatology

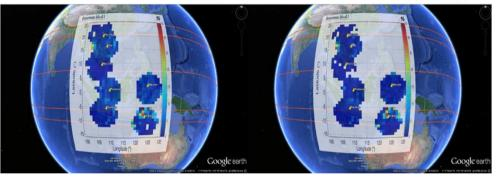
• GBSC maps describe the variation of occurrence in geographic coordinates

True transformed to the second second

Quiet days

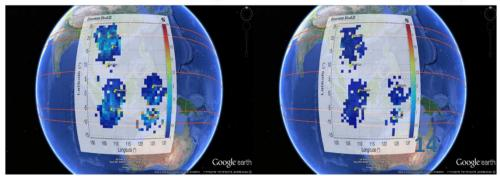
Disturbed days

Disturbed days



Quiet days

Disturbed days



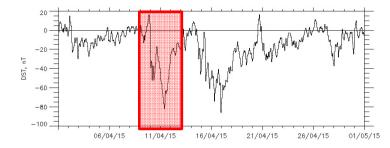
Highlights

- Inhibition of the scintillation occurrence during post sunset hours
- Dip equator and the ± 15°-20° magnetic parallels (orange curves) provide a clear portrait of the EIA crests and trough

Analysis of collected data

The case of April 09-13 2015

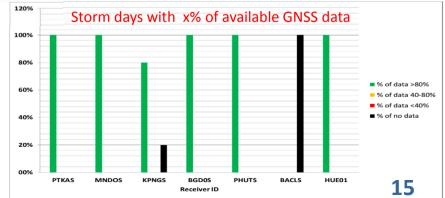




 D_{st} variations show the occurrence of two moderate storms occurred on the 10^{th} and 11^{th} of April 2015.

flag	meaning	color		
0	no data			
1	data < 40%			
2	data 40-80 %			
3	data>80%			

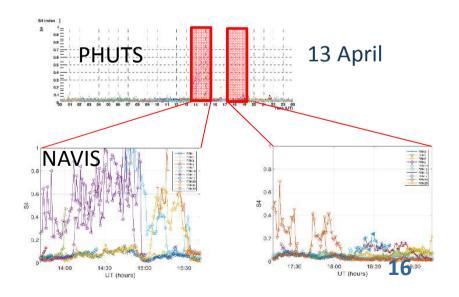
YY	MM	DD	PTKAS	MNDOS	KPNGS	BGD0S	PHUTS	BACLS	HUE01
2015	04	09	3	3	3	3	3		3
2015	04	10	3	3	3	3	3		3
2015	04	11	3	3		3	3		3
2015	04	12	3	3	3	3	3		3
2015	04	13	3	3	3	3	3		3



The case of April 09-13 2015

- ✓ Raw datasets were recorded about 30 km far from PHUTS station (Phu Thuy) at Hanoi
- ✓ Both receivers have recorded amplitude scintillations on several satellites in view between April 09 and 13.
- ✓ In the inhibition phase of the storm, the lack of scintillation activity resulted in a gap of software-radio receiver data.





- Crucial importance of accessing regional data to properly characterise the ionospheric environment for both climatological and weather assessment (SEA regions are unevenly covered by ionospheric and geomagnetic measurements)
- The twofold approach (ionospheric climatology plus deeper investigation of specific events) has proved to be effective in better understanding the local features of the ionosphere, although there are still open issues about ionosphere behaviour over SEA.
- Significant analysed phenomena:
 - inhibition of the formation of the two crests of the EIA
 - corresponding inhibition of the scintillation on L-band signals
 - asymmetry of the scintillation patterns between the northern and southern crests of the EIA

ERICA

EquatoRial Ionosphere Characterization in Asia



www.ismb.it 🖬 🚥 🕒 🔽 🔐 🛅 💒 Gabriella Povero povero@ismb.it @G_Povero

