


BeiDou System SAR Application and Future Conception

Dr. Jiaxing LIU, Hui YANG,
China Academy of Space Technology, China
Gang LI,
China Satellite Navigation Project Center, China

Sochi, Russia November, 2016





Outline

- 1. BDS's Interest in SAR
- 2. BDS Short Message Service
- 3. Inherent Utility on SAR
- 4. Present Application
- 5. BDS SAR Future Conception
- **6.** Calling for Proposals

BDS's Interest in SAR

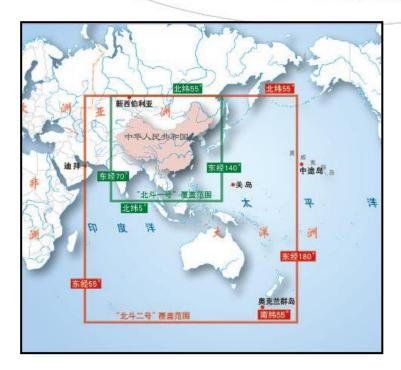


BDS is willing to respond actively to the appeal for international SAR (Search And Rescue) cooperation.

- ◆SAR for persons as one of the most significant humanitarian actions
- ♦ Has been endeavoring to develop its application on SAR
- ♦ Continuing to strengthen its internal ability on SAR



BDS Short Message Service



Coverage of the short message service enclosed in the green lines

BDS is now a fully operated regional satellite system with functions of location report and short message communication.

Its performances:

- ◆Coverage of 70° E ~ 140° E, 5° N~ 55° N (China and her adjacent area)
- ◆Duplex communication all-day and all-weather
- ▶ 120 Chinese characters in a single message
- ♦Utmost 540,000 times access per hour



Inherent Utility on SAR



Due to the short message function, BDS has a potential SAR utility:

- ♦BDS lets its users know "where I am" and "where you are".
- ◆BDS lets others know "where I am", "what my trouble is" and "what I need".
- ♦ More and more pertinent applications and systems are being developed and promoted, especially in the desert, mountainous and oceanic zones.

Present Application: Geological Disaster

In the Wenchuan Great Earthquake occurred in 2008,

- •Rescue party used BeiDou command system to succor the people in danger.
- ◆Team leaders could find out the location of each team through monitors at any time, and send out instructions in form of short message if necessary.
- ♦ BeiDou user terminals helped rescue teams march conveniently.
- •Geographical information collection aided by BDS helped to provide disaster relief and rebuild after disaster.



Present Application: Geological Disaster





Present Application: Oceanic Salvage

BDS has become a cheerful helper in oceanic salvage field:

- ▶ BDS integrated information network provides relevant services, such as boat location, navigation, emergency call, emergency aid, and short message communication among the fishers, their relatives and the onshore stations.
- ♦ BDS has raised the search efficiency by more than 30%.
- ♦ The salvage system advanced its management and dispatch ability, leading to a success rate of over 98% on life saving.
- Up to the end of 2015, loss of fortune caused by distress reduced by billions of Yuan for oceanic enterprises and individuals.









Salvage scene and apparatus onboard



Present Application: Travel Security

BDS has been attracting more and more travelers, especially in the long-distance hiking and driving, and even in the adventure across the no man's land. Some services for travel security are offered by some local governments and companies.

- ♦BDS terminals have practical functions such as safety announcement through short message and calling for help using only one key.
- ♦BDS terminals are connected with the wireless network, which connects the travelers and their families.
- ♦ The short messages and the location information can be stored for back up.

BDS SAR Future Conception: Regional SAR

BDS regional SAR function will be sustained and strengthened by continuing and reinforcing the regional capabilities of location report and short message communication.

- ♦ User capacity is scheduled to be enlarged, so as to ensure users in distress could access the system more freely.
- ◆The service frequency will be raised to decrease the users' waiting time after requesting.
- ◆The length of a single message will be designed to be much longer, in order to make the contents more detailed and specific.
- ♦ More and more regional SAR systems on BDS are expected to be established and improved.



BDS SAR Future Conception: Global SAR on Short Message

BDS is experiencing its growth from a regional satellite navigation system to a global satellite navigation system. Accordingly, the short message function is considered to extend from local area to global range.

- ◆Realized by MEO satellites
- ♦ Upload frequency 1671MHz, download frequency 2492MHz
- ♦ Signal power of a user terminal being less than 10W
- ♦Information speed of 400bps supported
- ♦ Standing alone for search and rescue events all-day and all-location
- ♦ Offering an opportunity to supplement effectively the Cospas-Sarsat MEOSAR service

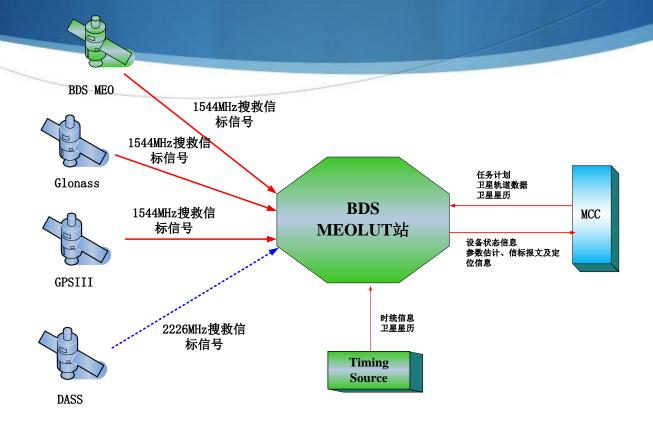


BDS SAR Future Conception: Global MEOSAR

MEOSAR function is now under initial consideration in the process of BDS globalization.

- ♦BDS SAR should be enhanced and expanded to make a contribution to the international humanitarian career.
- ◆BDS MEO satellites are scheduled to apply for joining in the Cospas-Sarsat MEOSAR Program.
- ◆Frequency coordination and satellite parameter coordination are going to be undertaken.
- ♦ It will be promising for BDS MEO satellites to load the SART.
- ◆The Beijing MEOLUT Prototype Station is expected to be upgraded and improved, and then to pass the demonstration test.

BDS SAR Future Conception: Global MEOSAR



BDS's future contribution to MEOSAR from earth to space



Calling for Proposals

Because SAR is a common career concerning the human race, we wish all parties:

- ◆To discuss and investigate prospective ability of BDS SAR
- ♦ To discuss and analyze the relation between BDS and the MEOSAR system
- ◆To offer proposals for the further development of BDS SAR



Thank you for your attention!

